Mainline Plan and Profile





BUSCONNECTS DUBLIN CORE BUS CORRIDORS INFRASTRUCTURE WORKS

RINGSEND TO CITY CENTRE CORE BUS CORRIDOR SCHEME

MAINLINE PLAN & PROFILE

DRAWING SERIES NUMBER(S)

BCIDD-ROT-GEO_IX-0016_ML_00-DR-CR-0001

BCIDD-ROT-GEO_KP-0016_ML_00-DR-CR-0001

BCIDD-ROT-GEO_HV-0016_ML_00-DR-CR-0001 to 0009

DRAWING SERIES DESCRIPTION

RINGSEND TO CITY CENTRE CORE BUS CORRIDOR SCHEME. MAIN LINE PLAN & PROFILES. COVER SHEET

RINGSEND TO CITY CENTRE CORE BUS CORRIDOR SCHEME. MAIN LINE PLAN & PROFILES. KEY PLAN

RINGSEND TO CITY CENTRE CORE BUS CORRIDOR SCHEME. MAIN LINE PLAN & PROFILES.

isclaimer

© National Transport Authority (NTA) 2022. This drawing is confidential and the copyright in it is owned by NTA. This drawing must not be either loaned, copied or otherwise reproduced in whole or in part or used for any purpose without the prior permission of NTA. This drawing is to be used for the design element identified in the titlebox. Other information shown is to be considered indicative only. The drawing is to be read in conjunction with all

other relevant design drawings. accuracy, completeness, sufficiency or otherwise of this O.S. data used for plans are printed under © Ordnance Survey drawing and the position of the apparatus. The information Ireland Government of Ireland. All rights reserved. Licence contained herein does not purport to be comprehensive or final Number 2022/OSi_NMA_180 National Transport Authority. All as the apparatus is subject to being altered and/or superceded. elevations are in metres and relate to OSi Geoid Model Recipients should not rely on this information. Any liabilities (OSGM15) Malin Head. All Co-ordinates are in Irish are hereby expressly disclaimed.

Transverse Mercator Grid (ITM) as defined by OSi active local e. GPS station. d. Information concerning the position of apparatus shown on this drawing is based on drawings supplied by the utility owners and/or the utility works contractor, whilst every care has been taken in the preparation of this drawing, positions should be taken as approximate and are intended for general guidance only and no representation is made by the NTA as to the

The information contained herein has been provided by the NTA but does not purport to be comprehensive or final. Recipients should not rely on the information. Neither the NTA nor any of its directors, officers, employees, agents, stakeholders or advisers make any representation or warranty as to, or accept any liability or responsibility in relation to, the adequacy, accuracy, reasonableness or completeness of the information provided as part of this document or any matter on which the information is based (including but not limited to loss or damage arising as a result of reliance by recipients on the information or any part of it). Any liabilities are hereby



Drn Chk'd App'd Description M01 MAR 2023 CG EOC SMG ISSUE FOR PHASE 4: PLANNING



MAR 2023

Programme Code

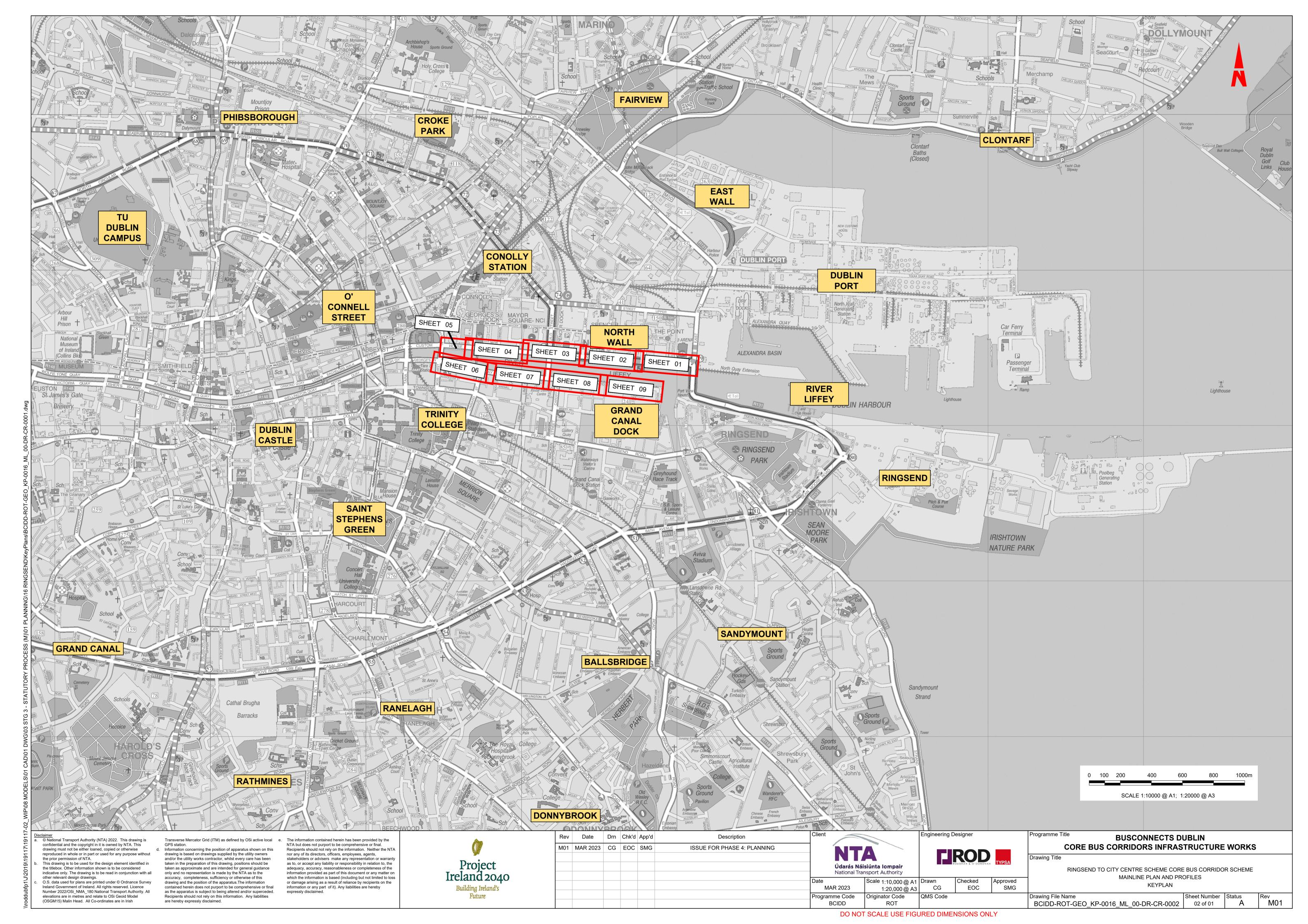
Engineering Designer L ROD

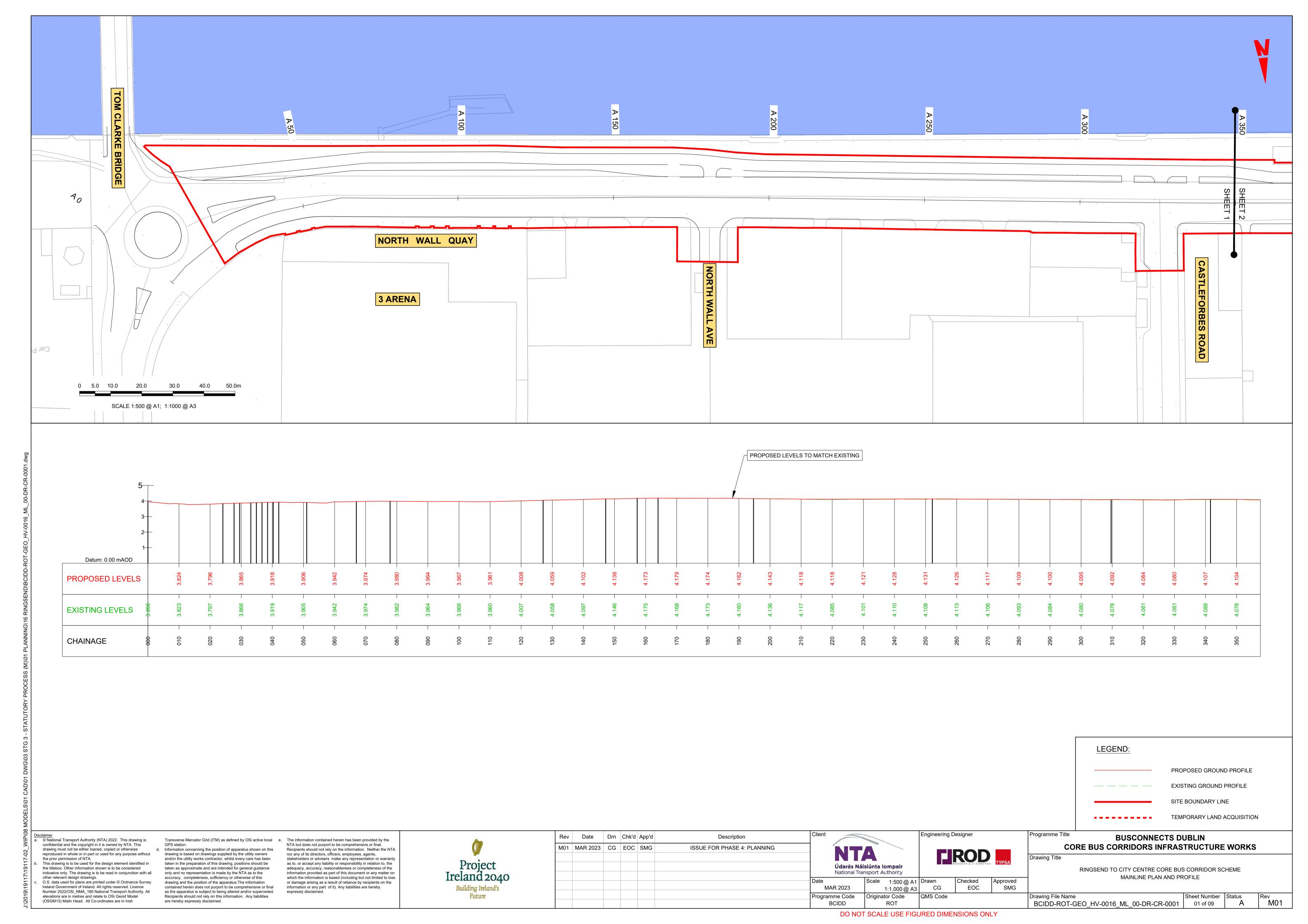
Checked Approved CG EOC NTS@A3 Originator Code QMS Code

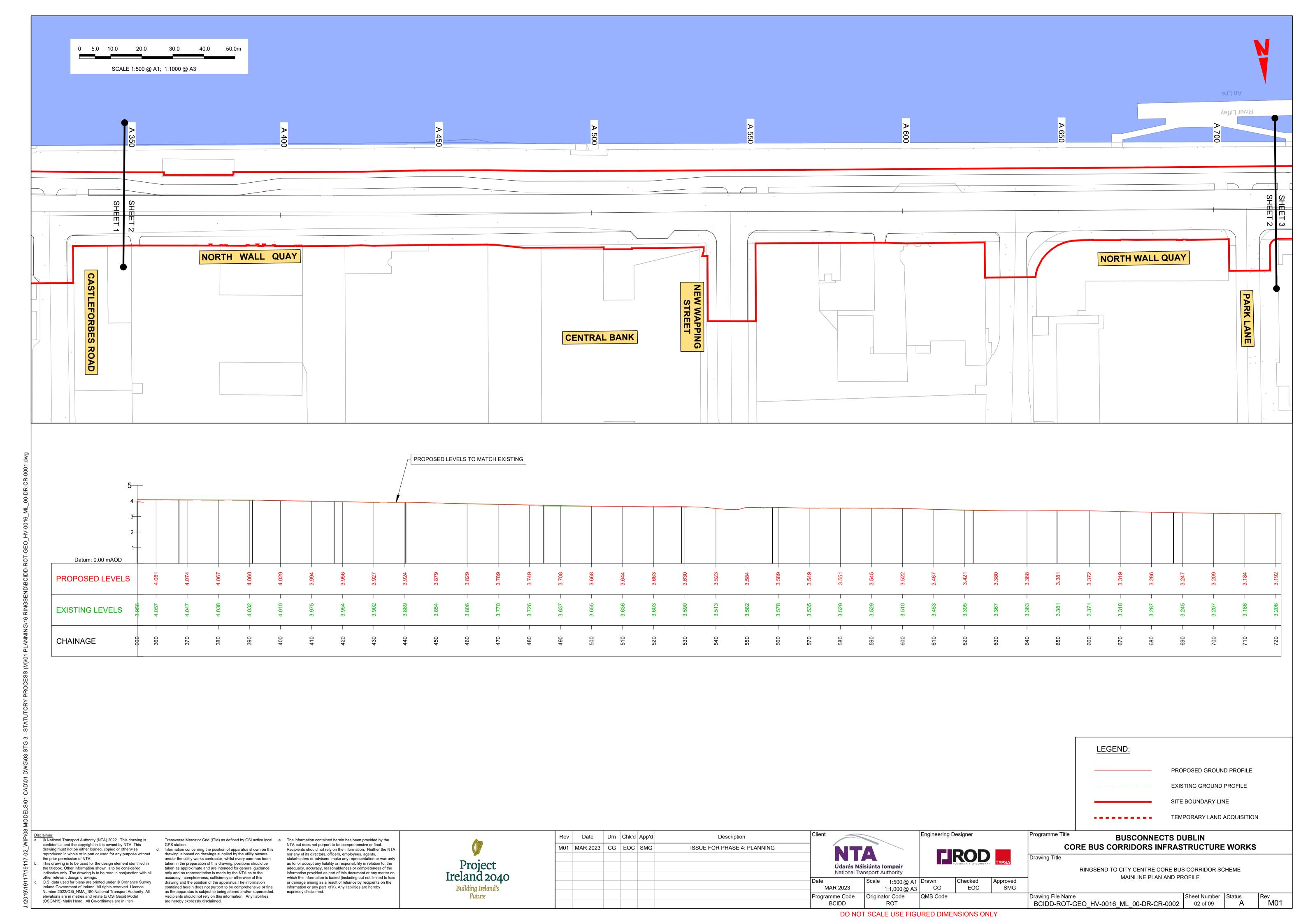
BUSCONNECTS DUBLIN CORE BUS CORRIDORS INFRASTRUCTURE WORKS RINGSEND TO CITY CENTRE CORE BUS CORRIDOR SCHEME

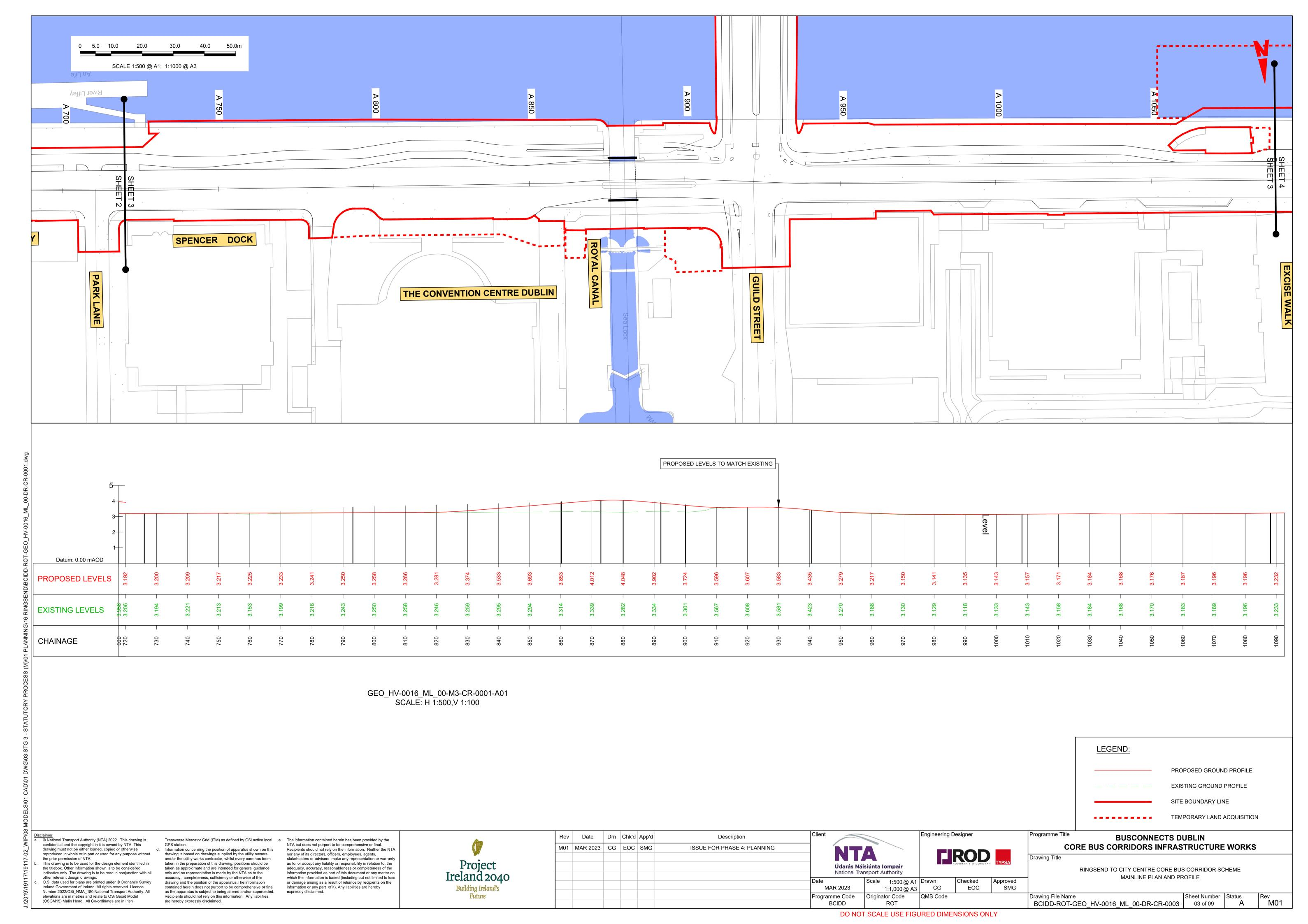
MAIN LINE PLAN & PROFILES **COVER SHEET**

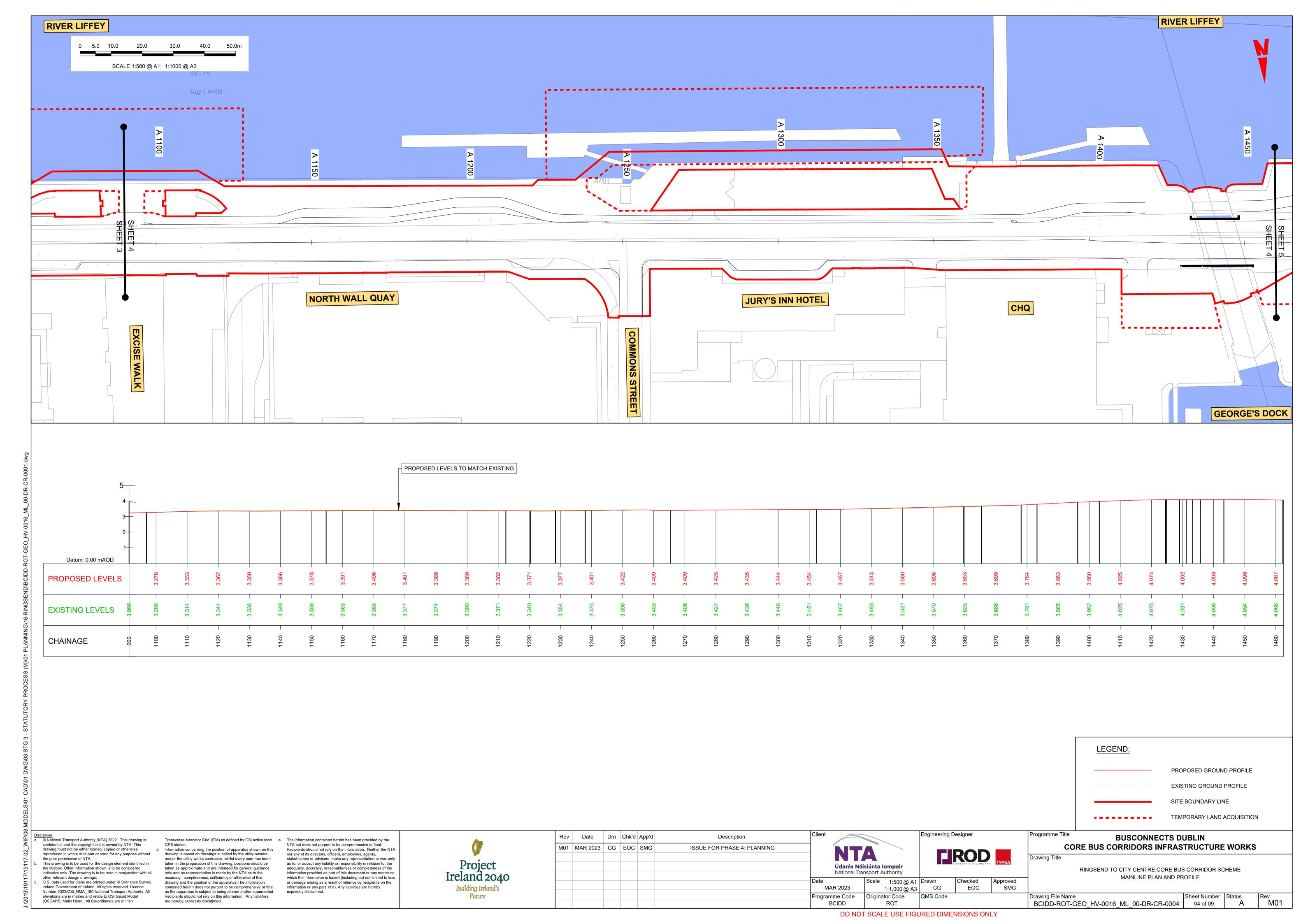
BCIDD-ROT-GEO_IX-0016_ML_00-DR-CR-0001

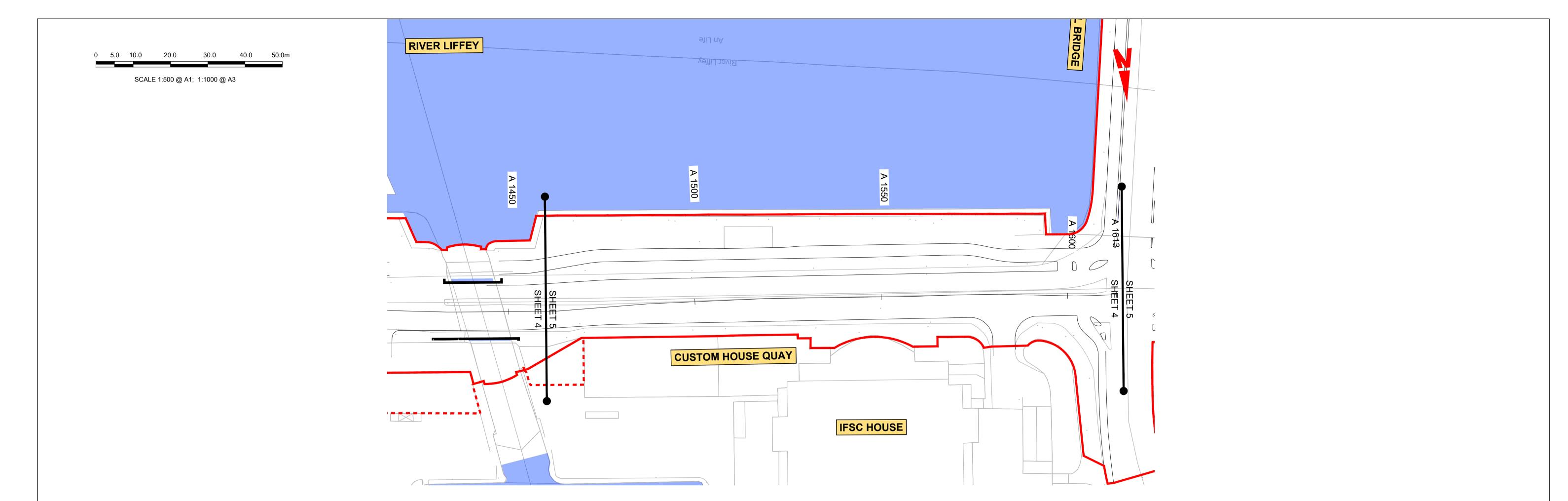


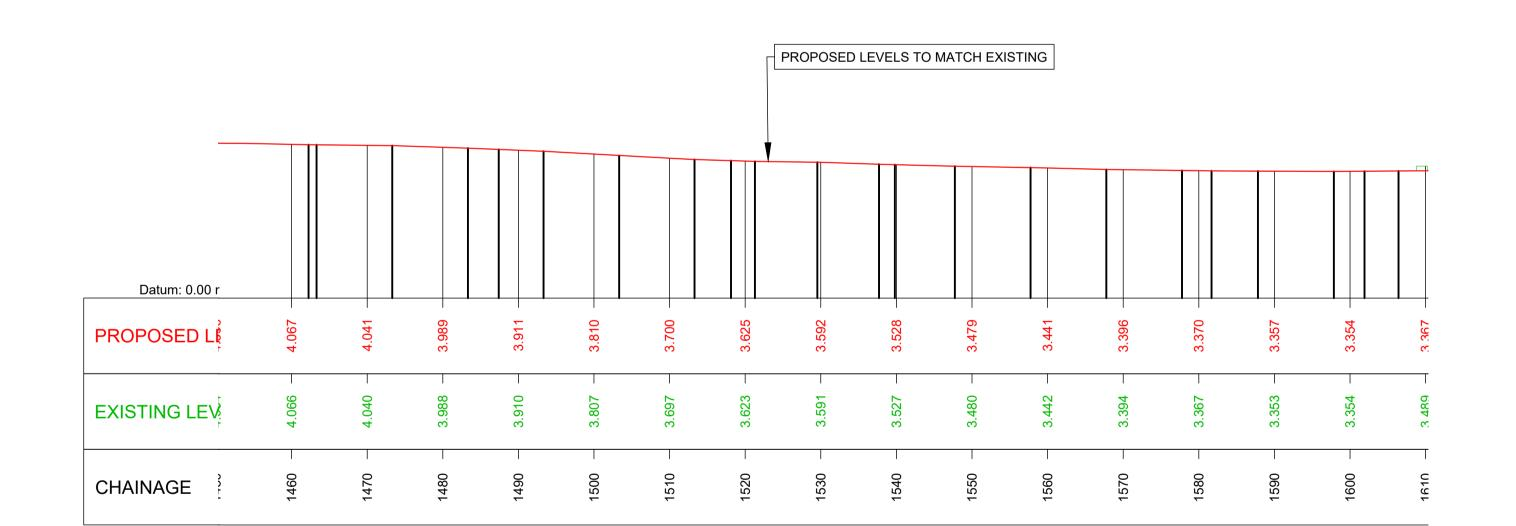












Disclaimer

a. © National Transport Authority (NTA) 2022. This drawing is confidential and the copyright in it is owned by NTA. This drawing must not be either loaned, copied or otherwise reproduced in whole or in part or used for any purpose without the prior permission of NTA.

This drawing is to be used for the design element identified in the titlebox. Other information shown is to be considered indicative only. The drawing is to be read in conjunction with all other relevant design drawings. drawing and the position of the apparatus. The information O.S. data used for plans are printed under © Ordnance Survey contained herein does not purport to be comprehensive or final Ireland Government of Ireland. All rights reserved. Licence Number 2022/OSi_NMA_180 National Transport Authority. All as the apparatus is subject to being altered and/or superceded. elevations are in metres and relate to OSi Geoid Model (OSGM15) Malin Head. All Co-ordinates are in Irish Recipients should not rely on this information. Any liabilities

Transverse Mercator Grid (ITM) as defined by OSi active local e. The information contained herein has been provided by the GPS station. d. Information concerning the position of apparatus shown on this drawing is based on drawings supplied by the utility owners and/or the utility works contractor, whilst every care has been taken in the preparation of this drawing, positions should be taken as approximate and are intended for general guidance only and no representation is made by the NTA as to the accuracy, completeness, sufficiency or otherwise of this

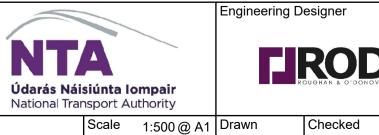
are hereby expressly disclaimed.

NTA but does not purport to be comprehensive or final. Recipients should not rely on the information. Neither the NTA nor any of its directors, officers, employees, agents, stakeholders or advisers make any representation or warranty as to, or accept any liability or responsibility in relation to, the adequacy, accuracy, reasonableness or completeness of the information provided as part of this document or any matter on which the information is based (including but not limited to loss or damage arising as a result of reliance by recipients on the information or any part of it). Any liabilities are hereby

expressly disclaimed.

Project
Ireland 2040
Building Ireland's
Future

Client	Description	d App'd	Chk'd	Drn	Date	Rev
	ISSUE FOR PHASE 4: PLANNING	SMG	EOC	CG	MAR 2023	M01
Údarás N National Tr						
Date MAR 2023						
Programme Code BCIDD						



CG

QMS Code

EOC

TEMPORARY LAND ACQUISITION ------Programme Title **BUSCONNECTS DUBLIN** CORE BUS CORRIDORS INFRASTRUCTURE WORKS Drawing Title RINGSEND TO CITY CENTRE CORE BUS CORRIDOR SCHEME MAINLINE PLAN AND PROFILE Approved SMG Drawing File Name Sheet Number | Status

PROPOSED GROUND PROFILE

EXISTING GROUND PROFILE

SITE BOUNDARY LINE

05 of 09

LEGEND:

BCIDD-ROT-GEO_HV-0016_ML_00-DR-CR-0005

1:1,000 @ A3

Originator Code

