

### **Contents**

1		Introduction	. 1
	1.1	Introduction	. 1
2		Methodology	. 2
		Junction Design Evolution	
	2.2	-	
	2.3	People Movement at Signals Calculator	. 6
3		Junctions Assessed	
4		Junction Design and Modelling Results	. 9

### 1 Introduction

### 1.1 Introduction

This report has been prepared to document the evolution of the design of key junctions along the Ringsend to City Centre Core Bus Corridor (CBC) Scheme (hereafter referred the Proposed Scheme) and is illustrated in Figure 1. In addition, the report presents the junction assessment results for the final scheme design which demonstrates the expected operation of the junction. Finally, a theoretical assessment has been carried out to demonstrate the theoretical capacity of the junctions for all modes. The methodology adopted is elaborated upon in the following sections.

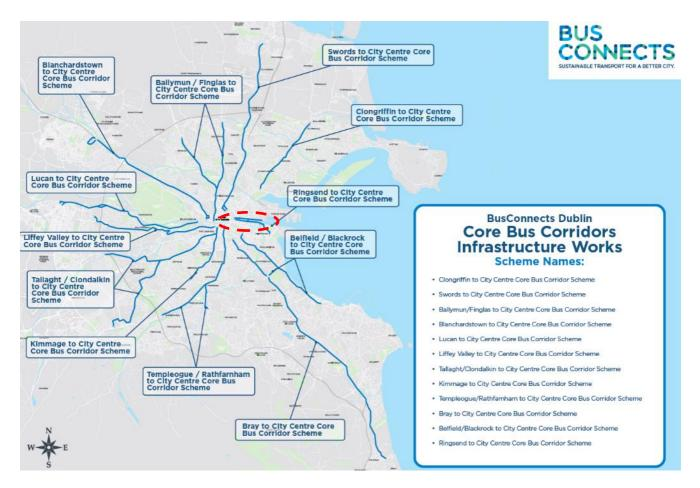


Figure 1-1: Proposed Scheme Route Overview

### 2 Methodology

### 2.1 Junction Design Evolution

The Proposed Scheme has been designed over the course of a number of years, and during this period the design principles have evolved to improve the movements of people through the junctions for all modes. The final design principles which guided the junction design are documented in the BusConnects Preliminary Design Guidance Booklet [BCODG] document. The design guidance document sets out four typical junctions arrangements that could be adopted to achieve bus priority - referred to in order of preference as Junction Types 1-4. Only Junction Type 1 is proposed on the Ringsend CBC scheme and the other options are therefore not discussed herein.

### 2.1.1.1 Junction Type 1

Junction Type 1 comprises dedicated bus lanes up to the junction stop line and general traffic travelling both straight ahead and turning left is restricted to one lane.

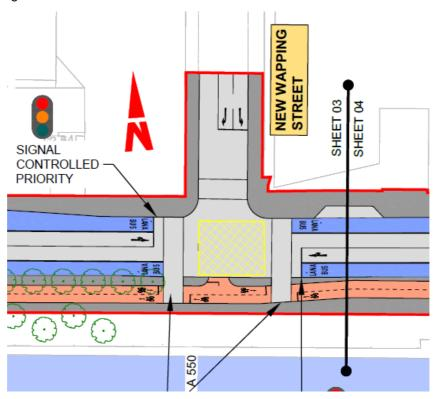


Figure 2-1: Junction Type

In addition to the evolution of the design principles, the design has been positively influenced through engagement with the public at various points in the process. The evolution of the design is documented in this report with a clear rationale provided for the changes at key points in the project as follows:

- Emerging Preferred Routes (EPR);
- Second Public Consultation (PC2);
- Third Public Consultation (PC3); and
- Final Proposed Scheme.

### 2.2 Transport Modelling

Transport modelling has been a key input to the scheme design throughout the project. Given the complexity of the scheme proposals and changes to existing traffic regimes, the design went through an iterative process which was incorporated in the multi-tiered transport modelling approach consisting of strategic, local, and microsimulation modelling. The overall modelling methodology and information flow is summarised in *Figure 2-2*.

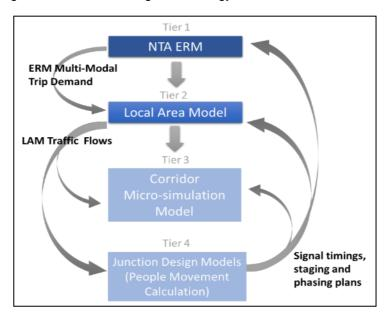


Figure 2-2: Proposed Scheme Traffic Modelling Hierarchy

As shown in *Figure 2-2*, there are four tiers in the transport modelling hierarchy that were used for the purposes of assessing the Proposed Scheme:

- East Regional Model (ERM): the primary tool that provides the strategic multi-modal demand outputs for the proposed forecast.
- Local Area Model (LAM): a more refined road network model used to provide consistent road-based outputs to inform the TIA, EIAR, microsimulation model, junction design models and traffic management plan testing.
- Microsimulation Model: represents the end-to-end corridor model Proposed Scheme to assist in the operational validation of proposed designs with the visualisation of the potential Proposed Scheme impacts and benefits.
- Local Junction Models: each junction along the Proposed Scheme were developed to support local junction design development.

For the purposes of the Junction Design Report (JDR), results from the local junction models were extracted, which used LinSig, an industry-standard software that provides comprehensive assessment and design of a junction or a network of junctions.

The local junction models were used to inform junction design considerations and 'proof of concept' demonstration of the Proposed Scheme. The signal staging, timing and phasing from LinSig were incorporated into the three tiers of transport modelling hierarchy and it should be noted that this was an iterative approach throughout the design process.

This report presents the results of the local junction modelling which was the primary tool used by the design team to design and refine junction layouts. The 2028 scenario modelling results are presented in this report which represent an assessment of the junction designs for the opening year.

BusConnects	Ringsend to City Centre Core Bus Corridor Scheme

Figure 2-3 presents an example of the local junction modelling results from LinSig presented in this report. A description of the images follows.

A shows the junction layout in LinSig and the results per lane, which are the following:

- Average Delay per PCU (sec) this is the number located at the back of the lane in Figure 3 and is the average delay for each PCU per lane;
- Degree of Saturation (%) this is the number located in the middle of the lane in Figure 3 and is the ratio of Flow to Capacity per lane. The theoretical capacity of a junction is 90% and anything less than this assumes that the junction is within capacity; and
- Mean Max Queue (PCU) this is the number located at the front of the lane in Figure 3 and is maximum
  queue (per lane) within a typical cycle.

B is the Timing Dial that shows an overview of signal times for all Stage Streams.

C is the Stage Diagram that shows the staging, phasing and timings of the junction.

D shows the following Network Summary Results:

- Cycle (seconds) Cycle time in seconds;
- PRC (%) Practical Reserve Capacity, which is the available spare capacity at a junction (i.e. negative PRC = over-capacity; positive PRC = spare capacity);
- Delay (PCUhr) the total aggregate delay on all lanes controlled by each Stage Stream; and
- Bus delay (PCUhr) the average bus delay per direction on the Proposed Scheme per junction.

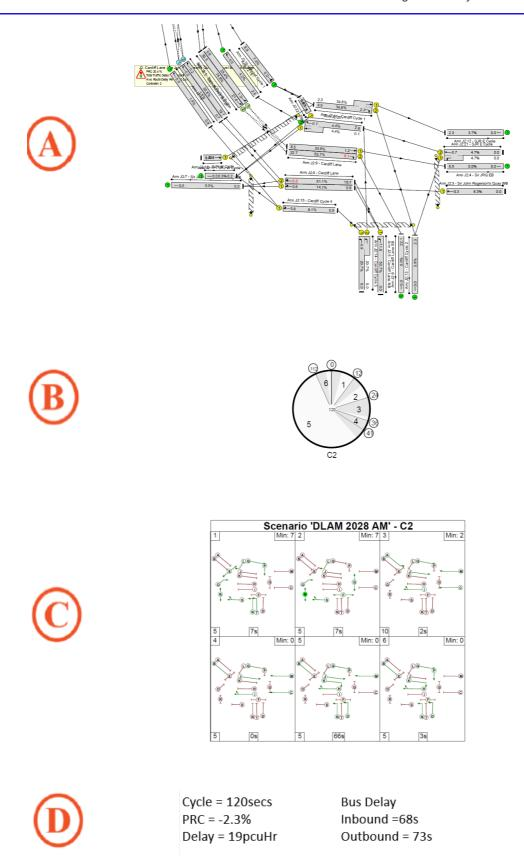


Figure 2-3 Example of the local junction modelling results in the JDR

It should be noted that modelling bus priority signals is not possible in LinSig due to its dynamic nature. However, this was modelled in the microsimulation model and is reported in the Transport Impact Assessment Report and Transport Modelling Report.

### 2.3 People Movement at Signals Calculator

The prioritisation of people movement and maximising the throughput of sustainable modes (i.e. walking, cycling and bus modes) in advance of the consideration and management of general vehicular traffic (private car) movements at junctions were the policy led approach to the junction design for the Proposed Scheme. Therefore, in order to quantify this for the purposes of supporting this policy led approach, the People Movement at Signals (PMS) Calculator was developed. The PMS Calculator was used to validate the design and the assertion that the proposal would result in greater throughput of people.

The PMS Calculator provided an initial estimate of green time allocation for all movements at a 'typical' junction on the basis that sustainable mode movements should be accommodated foremost to maximise people movement, with the remaining green time allocated to general traffic movements. The PMS calculator was also set up to cater for the four junction types as proposed in the BusConnects Preliminary Design Guidance Booklet.

The information used for the purposes of PMS Calculator include the following:

- Number of buses required to be accommodated along the corridor (informed from the network re-design proposals);
- Estimated cycling demand (from early stage runs of the ERM);
- · Pedestrian crossing width and resultant crossing timing requirements; and
- Vehicular capacity at each junction (derived by LinSig).

The bus demand and vehicular capacity per hour were converted to number of persons in order to calculate the total number of people (including pedestrians and cyclists) that can be accommodated at each junction in the Proposed Scheme per hour.

It should be noted that the PMS Calculator is based on theoretical capacity of the design and would generally be different from the local junction modelling results in LinSig, which is based on operational capacity or Practical Reserve Capacity (PRC) and future transport demands. Therefore the PMS Calculator results are shown in the JDR, in tandem with the LinSig results, to display both the movement of people (relative to the available capacity) and vehicles along the Proposed Scheme.

Additionally, the vehicular capacity per arm for each junction (as marked in the image below) is the capacity calculated in LinSig, which factors in parameters such as geometry and red time. Therefore, the vehicular capacity is dependent on each junction design. These vehicular capacities were directly extracted from LinSig for each traffic lane of all junctions and applied in the PMS Calculator.

The vehicular capacities were then converted to number of people using an assumed occupancy factor of 1.2 per vehicle.

Therefore, the percentage displayed in the Junction Design Report for General Traffic is the volume/capacity of people per junction. It should be noted that the capacity used for general traffic is based on the total volume and capacity for the junction overall (i.e. total of all arms) and therefore does not directly reflect the PRC results in LinSig, which reflects the maximum degree of saturation on the worst lane.

Below is an example image of PMS Calculator results, which shows the capacity used by mode (**blue**), as well as the combined capacity used for all modes (**black**).

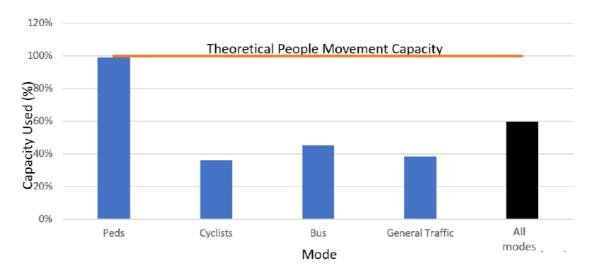


Figure 2-4 Example image of People Movement at Signals Calculator results

Each junction has a certain theoretical capacity for each mode based on green time and has been examined as to how this green time can cater for the anticipated demand through the junction. In the scenario described within Figure 2-4, due to high pedestrian volumes the junction has reached its theoretical capacity for pedestrians, as no additional green time can be applied to pedestrian phases. However, it is also the case in this example scenario that the volumes of cyclists, buses, and general traffic are below the theoretical capacity. As such, if there were an increased demand for any or all of these modes the junction could continue to cater for such a demand (up to the theoretical capacity for the relevant mode and/or the overall theoretical capacity for all modes).

### 3 Junctions Assessed


A total number of 12 junctions in the Proposed Scheme are presented in this report, which are as follows:

- Commons Street / Custom House Quay
- Guild Street / North Wall Quay / Beckett Bridge
- Park Lane / North Wall Quay
- New Wapping St / North Wall Quay
- Castleforbes Road / North Wall Quay
- North Wall Avenue / North Wall Quay
- Lombard Street / City Quay
- Cardiff Lane / Sir John Rogerson's Quay / Beckett Bridge
- · Forbes Street / Sir John Rogerson's Quay
- Blood Stoney Road / Sir John Rogerson's Quay
- Dodder PT Bridge / East Link Road
- Memorial road / Custom House / Talbot Bridge

The junctions design and modelling commentary and results are presented in similar order as above in the next section.


### 4 Junction Design and Modelling Results

### Contents




### **Description of Options**

- Summary
- EPR
- Draft PRO PC2
- Draft PRO PC3



### **Description of Options cond.**

- Interim Design Development (where relevant)
- Stage B Review
- Final Draft (Work In Progress)



### **LinSig Outputs and People Movement Calculator**

- People Movement Calculator
- Flow Diagrams
- LinSig Results

Subject	BusConnects Core Bus Corridors Junction [	Design Rationale	
Date	May 2022		
Route	Ringsend to City Centre Scheme	Job No/Ref	19.117

### Commons Street/Custom **House Quay**

#### **Summary**

Junction is in compliance with the BusConnects Preliminary Design Guidance Booklet with respect to pedestrians, cyclists and buses.

Layout of junction updated introducing protected cycle infrastructure and new Bus lane infrastructure in the eastbound and westbound direction.

The design rationale is to provide more priority to buses, enable bus priority signalling, and to improve pedestrian and cyclist safety.

### **Signal Operation**

A five stage signal operation is proposed.

Bus priority signal for right turning buses and Signal controlled priority.

Pedestrian crossings operate in their own stage.

### **Change Made**

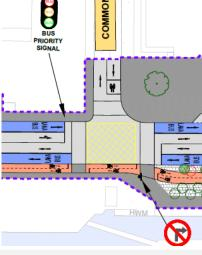
- 1. Two-way cycle track introduced on the quay
- 2. Removal of outbound advisory cycle lane
- 3. ASL provided on **Commons Street**
- 4. Widened pedestrian crossings

### **Reason for Change**

- 1. To provide continuous cycle infrastructure.
- 2. Allows outbound bus lane to develop
- 3. To provide a stacking space for cyclists from Commons Street.
- 4. To improve pedestrian crossing capacity.

### **Impact of Change**

- 1. Improved cycle infrastructure along the north quays in both directions
- 2. Improved bus priority in the outbound direction
- 3. Improved cycle infrastructure.
- 4. Improved pedestrian facilities



- 1. Inbound bus lanes introduced.
- 2. Right turn lane removed and right turn general traffic ban introduced
- 3. Left turn manoeuvres to be made from the general traffic lane
- 1. To provide inbound bus infrastructure on the north quays
- 2. To provide dedicated bus lane infrastructure
- 3. To provide dedicated bus lane infrastructure.
- 1. Footpath narrowed on south side
- 2. Improved bus priority in the inbound direction
- 3. Improved bus priority in the outbound direction



.....

- 1. Commons Street stop line reverted to existing location
- 1. Left turning buses require 1. Facilitates left turning the stop line to be set back to accommodate the overswing
  - buses

DRAFT PRO (PC3)

EPR

Subject	BusConnects Core Bus Corridors Junction Design Rationale		
Date	May 2022		
Route	Ringsend to City Centre Scheme	Job No/Ref	19.117

### Commons Street/Custom **House Quay**



**EXISTING** 



# PRIORITY SIGNAL STAGE B REVIEW

### **Change Made**

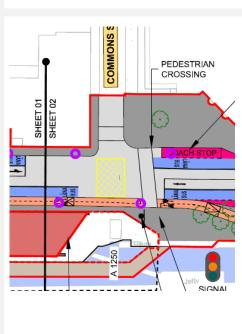
- 1. Coach stop added in both directions
- 2. Boardwalk provided around existing building
- 3. Outbound bus and general traffic stop lines set back
- 4. Western arm pedestrian crossing removed

### **Reason for Change**

- 1. To continue to accommodate services as existing
- 2. To overcome the pedestrian footpath constraint created adjacent to the building
- 3. To better accommodate left turning buses from the bus lane
- 4. Insufficient room for waiting pedestrians who may overflow onto the cycle track

### **Impact of Change**

- 1. Coach services retained
- Improved pedestrian facilities
- 3. Improved priority and for left turning buses
- Removal of potential conflict between cyclists and pedestrian

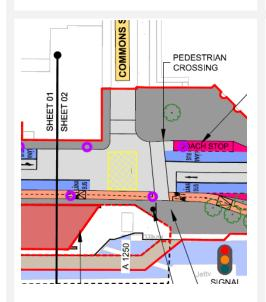


- 1. Eastern arm north-south pedestrian crossing realigned
- 2. Eastbound stop line adjusted closer to the junction
- 1. To provide sufficient set back from coach stop
- 2. Staging plan modified to accommodate better left turning manoeuvres.
- 1. Improved intervisibility for pedestrians.
- 2. Decreased intergreen time to accommodate the manoeuvre.

FINAL DRAFT (WIP)

Subject	BusConnects Core Bus Corridors Junction Design Rationale		
Date	May 2022		
Route	Ringsend to City Centre Scheme	Job No/Ref	19.117

### Commons Street/Custom House Quay



Do Something: 2028: AM

Cycle = 120secs PRC = 74.1% Delay = 8pcuHr

Bus Delay Inbound = 9s Outbound = 63s

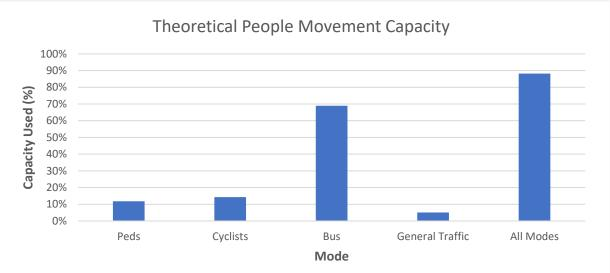
Do Something: 2028: PM

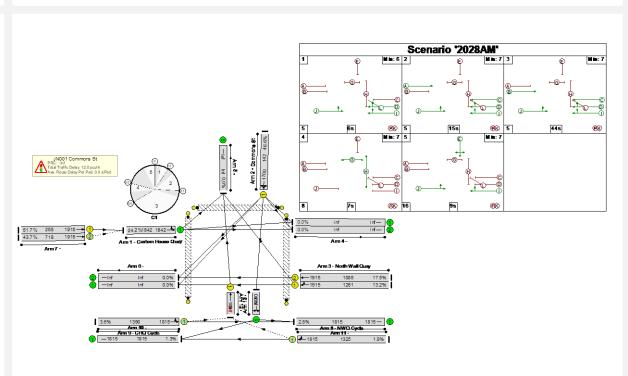
Cycle = 105secs PRC = 58.2% Delay = 7pcuHr

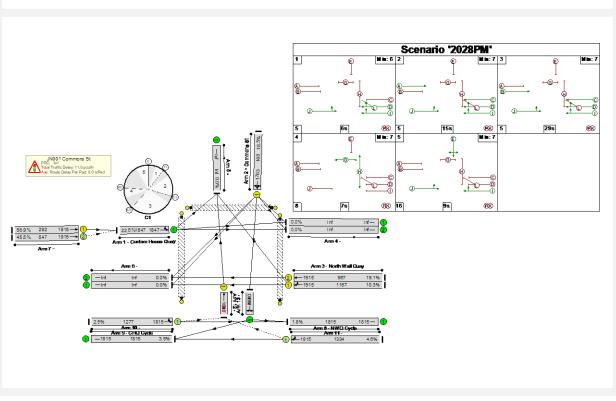
Bus Delay Inbound = 10s Outbound = 56s

### Capacity / Delay

### People Movement Calculator - Capacity







Subject	BusConnects Core Bus Corridors Junction Design Rationale		
Date	May 2022		
Route	Ringsend to City Centre Scheme	Job No/Ref	19.117

Guild Street/North Wall Quay



#### Summary

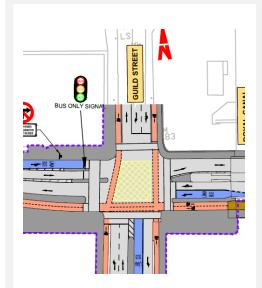
Junction is in compliance with the BusConnects Preliminary Design Guidance Booklet with respect to pedestrians, cyclists and buses.

Layout of junction updated introducing protected cycle infrastructure and new Bus lane infrastructure in the eastbound and westbound direction and improving approach and egress alignments.

The design rationale is to provide more priority to buses, enable bus priority signalling, and to improve pedestrian and cyclist safety.

### **Signal Operation**

A seven stage signal operation.
Bus Priority Signal for right turning buses
Pedestrian crossings operate in their own stage.



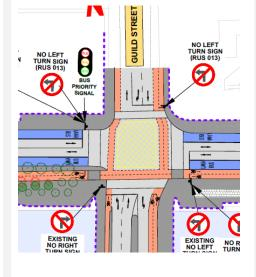
### **Change Made**

- 1. Two-way cycle track continued in the east west direction.
- 2. Bus gate introduced for outbound buses
- Left turning Bus lane developed on eastern arm
- Southbound lane reorientation on Samuel Beckett Bridge
- 5. Northbound cycle track removed from eastern north-south movement

### **Reason for Change**

- 1. To provide continuous cycle infrastructure.
- 2. To improve bus priority.
- 3. To improve bus priority.
- 4. To accommodate bus oversweeping movements
- 5. To provide wider footpaths.

- Improved cycle facilities along the north quays in both directions
- 2. Improved outbound bus provision.
- Improved southbound bus provision but cycle lane and ASL removed.
- 4. Improved southbound bus provision.
- 5. Reduced quality of cycle infrastructure along Royal Canal Greenway route



- Scherzer bridges
   relocated and two-way
   bus lanes introduced
- 2. Two-way north-south cycle track reinstated
- 3. Left turn bans introduced on three arms.
- Southbound arm of Samuel Beckett Bridge reduced to one lane
- 5. No shared bus lanes
- Widened pedestrian crossings

- 1. To increase the road carriageway width and provide uninterrupted bus infrastructure.
- To maintain a high quality cycle along the Royal Canal Greenway
- 3. To maintain capacity of this critical junction
- To improve the pedestrian facilities on the east side of the bridge
- 5. To improve bus priority.
- 6. To improve pedestrian facilities

- Improved bus provision along the north quays and improve capacity at the junction
- Existing high quality cycle infrastructure maintained
- 3. Sufficient volumes of traffic can be accommodated by the new staging plans
- 4. Reduced southbound capacity across the bridge
- 5. Dedicated bus stop to the stop line provided
- 6. Improve pedestrian facilities

- IO RIGHT
  UEN SION
  RIUS 012)

  ODEFT TURN SION
  (RUS 013)

  PRIORITY
  BIGNAL

  EXISTING
  NO RIGHT
  TURN SIGN
  (RUS 013)

  PRIORITY
  BIGNAL

  RUS 012)

  PRIORITY
  BIGNAL

  RUS 012)

  PRIORITY
  BIGNAL

  RUS 012)

  PRIORITY
  BIGNAL

  RUS 013)

  RUS 012)

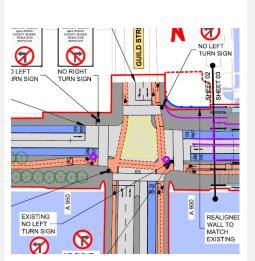
  RUS 013)

  RUS 013)

  RUS 012)
- Protected cycle infrastructure introduced
- Bus lane reintroduced southbound across the bridge
- To improve the safety and segregation of the cyclists through the junction
- 2. Bus infrastructure required to maintain priority for west to south bus route
- Improved cycle safety and segregation through the junction
- Bus infrastructure reinstated and capacity restored across the bridge

Guild Street/North Wall	
Quay	





### Change Made

- 1. Improved protected cycle infrastructure
- 2. Pedestrian crossings further widened where possible
- 3. Two-way cycle track alignment modified

### Reason for Change

- To improve the safety and segregation of the cyclists through the junction
- 2. To improve pedestrian provision
- 3. A better understanding of the space requirements for the relocated Scherzer bridges

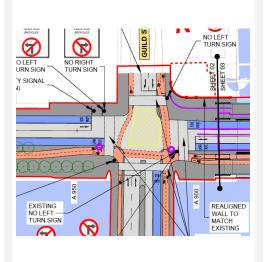
### **Impact of Change**

- Improved cycle safety and segregation through the junction
- 2. Improved pedestrian provision
- Improved space for Scherzer bridges in their new locations

1. None

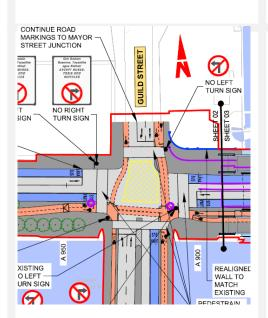
1. None

1. None



Subject	BusConnects Core Bus Corridors Junction Design Rationale		
Date	May 2022		
Route	Ringsend to City Centre Scheme	Job No/Ref	19.117

### Guild Street/North Wall Quay



Do Something: 2028: AM

Cycle = 120secs PRC = -52.2% Delay = 87pcuHr

Bus Delay Inbound = 65s Outbound = 45s

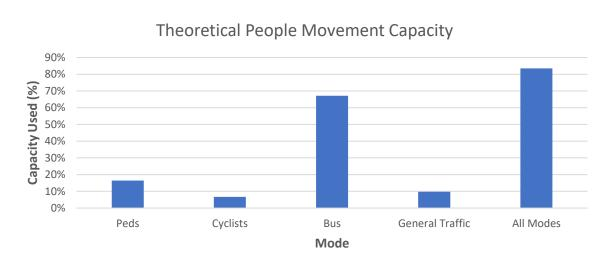
Do Something: 2028: PM

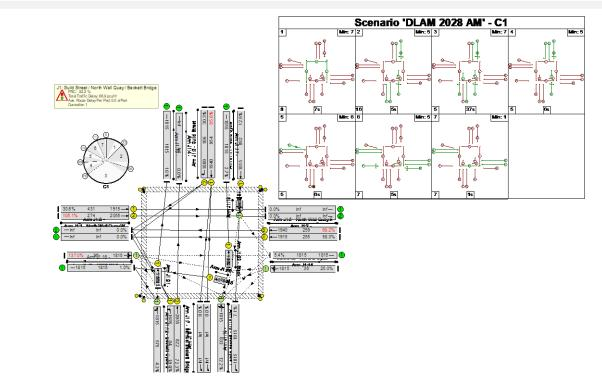
Cycle = 105secs PRC = -9.9% Delay = 39pcuHr

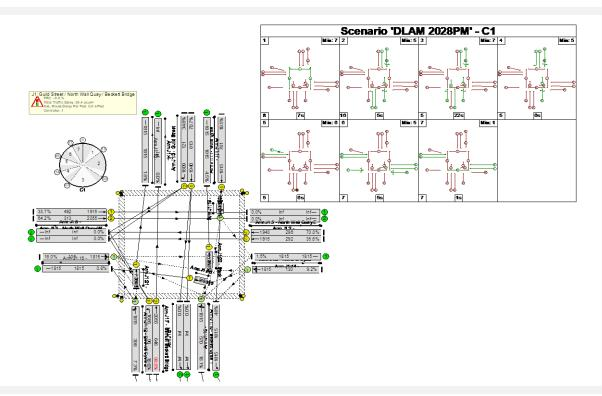
Bus Delay Inbound = 37s Outbound = 49s

### Capacity / Delay

### People Movement Calculator - Capacity







Subject	Subject BusConnects Core Bus Corridors Junction Design Rationale			
Date	May 2022			
Route	Ringsend to City Centre Scheme	Job No/Ref	19.117	

### Park Lane/North Wall Quay

#### Summary

Junction is in compliance with the BusConnects Preliminary Design Guidance Booklet with respect to pedestrians, cyclists and buses.

Layout of junction updated introducing protected cycle infrastructure and removing on street parking to include new Bus lane infrastructure.

The design rationale is to provide more priority to buses, enable bus priority signalling, and to improve pedestrian and cyclist safety.

### **Signal Operation**

A six stage signal operation. Bus priority signal for right turning buses

Pedestrian crossings operate in their own stage.



PRO

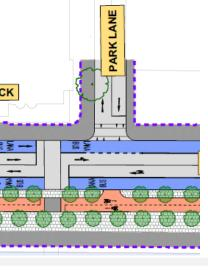
### **Change Made**

- 1. Two-way continuous cycle track introduced on the southern side.
- 2. Outbound bus lane infrastructure introduced
- 3. Signalised junction removed
- 4. Pedestrian crossing provided

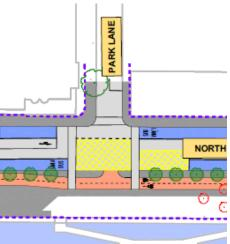
### **Reason for Change**

- 1. To provide continuous cycle infrastructure.
- 2. To improve the bus priority infrastructure along the bus corridor
- 3. To improve traffic throughput along the north quays
- To ensure pedestrian crossing ability is maintained

- 1. Improved cycle facilities along the north quays
- 2. Outbound cycle lane and on-street parking removed.
- 3. Controlled pedestrian crossing removed and junction capacity impacted
- 4. Ensures continuation of pedestrian crossing opportunity



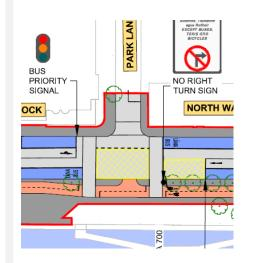
- 1. Raised pedestrian platform provided across Park Lane arm
- 2. Access provided for cyclists on the two-way cycle track to and from Park Lane
- 3. Tree landscaping included
- 1. To improve pedestrian crossing priority across the Park Lane arm
- 2. To improve interconnectivity between radial and orbital cycle infrastructure
- 3. To ensure segregation between cyclists and pedestrians
- 1. Better pedestrian safety and priority across the junction
- 2. Direct access provided for cyclists to and from Park Lane
- 3. Improved visual amenity and character of the campshires



- 1. Reduced landscaping
- 2. Junction control reintroduced
- 3. Controlled crossings across cycle track
- 1. Taking into consideration separate plans for the Liffey Campshires
- 2. To ensure safe movements for cyclists to and from Park Lane
- 3. To ensure pedestrian priority across the cycle tracks
- 1. Reduced landscaping and footpath adjacent to the cycle track
- 2. Dedicated crossing phase introduced for radial cyclists and controlled pedestrian crossing across all arms of the junction
- 3. Increased pedestrian intergreen times and reduced operational capacity of the junction

Park	Lane/North	Wall	Quav
I GIIV		VVGII	Quuy





. 4	
A	

1.	Pedestrian crossings
	widened

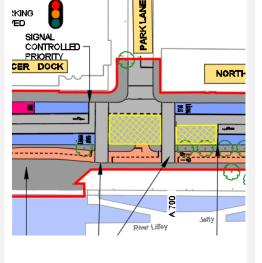
**Change Made** 

2. Right turn ban eastern

### **Reason for Change**

- 1. To improve the pedestrian facilities at the junction
- 2. To improve the capacity of the junction

- 1. Improved pedestrian infrastructure
- 2. Restricted access for Park Lane residents

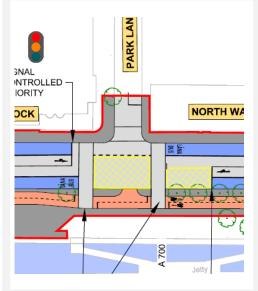


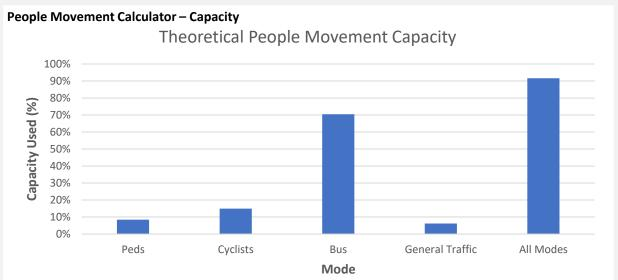
- 1. Right turn provision reinstated
- 1. Impact to access for Park Lane residents
- 1. Access for Park Lane residents reinstated

Subject	BusConnects Core Bus Corridors Junction Design Rationale		
Date	May 2022		
Route	Ringsend to City Centre Scheme	Job No/Ref	19.117

### Park Lane/North Wall Quay

### Capacity / Delay

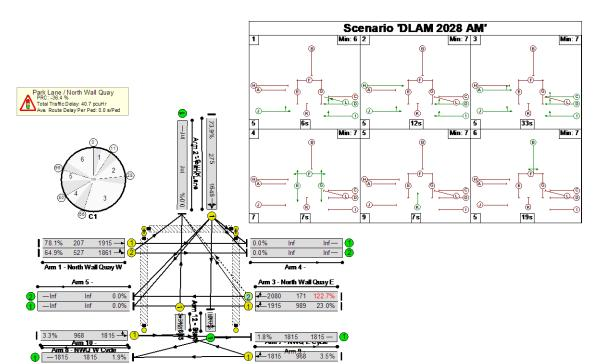




Do Something: 2028: AM

Cycle = 120secs PRC = -36.4% Delay = 41pcuHr

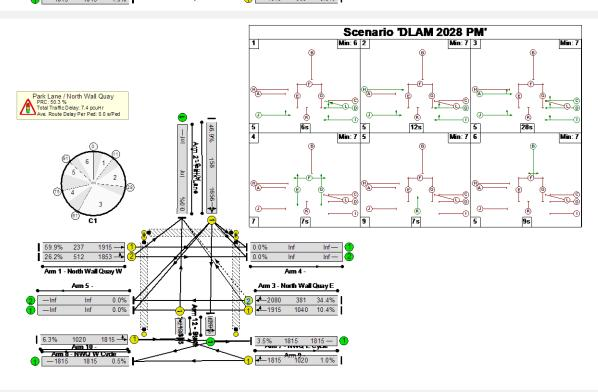
Bus Delay Inbound = 18s Outbound = 89s



Do Something: 2028: PM  $\,$ 

Cycle = 105secs PRC = 50.3% Delay = 8pcuHr

Bus Delay Inbound = 14s Outbound = 62s



Subject	BusConnects Core Bus Corridors Junction Design Rationale		
Date	May 2022		
Route	Ringsend to City Centre Scheme	Job No/Ref	19.117

### New Wapping Street/North Wall Quay



#### Summary

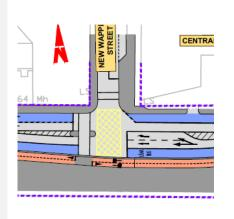
Junction is in compliance with the BusConnects Preliminary Design Guidance Booklet with respect to pedestrians, cyclists and buses.

Layout of junction updated introducing protected cycle infrastructure and new Bus lane infrastructure in the eastbound and westbound direction and improving approach and egress alignments.

The design rationale is to provide more priority to buses, enable bus priority signalling, and to improve pedestrian and cyclist safety.

### **Signal Operation**

A five stage signal operation.
Bus Priority Signal for right turning buses.
Pedestrian crossings operate in their own stage.



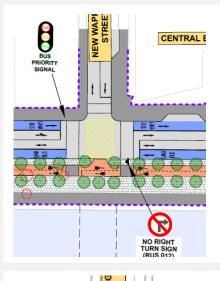
### **Change Made**

- Two-way continuous cycle track introduced on the southern side.
- 2. Bus lane infrastructure continuous through the junction
- 3. Reduced pedestrian crossing locations
- 4. New Wapping Street narrowed to single traffic lane

### **Reason for Change**

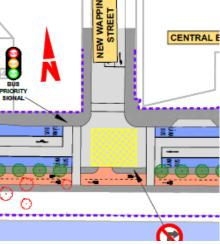
- 1. To provide continuous cycle infrastructure.
- 2. To improve the bus priority along the north quays
- Reduced pedestrian footpath width on the northern footpath to accommodate both passing and waiting pedestrians
- 4. Anticipated reduced traffic demand

- 1. Improved cycle facilities along the north quays
- 2. Improved bus provision along the north quays.
- 3. Reduced pedestrian crossing opportunities
- 4. Improved public realm area



- Pedestrian crossing reinstated
- Access provided for cyclists on the two-way cycle track to and from New Wapping Street
- Tree landscaping included
- 4. Right turn lane removed and right turn ban introduced
- To reinstate existing crossing opportunities for pedestrians
- 2. To improve interconnectivity between radial and orbital cycle infrastructure
- 3. To ensure segregation between cyclists and pedestrians
- 4. To improve the operational capacity of the junction

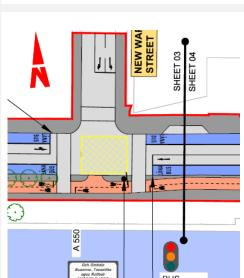
- Pedestrian crossing priority reinstated
- Direct access provided for cyclists to and from New Wapping Street
- Improved visual amenity and character of the campshires
- Reduced impact on the Liffey Campshires and reduced carriageway width



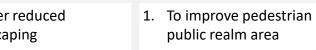
- 1. Reduced landscaping
- Two lanes on New Wapping Street reinstated
- 3. Controlled crossings across cycle track
- Taking into consideration separate plans for the Liffey Campshires
- 2. Traffic capacity of the junction compromised
- To provide pedestrian right of way across the cycle track
- Reduced landscaping and footpath adjacent to the cycle track
- 2. Improved junction capacity
- Increased pedestrian intergreen times and reduced junction operational capacity

New Wapping
Street/North Wall Quay





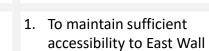
1.	Further reduced
	landscaping



**Reason for Change** 



**Change Made** 



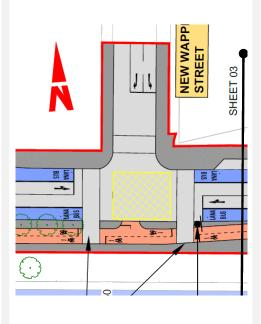
1. Reduced operational capacity of the junction but accessibility to deprived geographical area maintained

**Impact of Change** 

wider pedestrian public

1. Narrowed verge and

realm

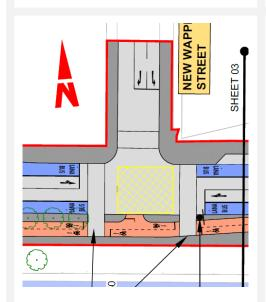


- 1. Right turn manoeuvre reinstated

Subject	BusConnects Core Bus Corridors Junction Design Rationale		
Date	May 2022		
Route	Ringsend to City Centre Scheme	Job No/Ref	19.117

### New Wapping Street/North Wall Quay

### Capacity / Delay



Do Something: 2028: AM

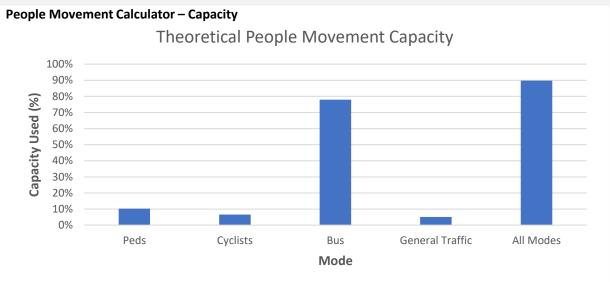
Cycle = 120secs PRC = 61.3% Delay = 7pcuHr

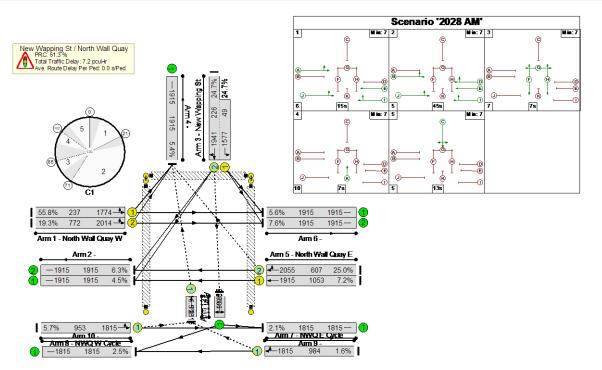
Bus Delay Inbound = 15s Outbound = 66s

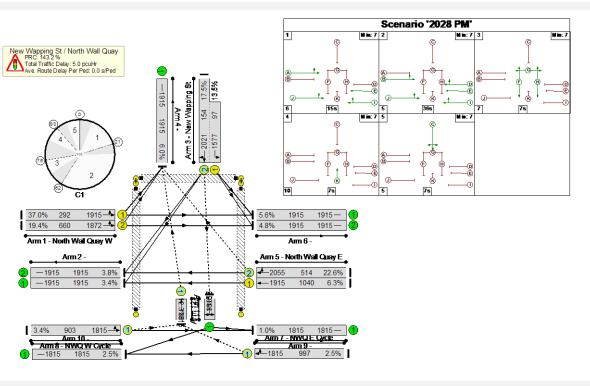
Do Something: 2028: PM

Cycle = 105secs PRC = 143.2% Delay = 4.96pcuHr

Bus Delay Inbound = 13s Outbound = 50s







### Castleforbes Street/North Wall Quay



#### Summary

Junction is in compliance with the BusConnects Preliminary Design Guidance Booklet with respect to pedestrians, cyclists and buses.

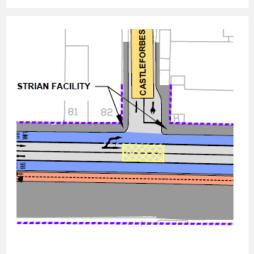
The Junction has become fully signalised junction with new pedestrian crossings and new protected cycle infrastructure and new Bus lane infrastructure have been introduced.

The design rationale is to provide more priority to buses, enable bus priority signalling, and to improve pedestrian and cyclist safety.

### **Signal Operation**

A five stage signal operation.

Pedestrian crossings operate in their own stage.



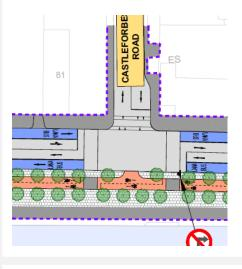
### 1. Inbound bus lane introduced

**Change Made** 

### 1. To improve bus provision along the north quays

**Reason for Change** 

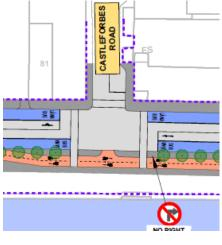
1. All parking removed and improved bus provision.



- Fully signalised junction with complete pedestrian crossing facilities on all arms
- 2. Right turn ban introduced to Castleforbes Road
- Access provided for cyclists on the two-way cycle track to and from Castleforbes Road
- 4. Tree landscaping included

- 1. To improve pedestrian crossing opportunities
- To improve the operational capacity of the junction
- 3. To improve interconnectivity between radial and orbital cycle infrastructure
- To ensure segregation between cyclists and pedestrians

- 1. Improved pedestrian facilities
- 2. Improved operation capacity through the junction
- Direct access provided for cyclists to and from Castleforbes Road
- Improved visual amenity and character of the campshires



- 1. Reduced landscaping
- 2. Fully signalised pedestrian facilities
- 3. Controlled crossings across cycle track
- Taking into consideration separate plans for the Liffey Campshires To ensure the safety of pedestrians
- Ensure priority for pedestrians crossing all arms of the junction
- To ensure pedestrian right of way across cycle tracks
- Reduced landscaping, footpath adjacent to the cycle track
- 2. Fully controlled pedestrian facilities
- Increased pedestrian intergreen times and reduced operational capacity of the junction

Subject	BusConnects Core Bus Corridors Junction Design Rationale		
Date	May 2022		
Route	Ringsend to City Centre Scheme	Job No/Ref	19.117

### Castleforbes Street/North Wall Quay



g Em (	


BUS PRIORITY SIGNAL	CASTLEFORBE	BUS PRIORIT SIGNAL
1 1 1 1 1 1 1 1 1 1 1 1 1 1 1 1 1 1 1		35 S S S S S S S S S S S S S S S S S S S
A 350		A 300

1.	None


1. None



**Reason for Change** 



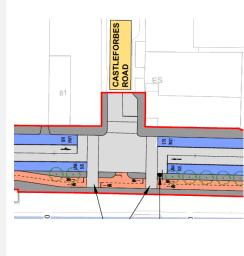
**Change Made** 

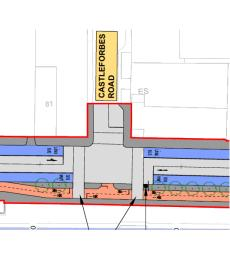




**Impact of Change** 

1. None

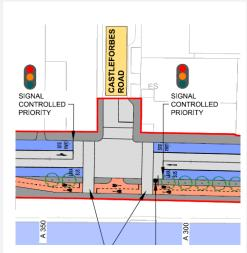




Subject	BusConnects Core Bus Corridors Junction Design Rationale		
Date	May 2022		
Route	Ringsend to City Centre Scheme	Job No/Ref	19.117

### Castleforbes Street/North Wall Quay

### Capacity / Delay



People Movement Calculator - Capacity Theoretical People Movement Capacity 120% 100% Capacity Used (%) 80% 60% 40% 20% 0% Cyclists General Traffic Peds Bus All Modes Mode

Do Something: 2028: AM

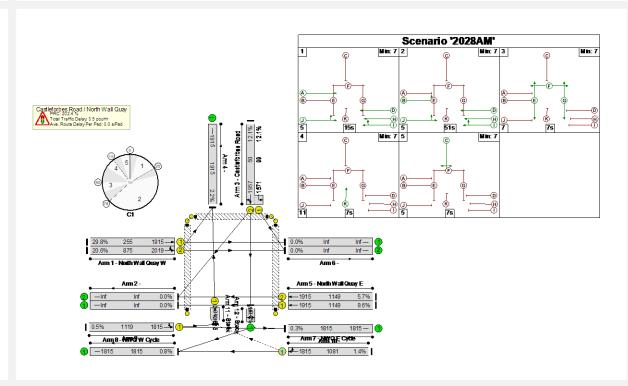
Cycle = 120secs PRC = 202.4% Delay = 4pcuHr

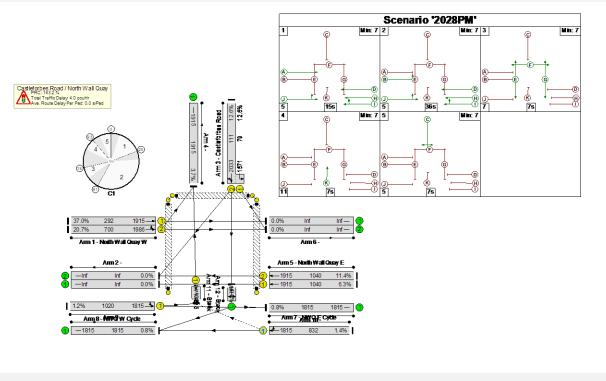
**Bus Delay** Inbound = 12s Outbound = 57s

Do Something: 2028: PM

Cycle = 105secs PRC = 143.2% Delay = 4pcuHr

**Bus Delay** Inbound = 13s Outbound = 50s





Subject	BusConnects Core Bus Corridors Junction Design Rationale		
Date	May 2022		
Route	Ringsend to City Centre Scheme	Job No/Ref	19.117

### North Wall Avenue/North Wall Quay



#### Summary

Junction is in compliance with the BusConnects Preliminary Design Guidance Booklet with respect to pedestrians, cyclists and buses.

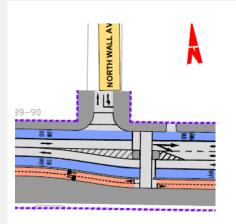
Layout of junction updated introducing protected cycle infrastructure and new Bus lane infrastructure in the eastbound and westbound direction and improving approach and egress alignments.

The design rationale is to provide more priority to buses, enable bus priority signalling, and to improve pedestrian and cyclist safety.

### **Signal Operation**

A five stage signal operation.

Pedestrian crossings operate in their own stage.



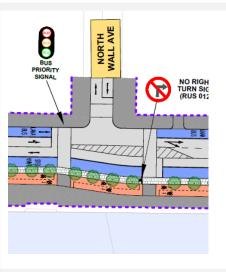
### **Change Made**

- Removal of right turn lane to North Wall Avenue
- 2. Bus lane infrastructure introduced in the inbound direction
- 3. Removed pedestrian crossing at west of junction
- 4. North Wall Avenue left turn only

### **Reason for Change**

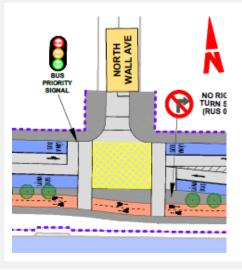
- 1. To provide for bus lane infrastructure
- 2. To improve bus priority along the north quays.
- 3. To align with junction layout modifications.
- 4. Traffic restrictions required due to geometic changes to the junction

- 1. Improved bus infrastructure along the north quays.
- 2. Improved bus infrastructure along the north quays.
- 3. Reduced pedestrian infrastructure provision.
- Local traffic redistribution on the surrounding road network



- Pedestrian crossing reinstated
- 2. Tree landscaping included
- 3. Right turn ban to North Wall Avenue
- 4. North Wall Avenue right turn reinstated
- To provided a minimum level of service pedestrians
- To improve the visual amenity and character of the Liffey Camshires
- To improve the operational capacity of the junction
- To minimise traffic redistribution on the surrounding corridor


- 1. Better pedestrian crossing opportunities
- Improved visual amenity and character of the Liffey Campshires
- 3. Improved operational capacity of the junction



- Updated lane alignment east of junction
- 2. Controlled crossings across cycle track
- 3. Removal of hatched central island
- 4. North Wall Avenue stop line set back
- 1. Increased footpath island on the southern side.
- To ensure pedestrian priority across the cycle tracks
- 3. To align with the single lane exit outbound
- 4. To facilitate over-sweep by buses
- 1. Improved cycling and pedestrian facilities
- Increased pedestrian intergreen times and reduced operational capacity of the junction
- 3. Reduced junction footprint
- 4. Safer turning manoeuvres onto North Wall Avenue

Subject	BusConnects Core Bus Corridors Junction Design Rationale		
Date	May 2022		
Route	Ringsend to City Centre Scheme	Job No/Ref	19.117

### North Wall Avenue/North Wall Quay



STAGE B REVIEW

No.	

Å	1
A 150	

1.	Access provided for
	cyclists on the two-way
	cycle track to and from
	North Wall Avenue

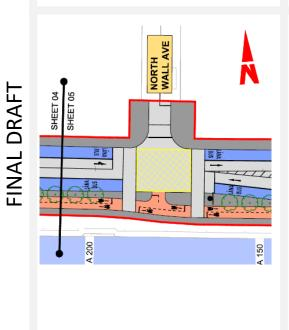
**Change Made** 



**Reason for Change** 

### **Impact of Change**

1. Direct access provided for cyclists to and from North Wall Avenue



1. None

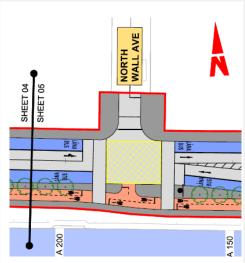
1. None

1. None

Subject	BusConnects Core Bus Corridors Junction Design Rationale		
Date	May 2022		
Route	Ringsend to City Centre Scheme	Job No/Ref	19.117

## North Wall Avenue/North Wall Quay

### Capacity / Delay



Do Something: 2028: AM

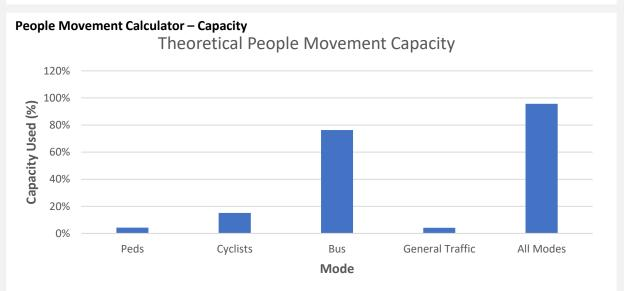
Cycle = 120secs PRC = 59.6% Delay = 4pcuHr

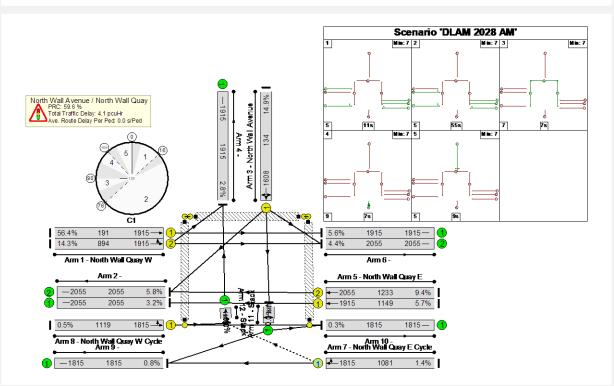
Bus Delay Inbound = 12s Outbound = 73s

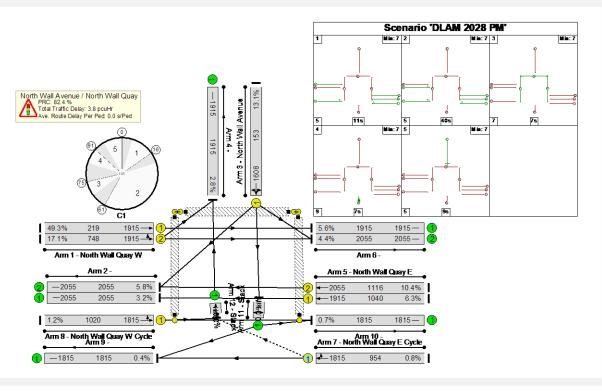
Do Something: 2028: PM

Cycle = 105secs PRC = 82.4% Delay = 4pcuHr

Bus Delay Inbound = 13s Outbound = 60s







Subject	BusConnects Core Bus Corridors Junction Design Rationale		
Date	May 2022		
Route	Ringsend to City Centre Scheme	Job No/Ref	19.117

### Lombard Street/City Quay

#### Summary

Junction is in compliance with the BusConnects Preliminary Design Guidance Booklet with respect to pedestrians, cyclists and buses.

Layout of junction updated introducing new Bus lane infrastructure and improving approach and egress alignments pedestrian and cycle crossing.

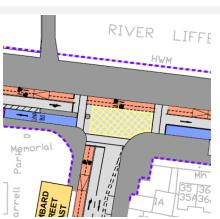
The design rationale is to provide more priority to buses, enable bus priority signalling, and to improve pedestrian and cyclist safety.



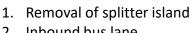
A five stage signal operation.

Pedestrian crossings operate in their own stage.









2. Inbound bus lane

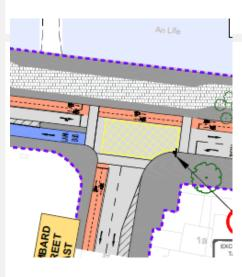
**Change Made** 

- infrastructure provided 3. South quays reduced to
- single eastbound lane Nort-south two-way cycle
- track on Lombard Street East
- 5. Pedestrian crossing facilities re-configurated

### **Reason for Change**

- 1. To allow for the provision of bus infrastructure
- 2. To provide inbound bus priority along the south quays
- 3. To provide improved cycle facilities
- 4. All pedestrian crossings linked with the splitter island

- 1. Improved cycle infrastructure
- 2. Local traffic redistribution on alternative streets
- 3. Dedicated lane for turning right from the west removed to improved bus infrastructure.
- 4. Improved cycle infrastructure provision
- 5. Single crossing movements across all arms



- 1. Bus lane shared with left turning at east of junction
- 2. Southbound cycle lane removed on Lombard Street East
- 3. Parking removed
- 1. Alternative streets not suitable to carry redistributed traffic
- 2. Alternative cycle track provided on western side of Lombard Street East
- 3. Reduce vehicular conflicts along Lombard Street East
- 1. Less impact on unsuitable alternative streets however reduced bus priority.
- Reduced cycle infrastructure provision
- Removal of amenity for local residents



- 1. Access provided for cyclists on the two-way cycle track to and from **Lombard Street East**
- 2. Contra-flow cycle lane on **Lombard Street East**
- Southbound cycle lane on **Lombard Street East** reinstated
- 1. To align with recent cycle track upgrades carried out by OPW
- 2. To tie in with existing cycle infrastructure further south on **Lombard Street East**
- 3. To tie in with existing cycle infrastructure further south on **Lombard Street East**
- 1. Direct access provided for cyclists to and from **Lombard Street East and** existing high quality cycle infrastructure provision retained
- 2. Ensures continuity in quality of cycle infrastructure on **Lombard Street East**
- 3. Ensures continuity in quality of cycle infrastructure on **Lombard Street East**

Lombord	Ctroot	/C:+\	
Lombard	Street	/CILY	Quay



B 10250	River Liffey An Life	B 10300
		NO STRAIGH

	1.	None
B 10300		
STRAIGH		

**Change Made** 








**Reason for Change** 

1. None

1. None

**Impact of Change** 

1. None

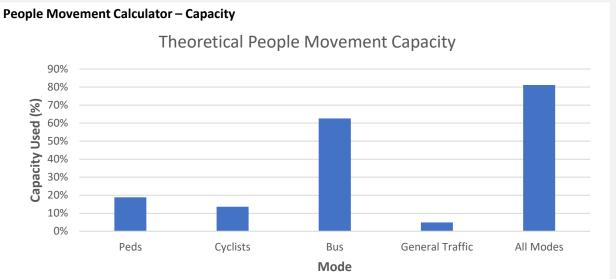


Subject	BusConnects Core Bus Corridors Junction Design Rationale		
Date	May 2022		
Route	Ringsend to City Centre Scheme	Job No/Ref	19.117

### Lombard Street/City Quay

### Capacity / Delay



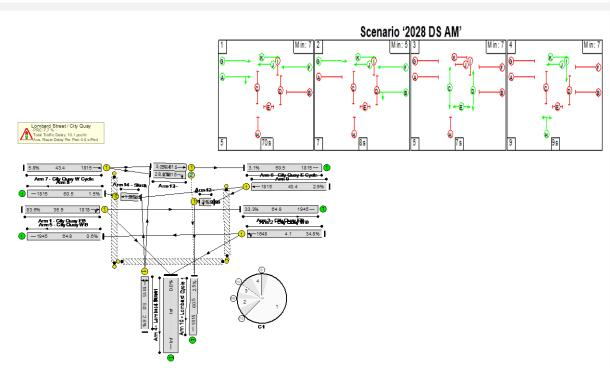


Do Something: 2028: AM

Cycle = 120secs PRC = 0.1%

Delay = 13pcuHr

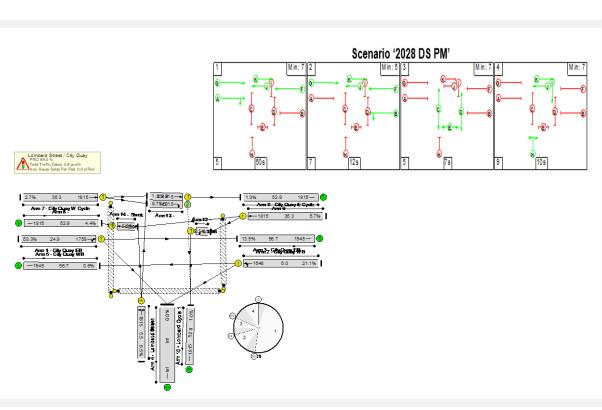
Bus Delay Inbound = 75s Outbound = N/A



Do Something: 2028: PM

Cycle = 105secs PRC = 52.4% Delay = 5pcuHr

Bus Delay Inbound = 53s Outbound = N/A



### Cardiff Lane/Sir John Rogerson's Quay



#### Summary

Junction is in compliance with the BusConnects Preliminary Design Guidance Booklet with respect to pedestrians, cyclists and buses.

Layout of junction updated introducing protected cycle infrastructure and new Bus lane infrastructure in the eastbound and westbound direction and improving approach and egress alignments.

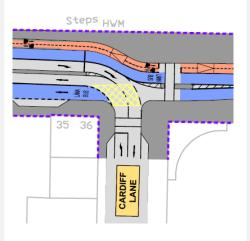
The design rationale is to provide more priority to buses, enable bus priority signalling, and to improve pedestrian and cyclist safety.

### **Signal Operation**

A six stage signal operation.

Signal controlled priority for buses.

Toucan and pedestrian crossings operate in their own stage



### **Change Made**

- Inbound us lane infrastructure introduced
- Outbound Bus lane infrastructure introduced
- Shared space interface at pedestrian crossing removed
- 4. Cardiff Lane reduced to single left turn lane

### **Reason for Change**

- To provide bus priority access from the Dodder PT Bridge
- To provide bus priority access to the Dodder PT bridge
- 3. To improve the segregation between cyclists and pedestrians at the crossing
- 4. Reduced capacity demands expected

- Restricts access to premises on Sir John Rogerson's Quay
- 2. Restricts access to premises on Sir John Rogerson's Quay
- 3. Improved safety for waiting pedestrians
- 4. Improved pedestrian facilities



- Shared outbound traffic lane
- 2. Southbound cycle lane on Cardiff Lane
- 3. Shared inbound traffic lanes on approach to Samuel Beckett Bridge
- 4. Tree landscaping included
- To reduce the road carriageway and provide additional space to pedestrians along the quays
- To provide access for cyclists in the southbound direction
- 3. To segregate westbound and northbound traffic movements
- To ensure segregation between cyclists and pedestrians
- Improved pedestrian facilities however reduced southbound capacity from Samuel Beckett Bridge
- Improved accessibility for cyclists in the southbound direction
- 3. Reduced bus priority infrastructure
- Improved visual amenity and character of the campshires



- 1. Two lanes reinstated in the outbound direction
- Cycle lane provided on Cardiff Lane and continued inbound
- 3. Dedicated inbound bus lane
- 4. Landscaping scope reduced
- In keeping with developing BusConnects design principles.
- In keeping with developing BusConnects design principles.
- 3. To provide westbound bus infrastructure
- Taking into consideration separate plans for the Liffey Campshires To ensure the safety of pedestrians
- Reallocation of road space
- 2. Improved alignment
- 3. Improved bus provision in the westbound direction
- Reduced landscaping and footpath adjacent to the cycle track

Subject	BusConnects Core Bus Corridors Junction Design Rationale		
Date	May 2022		
Route	Ringsend to City Centre Scheme	Job No/Ref	19.117

### Cardiff Lane/Sir John Rogerson's Quay

**EXISTING** 

STAGE B REVIEW

**FINAL DRAFT** 





# SHEET 02 RET. EXI TO EXISTING NO

### **Change Made**

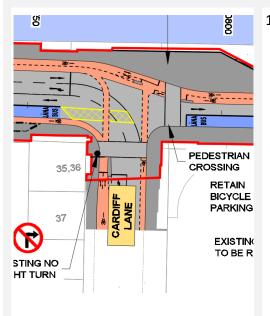
- 1. Protected cycle infrastructure updated
- 2. Northbound connection provided to the two-way cycle track

### **Reason for Change**

- 1. To ensure protection for cyclists through the junction
- 2. Improved connectivity between the two-way cycle track and to facilitate right turning cyclists from Cardiff Lane

### **Impact of Change**

- 1. Improved cycle facilities
- 2. Improved cycle facilities



1. None

1. None

1. None

Subject	BusConnects Core Bus Corridors Junction Design Rationale		
Date	May 2022		
Route	Ringsend to City Centre Scheme	Job No/Ref	19.117

## Cardiff Lane/Sir John Rogerson's Quay



Do Something: 2028: AM

Cycle = 120secs PRC = -2.3% Delay = 19pcuHr

Bus Delay Inbound =68s Outbound = N/A

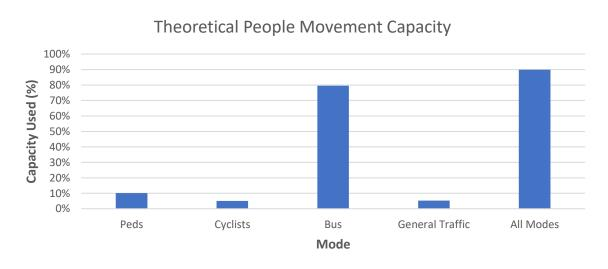
Do Something: 2028: PM

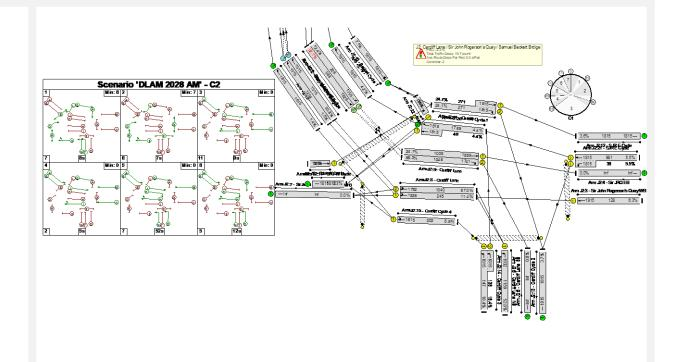
Cycle = 105secs PRC = 32.2% Delay = 11pcuHr

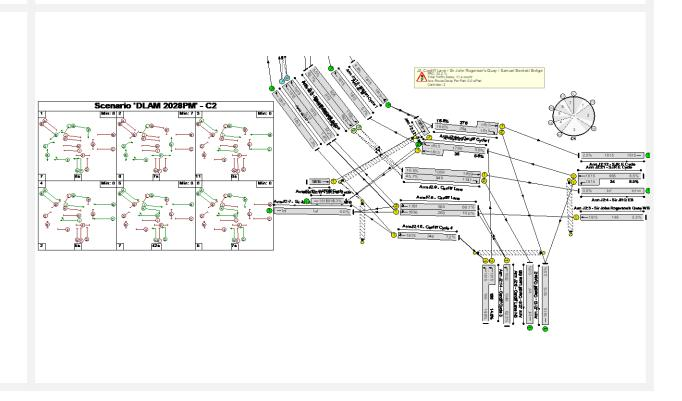
Bus Delay Inbound = 58s Outbound = N/A

#### Capacity / Delay


#### People Movement Calculator - Capacity







## Forbes Street/Sir John Rogerson's Quay



#### Summary

Junction is in compliance with the BusConnects Preliminary Design Guidance Booklet with respect to pedestrians, cyclists and buses.

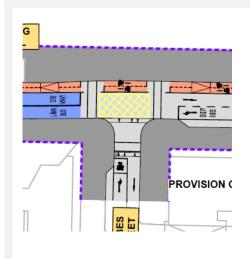
Layout of junction updated improving protected cycle infrastructure, pedestrian crossing, Bus lane infrastructure and egress alignments.

The design rationale is to provide more priority to buses and to improve pedestrian and cyclist safety.

#### **Signal Operation**

A four stage signal operation.

Pedestrian crossings operate in their own stage.



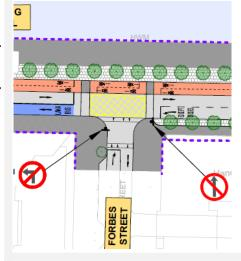
#### **Change Made**

- Shared space interface at pedestrian crossing removed
- 2. Bus gate introduced on the western arm
- 3. Parking removed from the western arm

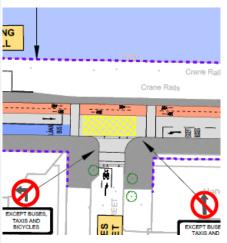
#### **Reason for Change**

- To improve the segregation between cyclists and pedestrians at the crossing
- 2. To provide dedicated bus facilities.
- 3. No access to parking as a result of the bus gate

- 1. Improved safety for waiting pedestrians
- Local redistribution of traffic to unsuitable alternative streets
- 3. Improved public realm area



- Shared outbound traffic on western arm
- 2. ASL removed from Forbes Street
- 3. Tree landscaping included
- To align with changes made at Cardiff Lane
- 2. Design Error
- To ensure segregation between cyclists and pedestrians
- Less impact from traffic redistribution on unsuitable alternative streets however reduced bus priority.
- 2. Reduced cycle infrastructure provision
- 3. Improved visual amenity and character of the campshires

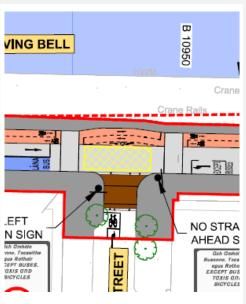


- ASL reinstated on Forbes
   Street
- 2. Landscaping scope reduced
- 3. Controlled crossings across cycle track
- Rectifying an earlier design error
- Taking into consideration separate plans for the Liffey Campshires To ensure the safety of pedestrians
- 3. To ensure pedestrian right of way across the cycle tracks
- 1. Cycle infrastructure reinstated
- 2. Removed landscaping and footpath adjacent to the cycle track
- 3. Increased intergreen times for pedestrian crossings

Forbes Street/Sir John
Rogerson's Quay







#### 1. Access provided for cyclists on the two-way cycle track to and from **Forbes Street**

**Change Made** 

#### interconnectivity orbital cycle infrastructure

### 1. To improve between radial and

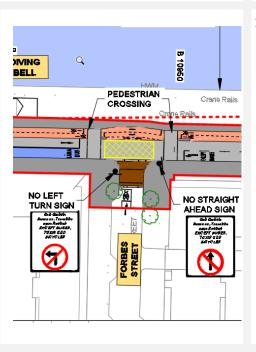
**Reason for Change** 



#### **Impact of Change**

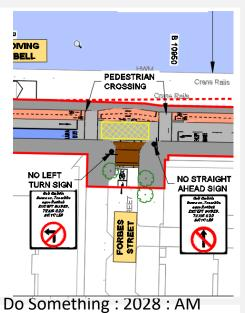
1. Direct access to the twoway cycle track provided to and from Forbes Street

1. None



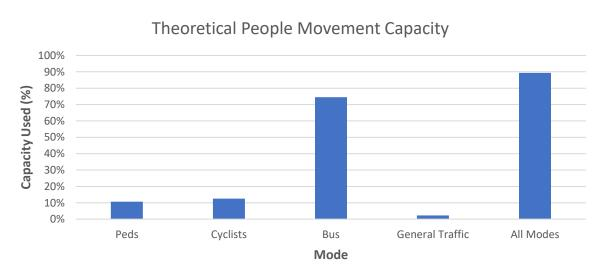
Subject	BusConnects Core Bus Corridors Junction Design Rationale		
Date	May 2022		
Route	Ringsend to City Centre Scheme	Job No/Ref	19.117

## Forbes Street/Sir John Rogerson's Quay

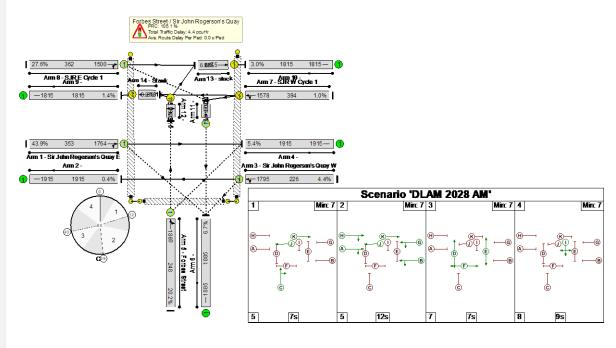


People Movement Calculator – Capacity

Capacity / Delay

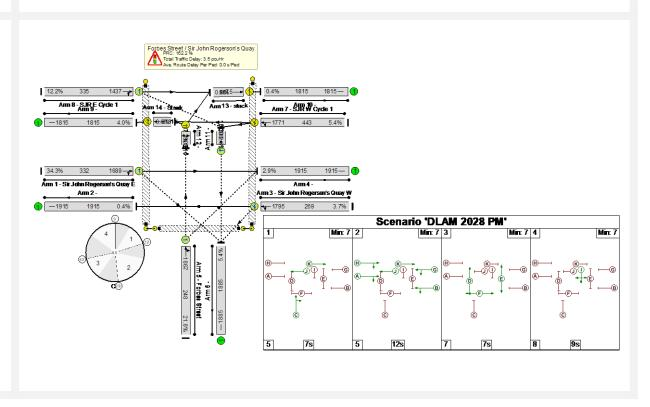


Cycle = 60secs PRC = 105.1% Delay = 5pcuHr



Do Something: 2028: PM

Cycle = 60secs PRC = 162.2% Delay = 4pcuHr



#### Blood Stoney Road/Sir John Rogerson's Quay



#### Summary

Junction is in compliance with the BusConnects Preliminary Design Guidance Booklet with respect to pedestrians, cyclists and buses.

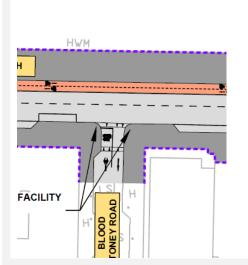
The Junction has become fully signalised junction with new pedestrian crossings and improved cycle infrastructure.

The design rationale is to provide more priority to buses and to improve pedestrian and cyclist safety.

#### **Signal Operation**

A four stage signal operation.

Pedestrian crossings operate in their own stage.



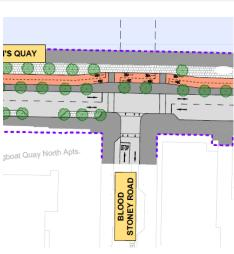
# Improved two-way cycle track on the northside side.

**Change Made** 

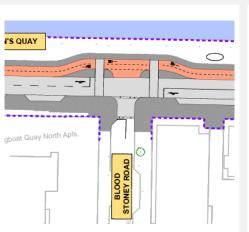
# Existing cycle track too narrow to safely accommodate two-way cycling

**Reason for Change** 

1. Improved cycle facilities



- Fully signalised junction with wrap around pedestrian facilities
  - . Tree landscaping included
- 1. To improve pedestrian crossing priority.
- 2. To ensure segregation between cyclists and pedestrians
- Improved priority for pedestrians across all arms
- Improved visual amenity and character of the campshires



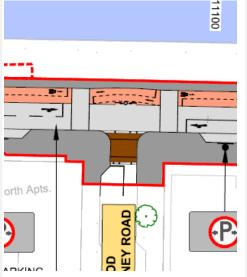
- Pedestrian crossing extended across cycle track
- 2. Landscaping scope reduced
- Access provided for cyclists on the two-way cycle track to and from Blood Stoney Road
- To ensure pedestrian right of way across the cycle tracks
- 2. Taking into consideration separate plans for the Liffey Campshires To ensure the safety of pedestrians
- To improve interconnectivity between radial and orbital cycle infrastructure
- 1. Increased pedestrian intergreen times.
- 2. Removed landscaping and footpath adjacent to the cycle track
- Direct access to the twoway cycle track provided to and from Blood Stoney Road

Subject	BusConnects Core Bus Corridors Junction Design Rationale		
Date	May 2022		
Route	Ringsend to City Centre Scheme	Job No/Ref	19.117

#### Blood Stoney Road/Sir John Rogerson's Quay







# **Change Made**

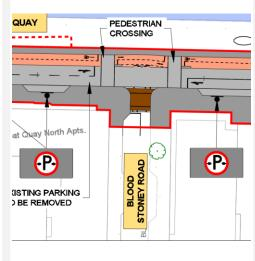
- 1. Cycle track footprint reduced 2. All pedestrian crossings
- widened

#### **Reason for Change**

- 1. To minimise pedestrian crossing lengths
- 2. To improve pedestrian facilities

#### **Impact of Change**

- 1. Reduced impact on the Liffey Campshires and reduced pedestrian intergreen times
- 2. Improved pedestrian facilities



1. None

1. None

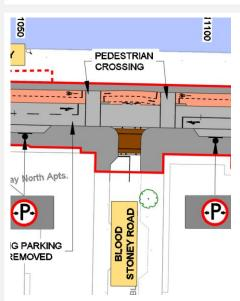
1. None

FINAL DRAFT (WIP)

STAGE B REVIEW

Subject	BusConnects Core Bus Corridors Junction Design Rationale		
Date	May 2022		
Route	Ringsend to City Centre Scheme	Job No/Ref	19.117

#### Blood Stoney Road/Sir John Rogerson's Quay

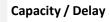


Do Something: 2028: AM

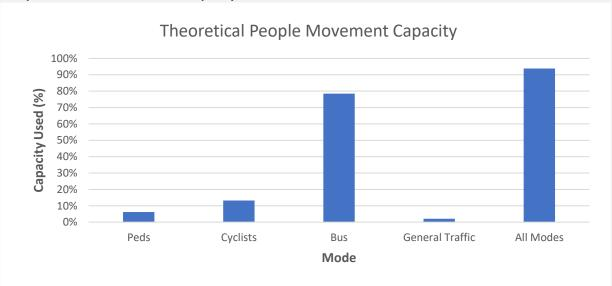
Cycle = 60secs PRC = 498.4% Delay = 1pcuHr

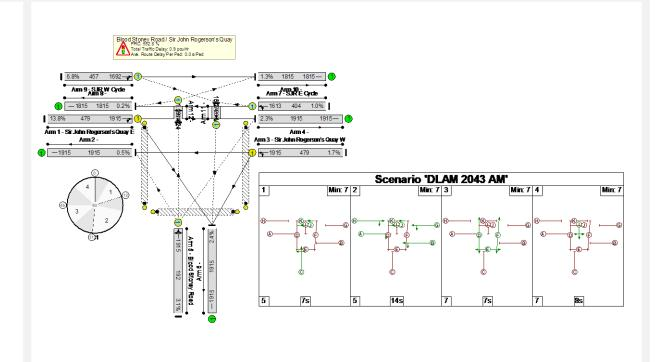
Do Something: 2028: PM

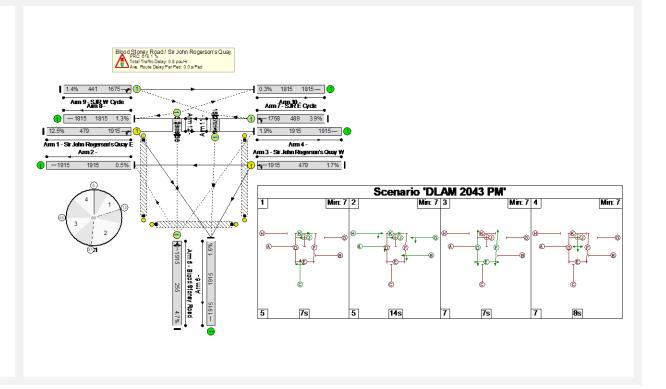
Cycle = 60secs PRC = 713% Delay = 1pcuHr



#### People Movement Calculator – Capacity







#### Dodder PT Bridge



#### Summary

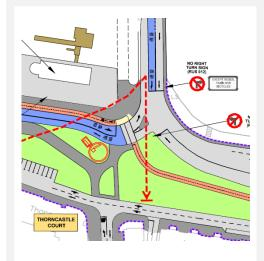
Junction is in compliance with the BusConnects Preliminary Design Guidance Booklet with respect to pedestrians, cyclists and buses.

The future junction is a 3-arm junction formed between link to existing Tom Clarke Bridge and link to proposed Dodder Bridge. The proposed bridge will only be crossed by buses and cycle lanes The design rationale is to provide more priority to buses and to improve pedestrian and cyclist safety.

#### **Signal Operation**

A three stage signal operation.

Toucan and Pedestrian crossings operate in their own stage.



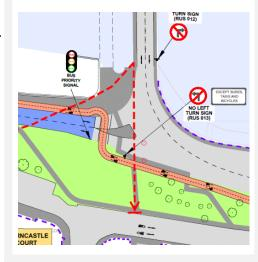
#### **Change Made**

- New public transport road link, and cycle and pedestrian facilities to and from the Dodder PT Bridge.
- 2. Narrowed northbound traffic lane
- 3. Tom Clarke Bridge increased to three lanes
- New cycle track adjacent to the toll road
- 5. Relocation of the Rowing Club

#### **Reason for Change**

- To provide public transport, cycle and pedestrian access to the Dodder PT Bridge
- 2. To reduce the road footprint
- 3. To print a bus lane from the north towards the Dodder PT Bridge
- 4. To accommodate the existing cycle demand in the area
- To accommodate the new link to the Dodder PT bridge

- 1. New signalised junction
- Reduced manoeuvrability for HGV's to Tom Clarke Bridge
- Bridge widened by either replacing existing Tom Clarke Bridge or provision of a new adjacent bridge
- Dedicated cycle infrastructure provision
- 5. Improved public realm area




- Separation of cycle and pedestrian crossing provision
- 2. Priority control at the junction
- Northbound traffic lane width reinstated
- 4. Modified public realm layout
- To minimise the use of shared landing areas
- Reduced control at the junction
- To accommodate required HGV manoeuvrability
- 4. To accommodate pedestrian desire lines
- Improved segregation between cyclists and pedestrians
- 2. Reduced priority for public transport
- 3. Wider road carriageway footprint
- 4. Improved pedestrian connectivity and desire lines accommodated



- 1. Cycle track relocated adjacent to York Road
- Signalised control introduced at the junction
- Modified public realm area
- To improve cycle movements and quality of service
- 2. To improve priority for public transport
- 3. To improve accessibility for cyclists
- 1. Line markings and kerb locations amended.
- Line markings, kerb and island locations amended.
- Reduced accessibility for pedestrians

Dodder	ρТ	D :: al == a	
Dodder	$\mathbf{P}$	Kringe	





#### **Change Made**

- 1. Pedestrian footpath adjacent to cycle track along York Road removed
- 2. Signalised access to the **Rowing Club**

#### **Reason for Change**

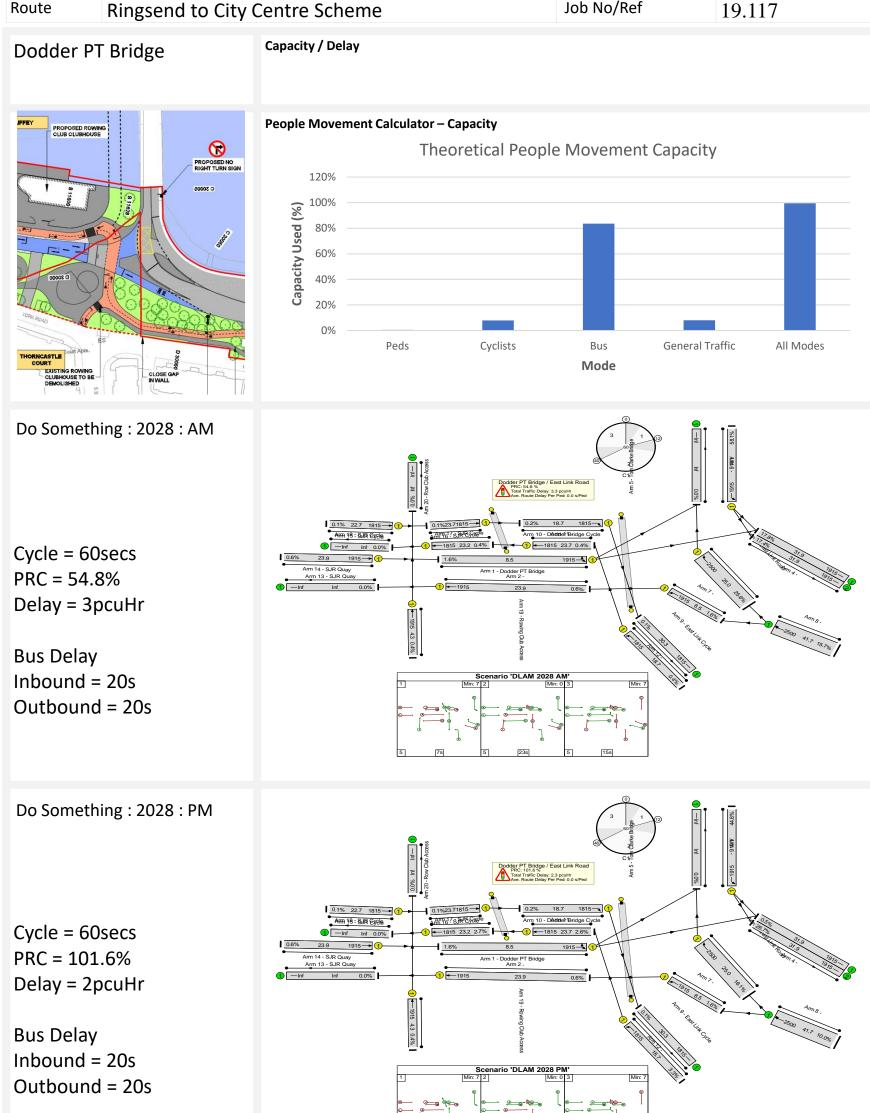
- 1. Connection to existing footpaths on York Road prioritised
- 2. Improved priority for buses

- 1. Reduced pedestrian connectivity and desire lines accommodated
- 2. Better control between

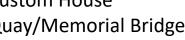


- 1. Pedestrian footpath reinstated adjacent to cycle track along York Road
- 2. Zebra crossings across cycle tracks
- 1. To improve pedestrian facilities and connectivity
- 2. To ensure pedestrian priority across the cycle tracks
- 1. Improved accommodation of pedestrian desire lines
- 2. Improved safety for pedestrians crossing the cycle tracks

Subject	BusConnects Core Bus Corridors Junction Design Rationale		
Date	May 2022		
Route	Ringsend to City Centre Scheme	Job No/Ref	19.117



Custom House
Quay/Memorial Bridge





Junction is in compliance with the BusConnects Preliminary Design Guidance Booklet with respect to pedestrians, cyclists and buses.

Layout of junction updated introducing protected cycle infrastructure and new Bus lane infrastructure in the eastbound and westbound direction and improving approach and egress alignments.

The design rationale is to provide more priority to buses, enable bus priority signalling, and to improve pedestrian and cyclist safety.




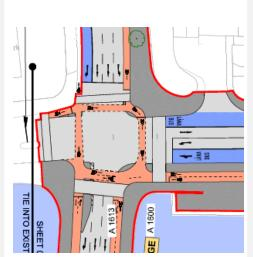
A six stage signal operation.

Pedestrian crossings operate in separate stages.

	Change Made	Reason for Change	Impact of Change
N/A			
N/A			
N/A			

Custom House
Quay/Memorial Bridge





#### **Change Made**

- Inbound lane reconfiguration with bus lane relocated to nearside lane
- Outbound bus lane provided
- Continuous Pedestrian crossings separated from Cycle crossing
- 4. Protected cycle infrastructure
- Physical island provided on Memorial Bridge

#### Reason for Change

- To tie in with lane configurations along the north quays
- 2. To improve bus provision and priority along the north quays
- 3. To remove staggered crossing requirements and provide single crossing stages
- 4. To improve safety and permeability of cyclists through the junction
- 5. To provide a large cycle waiting area and prevent weaving manoeuvres by vehicles through the junction

- Separate staging required due to conflict of movements with ahead buses and left turning vehicles
- 2. Improved bus permeability and priority along the north quays
- 3. Improved pedestrian facilities however increased intergreen time requirements for pedestrian phases
- 4. Improved safety and permeability for cyclists through the junction
- 5. Weaving manoeuvres by vehicles constrained



- Pedestrian crossings widened where possible
- Physical island on Memorial Bridge removed
- Southbound cycle lane through the junction widened
- Northbound cycle lane on Memorial Bridge narrowed
- To improve the crossing capacity and safety of pedestrians
- 2. To accommodate ahead buses from Memorial Road
- 3. To accommodate the high volume of cyclists expected
- Lower volume of cyclists expected to use this cycle lane

- 1. Improved pedestrian crossing facilities
- 2. Improved opportunities for bus routing
- Improved facilities for the high volumes of cyclists expected
- 4. Smaller landing area required for cyclists

Subject	BusConnects Core Bus Corridors Junction Design Rationale		
Date	May 2022		
Route	Ringsend to City Centre Scheme	Job No/Ref	19.117

#### Custom House Quay/Memorial Bridge

#### Capacity / Delay



Do Something: 2028: AM

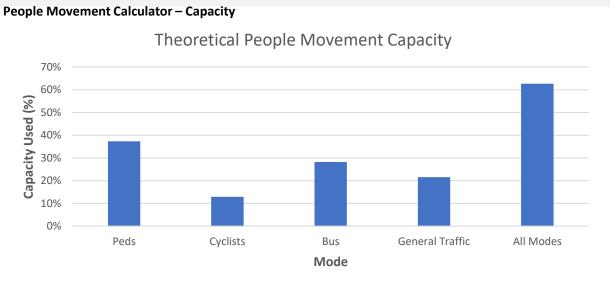
Cycle = 120secs PRC = -32.5% Delay = 73pcuHr

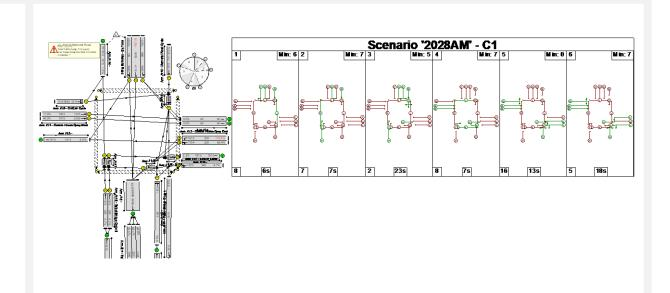
Bus Delay Inbound = 74s Outbound = 17s

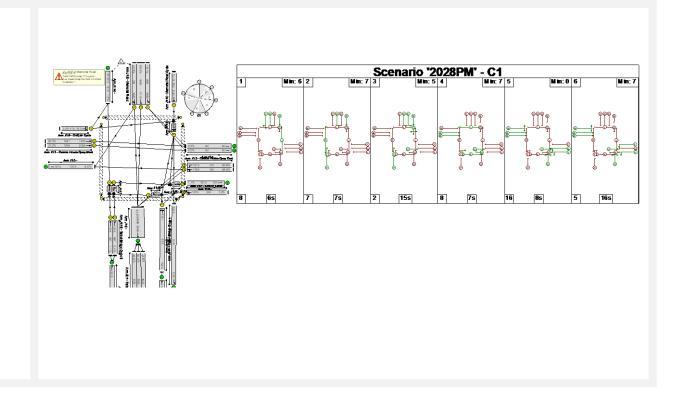
Do Something: 2028: PM

Cycle = 105secs PRC = 0.9% Delay = 28pcuHr

Bus Delay Inbound = 72s Outbound = 15s







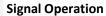
	_	
City Qua	v/Memorial	Bridge



Junction is in compliance with the BusConnects Preliminary Design Guidance Booklet with respect to pedestrians, cyclists and buses.

Layout of junction updated introducing protected cycle infrastructure and new Bus lane infrastructure and improving approach and egress alignments.

The design rationale is to provide more priority to buses, enable bus priority signalling, and to improve pedestrian and cyclist safety.



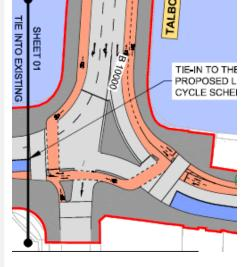
A four stage signal operation.

Pedestrian crossings operate in separate stages.

	Change Made	Reason for Change	Impact of Change
N/A			
N/A			
N/A			

City	/ Ouav	/Memorial	Bridge
CIL	y Quay	/ ivicilioi iai	Diluge





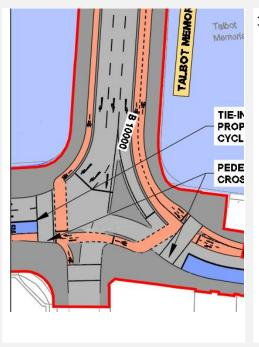
# Change Made 1. Lane reconfiguration

- Lane reconfiguration to restrict access to City
   Quay to one lane
- 2. Bus lane introduced in the inbound direction from City Quay
- Reconfiguration of cycle infrastructure across Moss Street and City Quay

#### **Reason for Change**

- To facilitate an inbound bus lane on City Quay
- 2. To improve bus priority along the south quays.
- 3. To avoid conflict with the contra-flow bus lane

- Reduced capacity to City Quay
- 2. Island reconfiguration required to accommodate contra flow bus lane
- 3. Improved cycle facilities

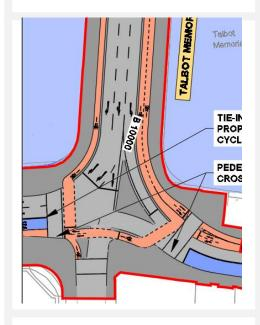


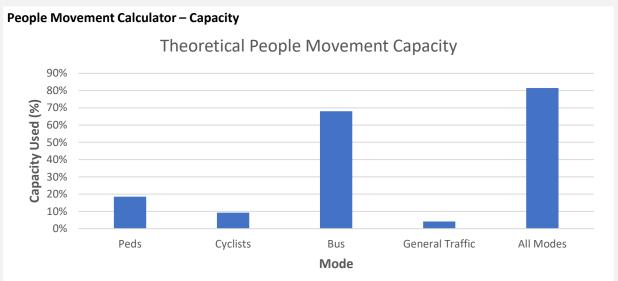
- Memorial Bridge inbound stop lines set forward
   To maximise stacking space and weaving
  - To maximise stacking space and weaving manoeuvres along Memorial Bridge
- Improved operational capacity of the junction and reduced intergreen times.

Subject	BusConnects Core Bus Corridors Junction Design Rationale				
Date	May 2022				
Route	Ringsend to City Centre Scheme	Job No/Ref	19.117		

#### City Quay/Memorial Bridge

#### Capacity / Delay

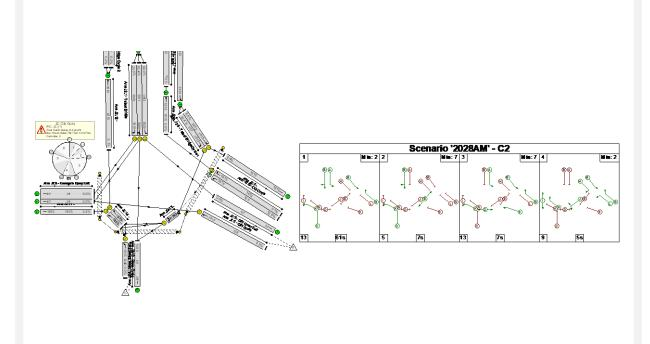




Do Something: 2028: AM

Cycle = 120secs PRC = 32.3% Delay = 8pcuHr

Bus Delay Inbound = 59s Outbound = N/A



Do Something: 2028: PM

Cycle = 105secs PRC = 40% Delay = 10pcuHr

Bus Delay Inbound = 59s Outbound = N/A

