## **Appendix B14** GNI Asset Alterations



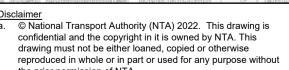


# **BUSCONNECTS DUBLIN CORE BUS CORRIDORS INFRASTRUCTURE WORKS**

# IW WATER ASSET ALTERATIONS. RECORDS AND PROPOSED WORKS.

### DRAWING SERIES NUMBER(S)

BCIDD-ROT-UTL\_IX-0016\_XX\_00-DR-CU-0006 BCIDD-ROT-UTL\_KP-0016\_XX\_00-DR-CU-0006 BCIDD-ROT-UTL UW-0016 XX 00-DR-CU-0001 to 0012



the prior permission of NTA. This drawing is to be used for the design element identified in the titlebox. Other information shown is to be considered indicative only. The drawing is to be read in conjunction with all other relevant design drawings. O.S. data used for plans are printed under © Ordnance Survey

d.

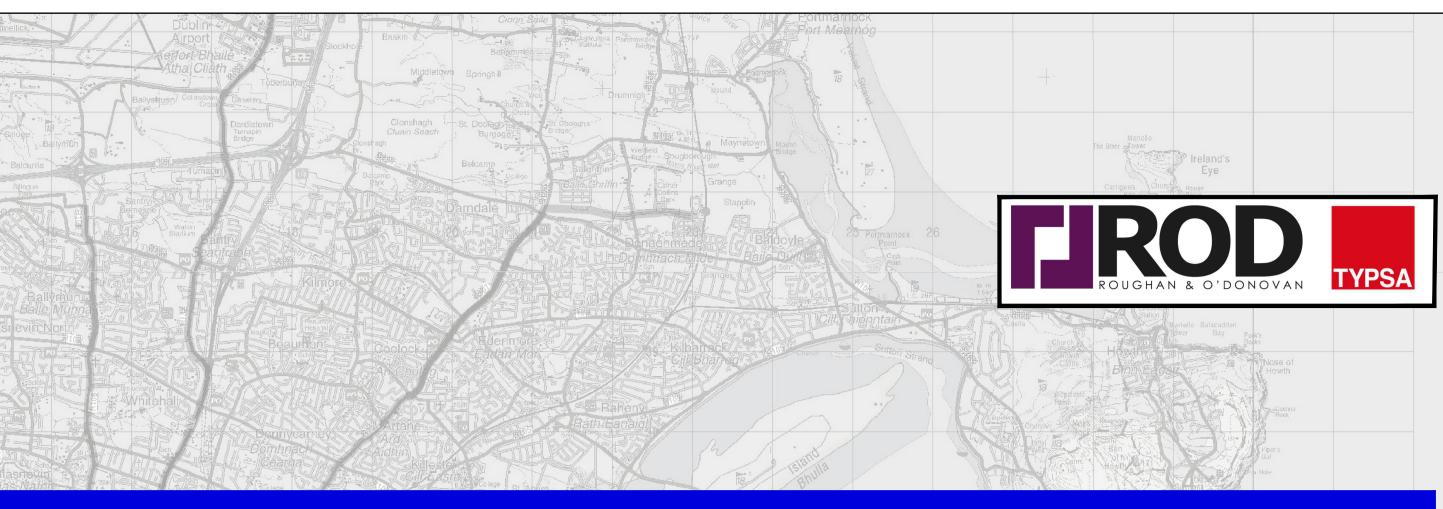
- Ireland Government of Ireland. All rights reserved. Licence Number 2022/OSi NMA 180 National Transport Authority, All elevations are in metres and relate to OSi Geoid Model (OSGM15) Malin Head. All Co-ordinates are in Irish
- Transverse Mercator Grid (ITM) as defined by OSi active local e. GPS station. Information concerning the position of apparatus shown on this drawing is based on drawings supplied by the utility owners and/or the utility works contractor, whilst every care has been taken in the preparation of this drawing, positions should be taken as approximate and are intended for general guidance only and no representation is made by the NTA as to the accuracy, completeness, sufficiency or otherwise of this drawing and the position of the apparatus. The information contained herein does not purport to be comprehensive or final as the apparatus is subject to being altered and/or superceded. Recipients should not rely on this information Any liabilities

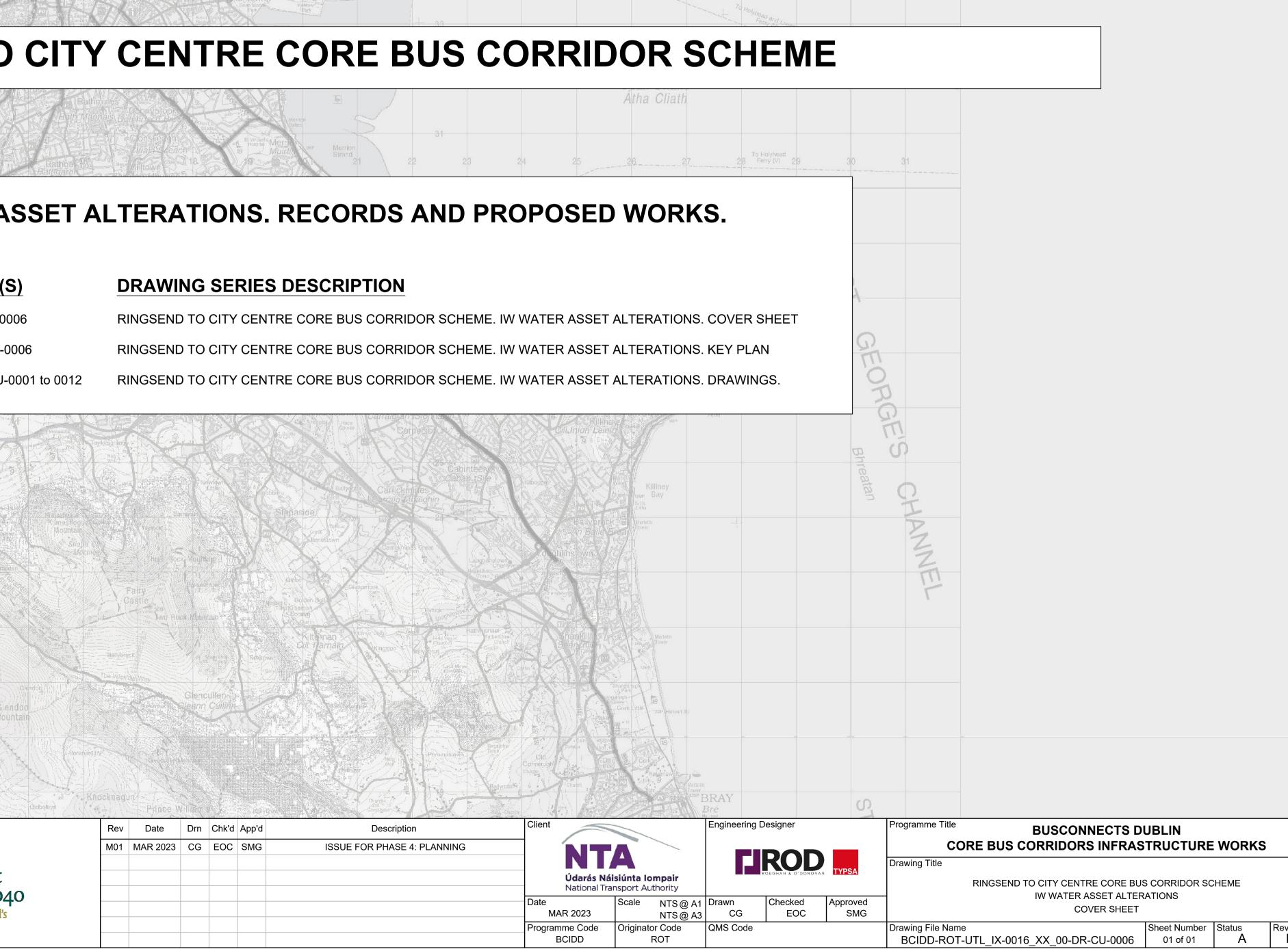
are hereby expressly disclaimed.

The information contained herein has been provided by the NTA but does not purport to be comprehensive or final. Recipients should not rely on the information. Neither the NTA nor any of its directors, officers, employees, agents, stakeholders or advisers make any representation or warranty as to, or accept any liability or responsibility in relation to, the adequacy, accuracy, reasonableness or completeness of the information provided as part of this document or any matter on which the information is based (including but not limited to loss or damage arising as a result of reliance by recipients on the information or any part of it). Any liabilities are hereby expressly disclaimed.

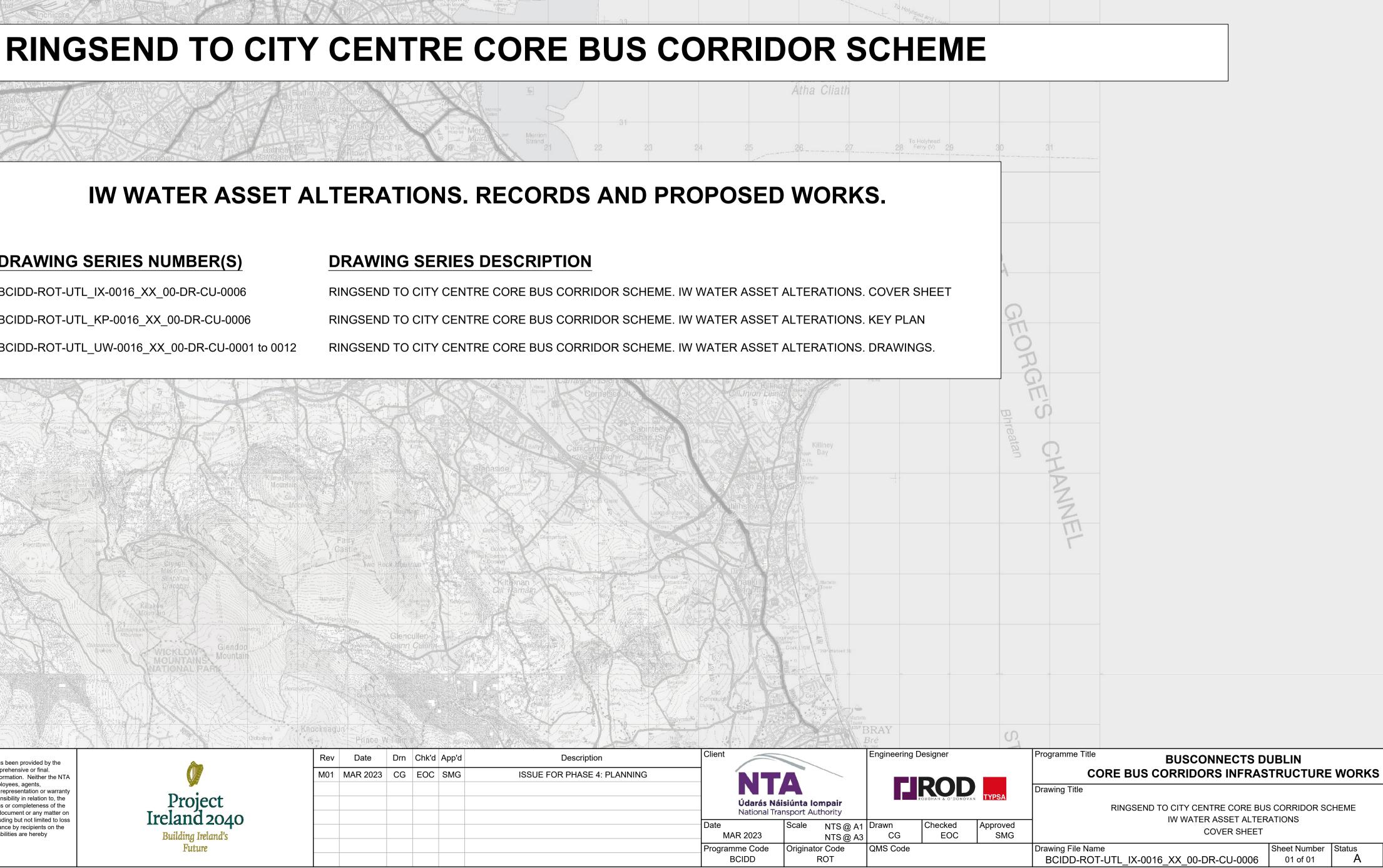


000400





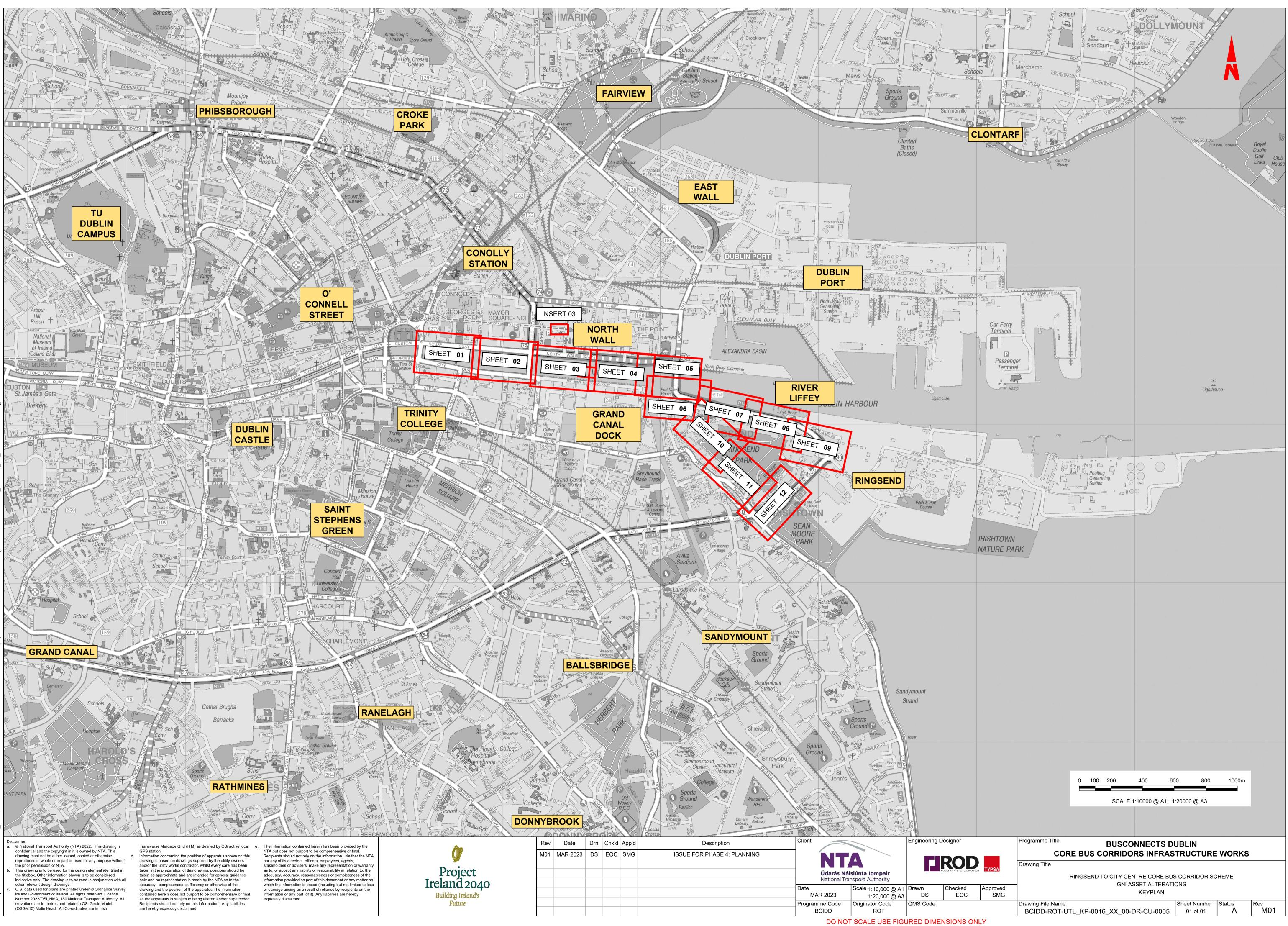
Bathmines Chiefe And C		Átha Cliath	
At the Left of Consker dia Sec. Cluaite Gaach Rathoant B. Rathoant	Merrion Strand 21 22	23 24 25 <u>26 27 28 To Halyh</u>	ead /) 29

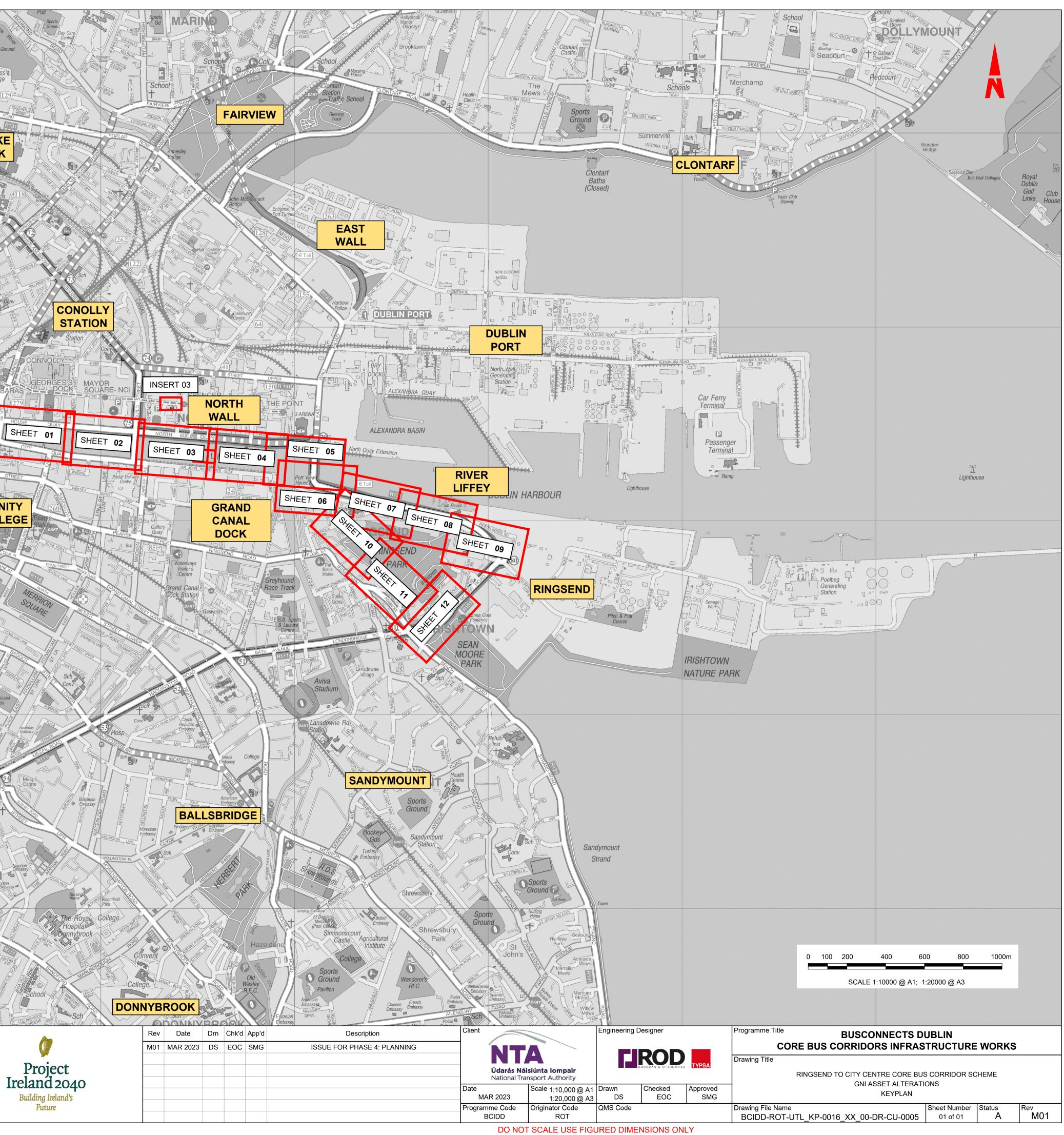


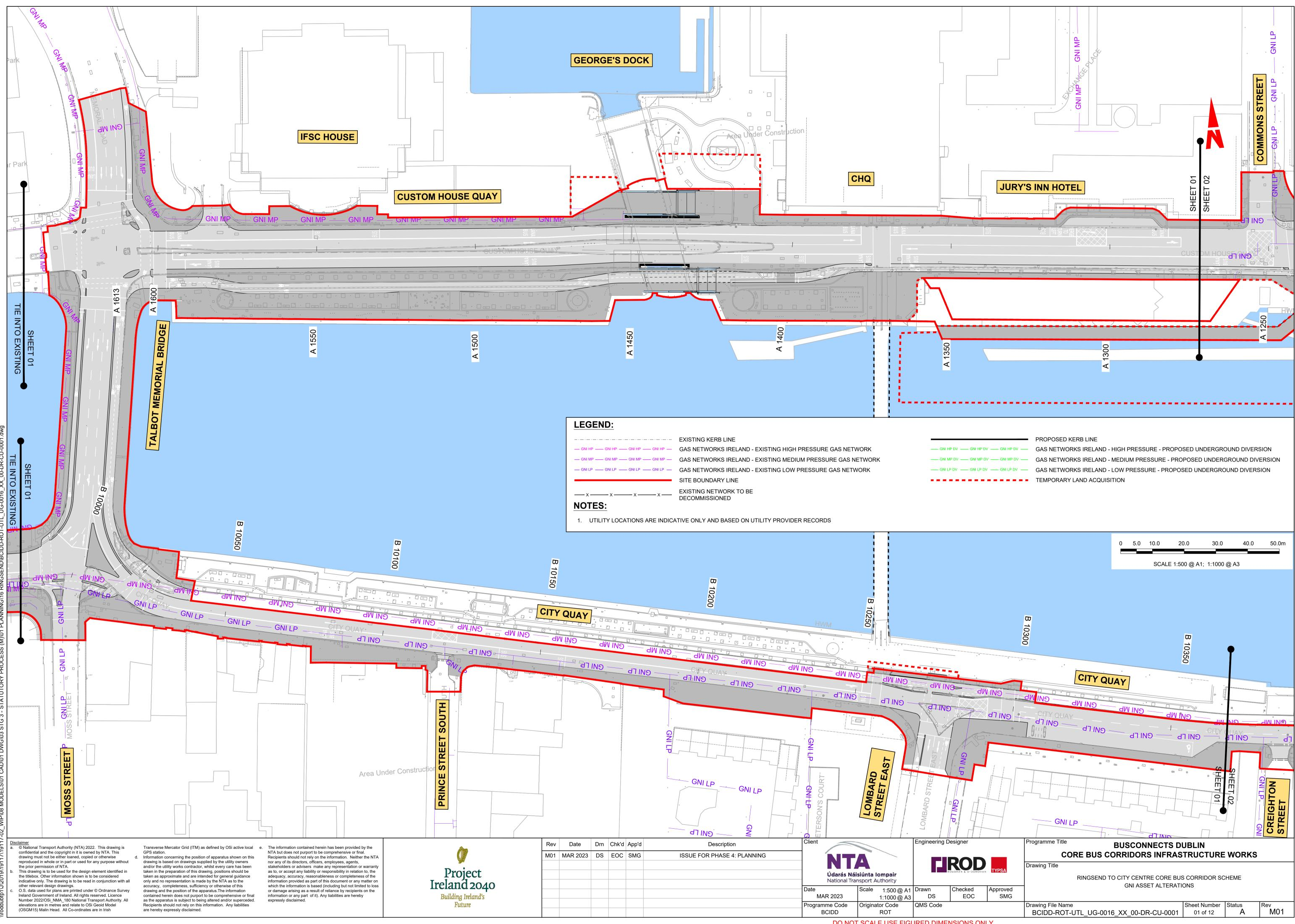
	Rev	Date	Drn	Chk'd	App'd	Description	Client		Engineering D	esigner		
	M01	MAR 2023	CG	EOC	SMG	ISSUE FOR PHASE 4: PLANNING	NT					
et e								<b>isiúnta lompair</b> nsport Authority	ROUGHAN & O'DONOVAN			
040 nd's							Date MAR 2023	Scale NTS@A1 NTS@A3		Checked EOC		
							Programme Code BCIDD	Originator Code ROT	QMS Code	•		

DO NOT SCALE USE FIGURED DIMENSIONS ONLY

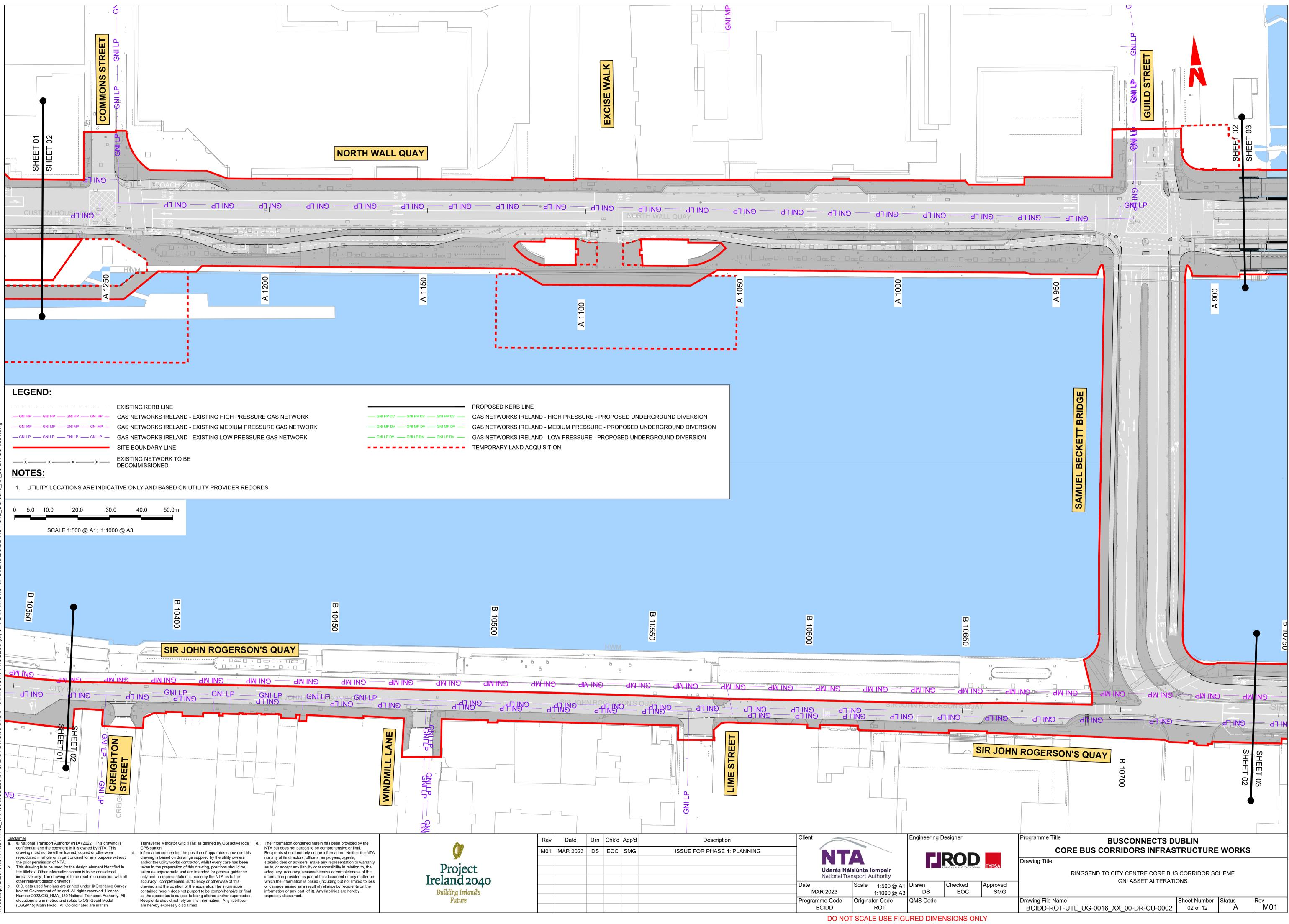
M01

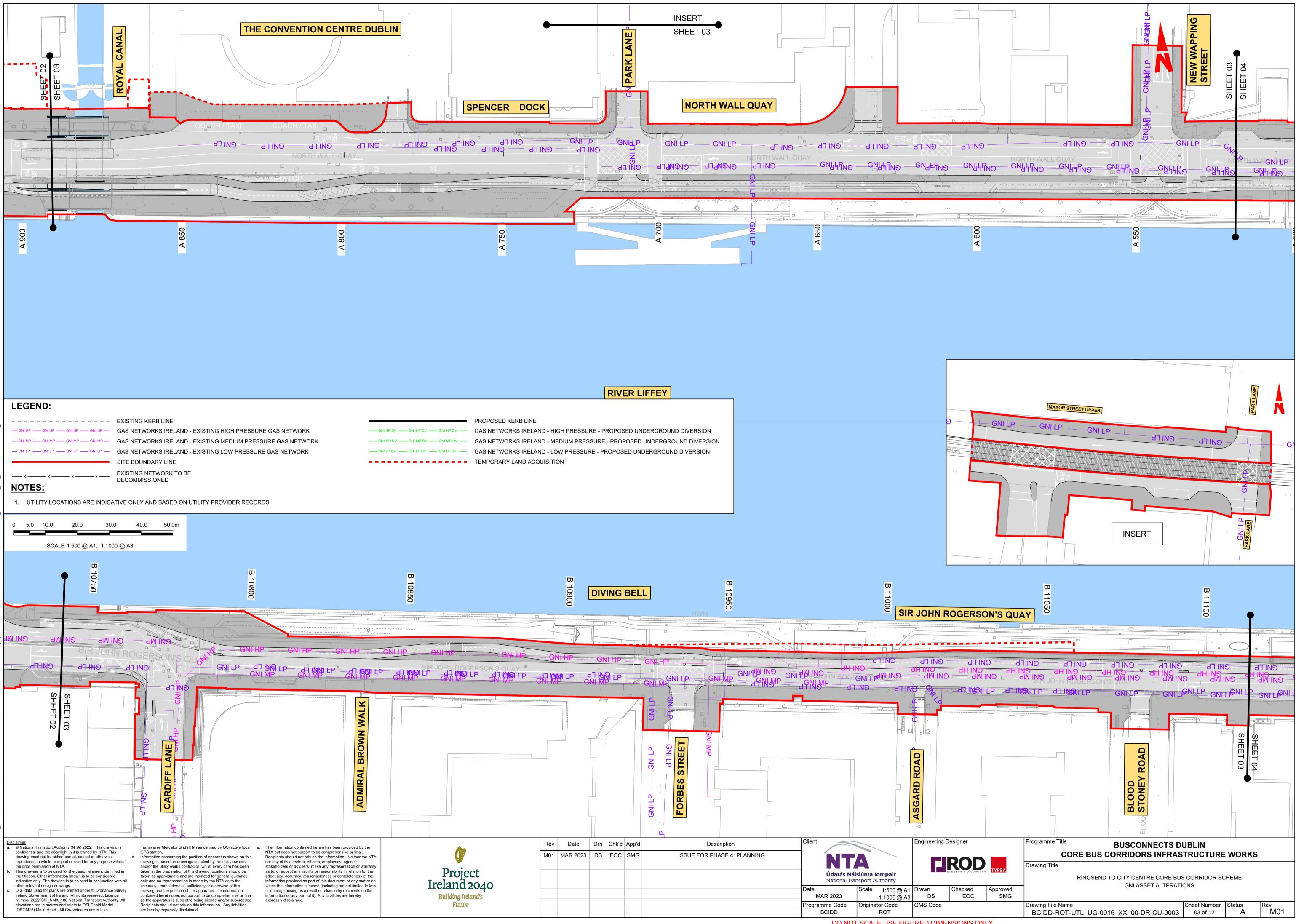


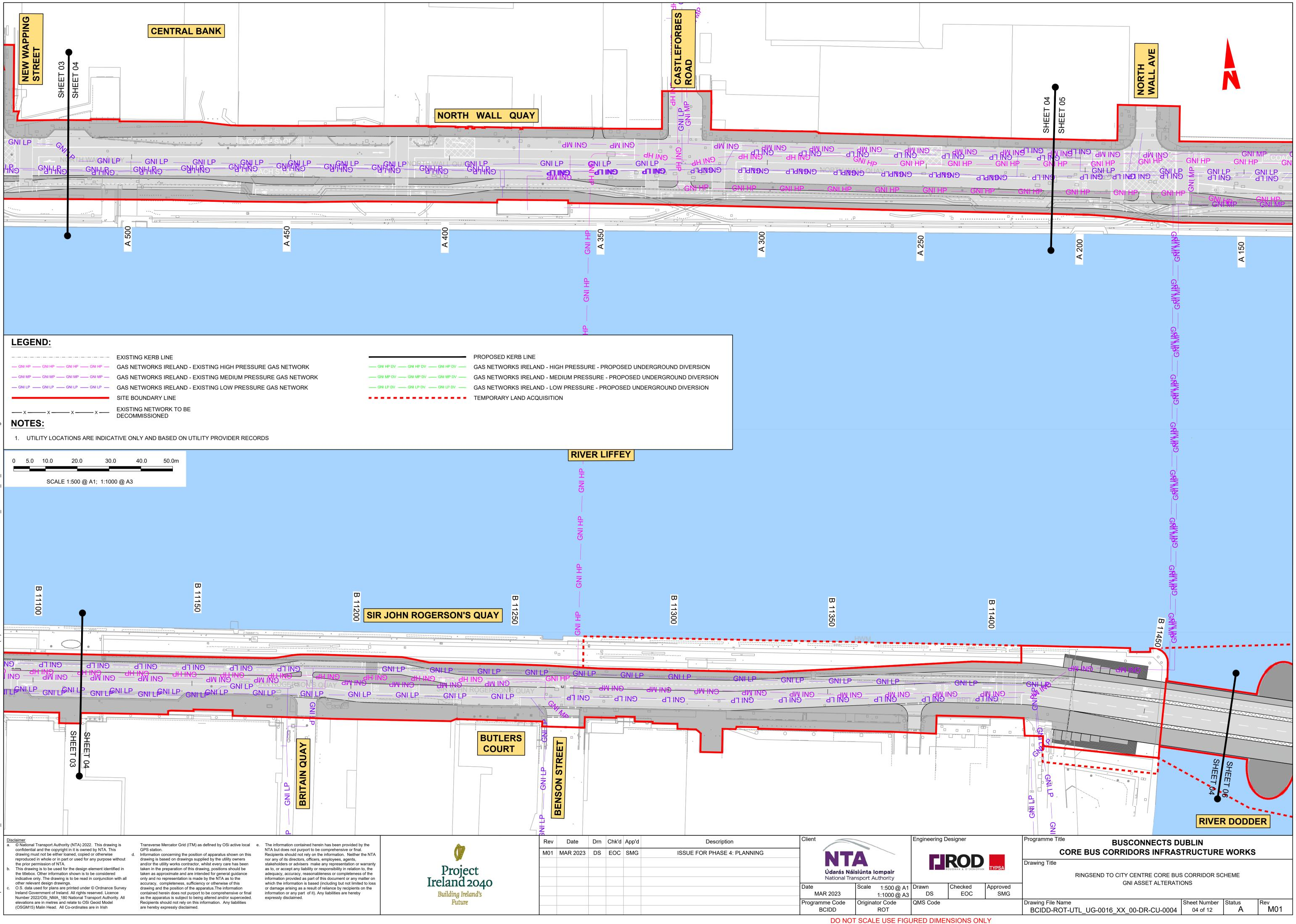




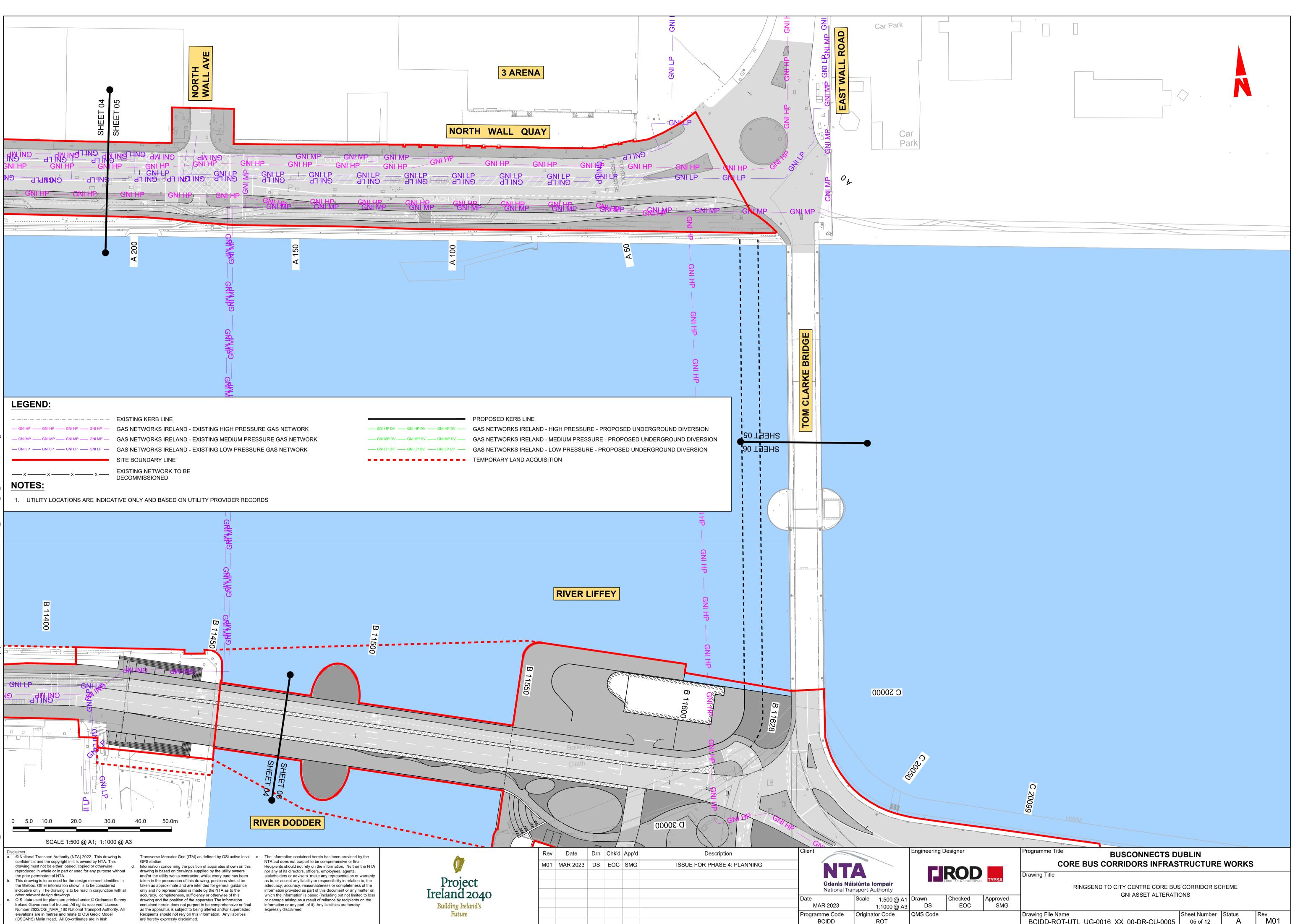
DO NOT SCALE USE FIGURED DIMENSIONS ONLY



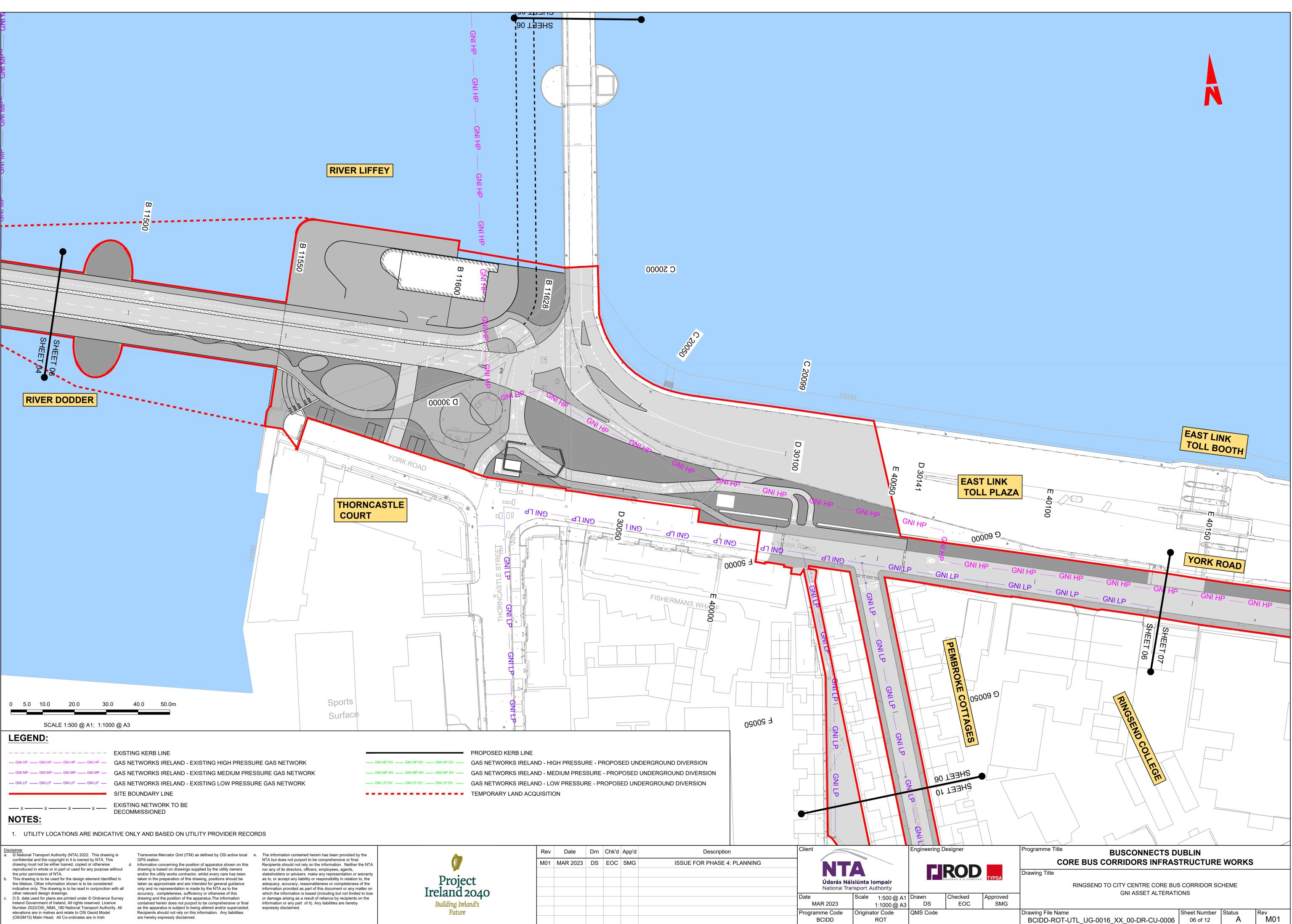


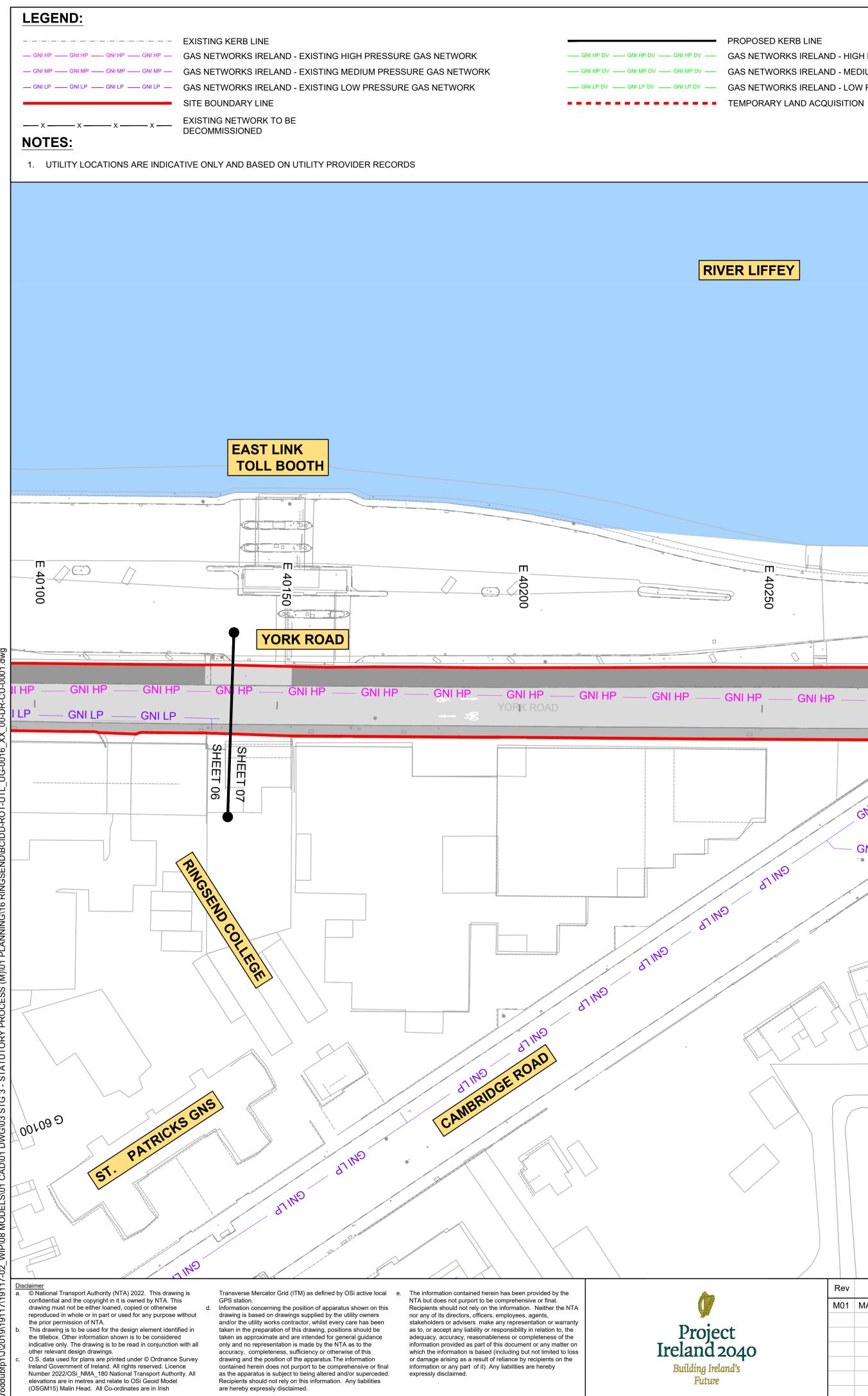


Rev     Date     Drn     Chk'd     App'd     Description									Engineering Designer				
M01	MAR 2023	DS	EOC	SMG	ISSUE FOR PHASE 4: PLANNING	_	NTA				ROE		
						_	Údarás Náis National Trar			R	OUGHAN & O'DONG		
						Date MA	R 2023	Scale	1:500 @ A1 1:1000 @ A3		Checked EOC		
						-	me Code CIDD	Origina	tor Code ROT	QMS Code			
							DO NOT	SCAL	E USE FIGL	JRED DIME	<b>NSIONS</b> C		



_	Programme Title BUSCONNECTS D CORE BUS CORRIDORS INFRAS	-	WORKS							
TYPSA	Drawing Title									
 	RINGSEND TO CITY CENTRE CORE BUS CORRIDOR SCHEME									
Approved SMG	GNI ASSET ALTERATIONS									
	Drawing File Name BCIDD-ROT-UTL_UG-0016_XX_00-DR-CU-0005	Sheet Number 05 of 12	Status A	Rev M01						





	•						0									<b>U</b>
*				C	,	GNI H	P	GNI HP —	GNI HP	GNI HP	PIG	EON H	OUSE	ROAD	GNI HP —	— GNI HP
li HP —	— GNI H	Ρ —	— GNI HI				<b>P</b> ADI	- GNI LP - GNLP -	GNI LP GNI LP	GNI LP						— GNI LP —— GNI LF
	and the second sec		GNILP	du			AMBRIDG									
dTIN'	9		GNI LP			- GNI		— GNI LP	GNI LP	—— GŅI LP	• 	GNI LP	G	NI LP —	– GNI LP	GNI L
		Rev M01	Date MAR 2023		Chk'd EOC	App'd			Description R PHASE 4: PLAN		Client				Engineering	Designer
											_	Údarás N	áisiúnta I	lompair		
40											Date M/	National Tr	ansport A	1:500 @ A1 1:1000 @ A3		Checked EOC
											Program E	nme Code 3CIDD		ator Code ROT	QMS Code	-
												DO NC	T SCAL	E USE FIG	URED DIME	ENSIONS ON

### **RIVER LIFFEY**

Ē

PROPOSED KERB LINE 

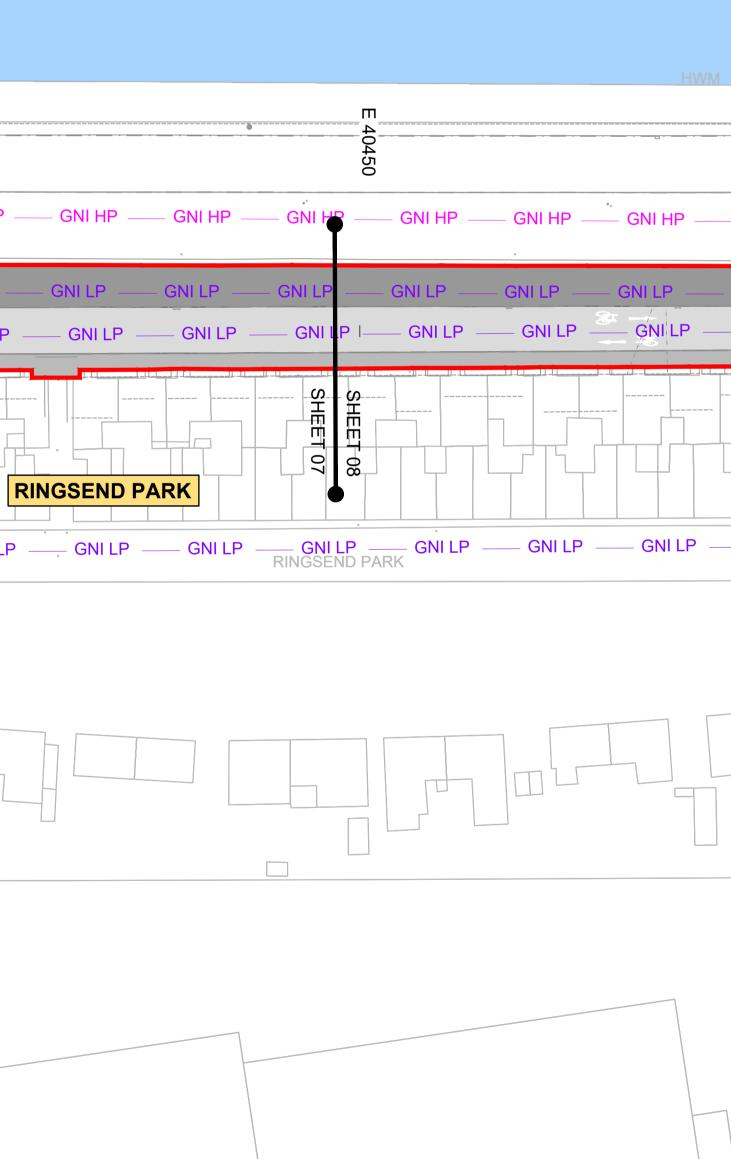
05	5.0 10	0.0 2	0.0 3	30.0	40.0	50.0m
	_	SCALE 1:5	00 @ A1; 1:1	1000 @ A3		

)35(

EAST LINK ROAD

400

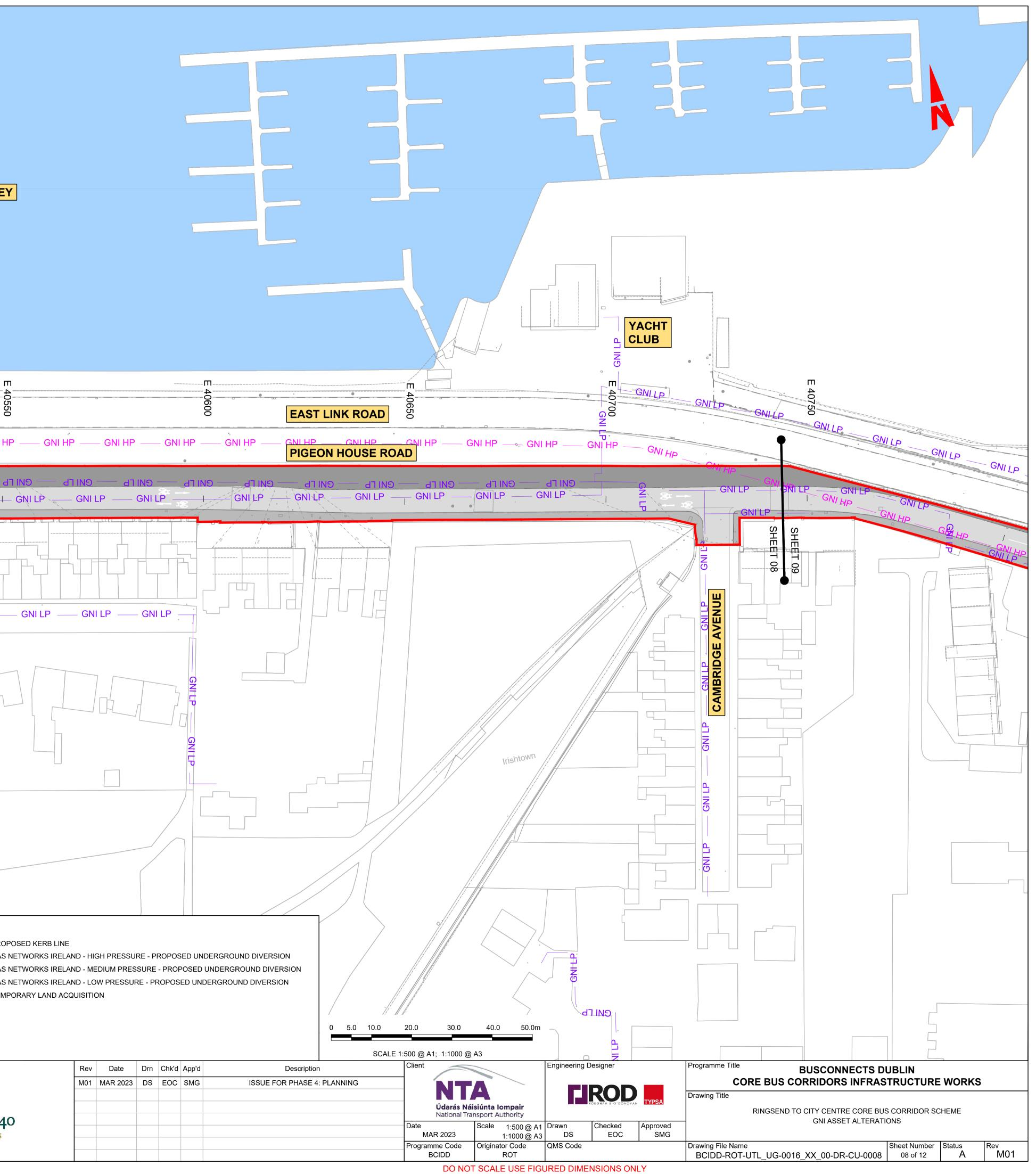


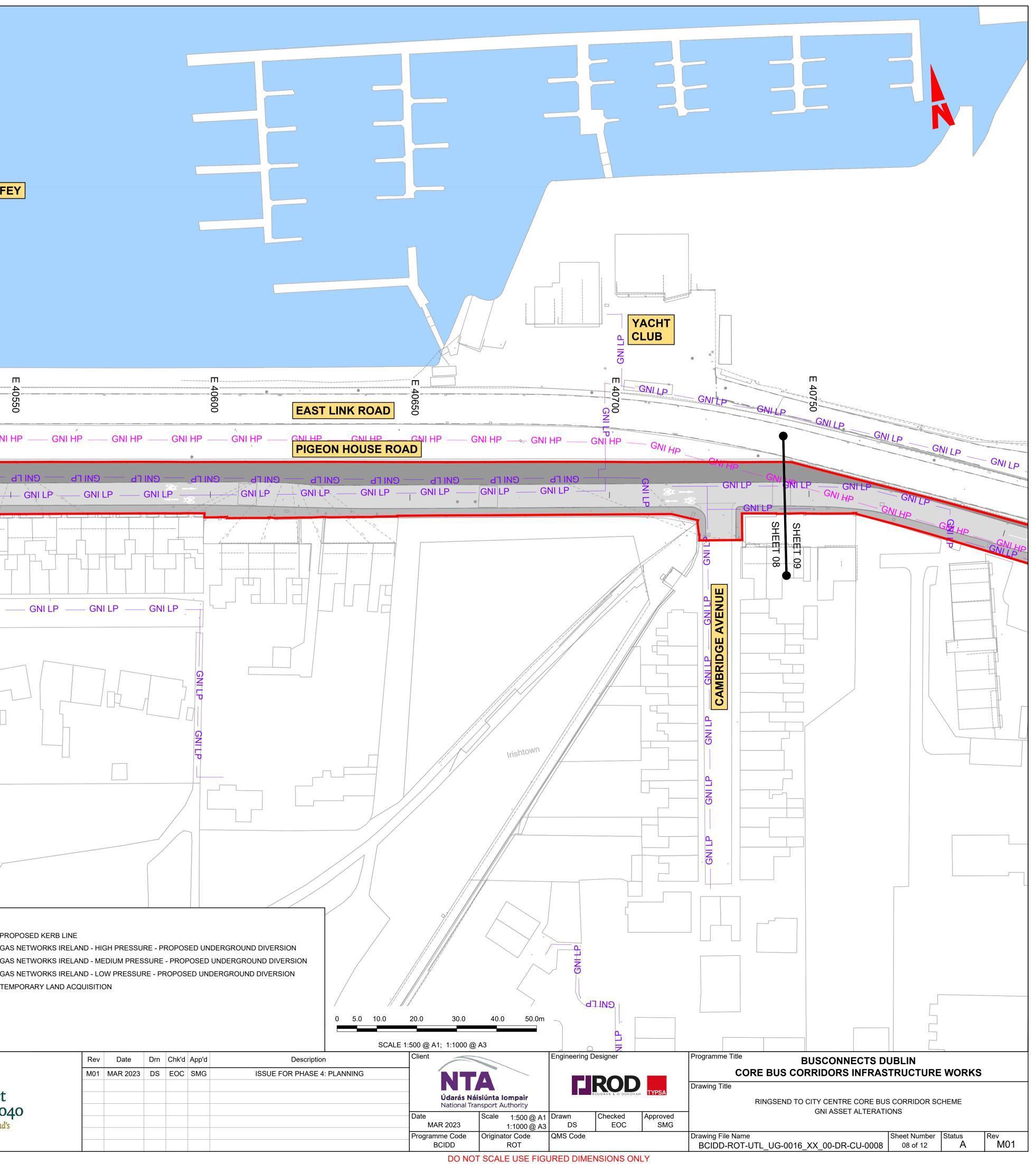


Programme Title **BUSCONNECTS DUBLIN** CORE BUS CORRIDORS INFRASTRUCTURE WORKS Drawing Title TYPSA RINGSEND TO CITY CENTRE CORE BUS CORRIDOR SCHEME GNI ASSET ALTERATIONS Approved SMG Sheet Number Status Drawing File Name Rev M01 BCIDD-ROT-UTL\_UG-0016\_XX\_00-DR-CU-0007 07 of 12 Α NLY

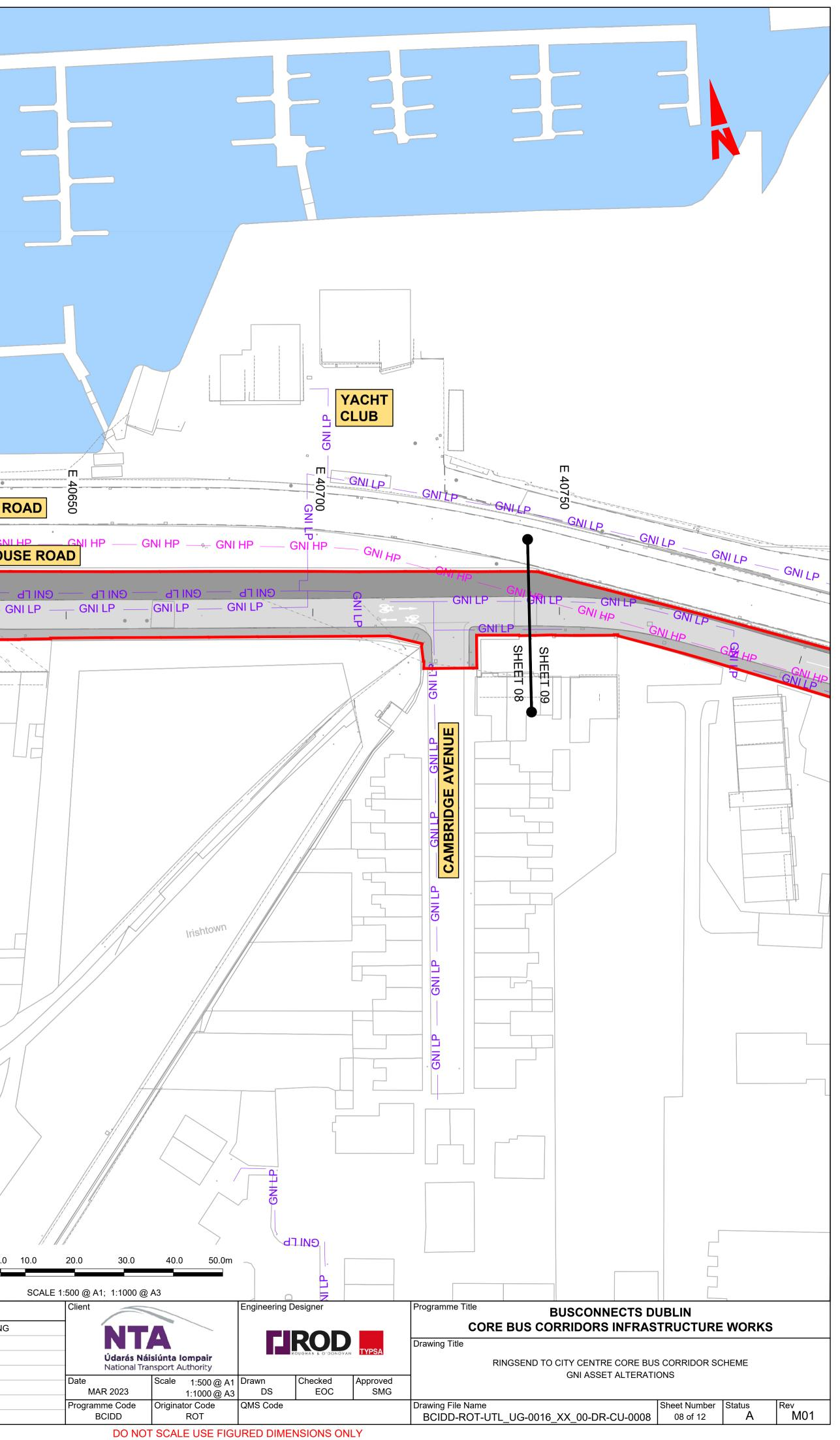
				H	WM	
	E 40400	•	E 40450		E 40500	
		II HP —— GNI HP	GNI HP G	SNI HP —— GNI HP	GNI HP G	NI HP — GNI HP — GN
	.P GNI LP GNI II LP GNI LP GI			NI LP — GNI LP – GNI LP — GNI LP		
B		SHEET OR				
	NI LP GNI LP G	GNI LP GNI LP RINGSEND	PARK GNI LP	GNI LP —— GNI LP	GNI LF	P —— GNI LP —— GNI LP
	LEGEND:         - GNI HP       GNI HP         - GNI HP       GNI HP         - GNI MP       GNI MP         - GNI LP       GNI LP         - X       X         NOTES:       1.         1.       UTILITY LOCATIONS ARE I	GAS NETWORKS GAS NETWORKS GAS NETWORKS GAS NETWORKS GAS NETWORKS SITE BOUNDARY EXISTING NETWO DECOMMISSIONE	IRELAND - EXISTING HIGH IRELAND - EXISTING MED IRELAND - EXISTING LOW LINE DRK TO BE ED	I PRESSURE GAS NETWOR IUM PRESSURE GAS NETW PRESSURE GAS NETWOR	ORK —	PI GNI HP DV — GNI HP DV — GNI HP DV — G, GNI MP DV — GNI MP DV — G, GNI LP DV — GNI LP DV — GNI LP DV — G, TI
	<ul> <li><u>Disclaimer</u></li> <li>a. © National Transport Authority (NTA) 2022. T confidential and the copyright in it is owned by drawing must not be either loaned, copied or or reproduced in whole or in part or used for any the prior permission of NTA.</li> <li>b. This drawing is to be used for the design elem the titlebox. Other information shown is to be indicative only. The drawing is to be read in co other relevant design drawings.</li> <li>c. O.S. data used for plans are printed under © 0 Ireland Government of Ireland. All rights reser Number 2022/OSi_NMA_180 National Transp elevations are in metres and relate to OSi Gee (OSGM15) Malin Head. All Co-ordinates are in</li> </ul>	/ NTA. This     GPS station.       otherwise     d.     Information of drawing is ba and/or the ut taken in the p taken as app onjunction with all       Ordnance Survey     drawing and ved. Licence     only and no n accuracy, or drawing and contained he sont Authority. All	Mercator Grid (ITM) as defined by OSi an oncerning the position of apparatus sho used on drawings supplied by the utility of preparation of this drawing, positions sho roximate and are intended for general gepresentation is made by the NTA as to mpleteness, sufficiency or otherwise of the position of the apparatus. The inform rein does not purport to be comprehens atus is subject to being altered and/or su nould not rely on this information. Any li- kpressly disclaimed.	NTA but does not purper with on this Recipients should not re owners nor any of its directors, has been stakeholders or adviser ould be as to, or accept any lial uidance adequacy, accuracy, re o the information provided as this which the information is hation or damage arising as a ive or final information or any part uperceded. expressly disclaimed.	hed herein has been provided by the ort to be comprehensive or final. ely on the information. Neither the NTA officers, employees, agents, rs make any representation or warranty oility or responsibility in relation to, the assonableness or completeness of the s part of this document or any matter on s based (including but not limited to loss result of reliance by recipients on the of it). Any liabilities are hereby	Project

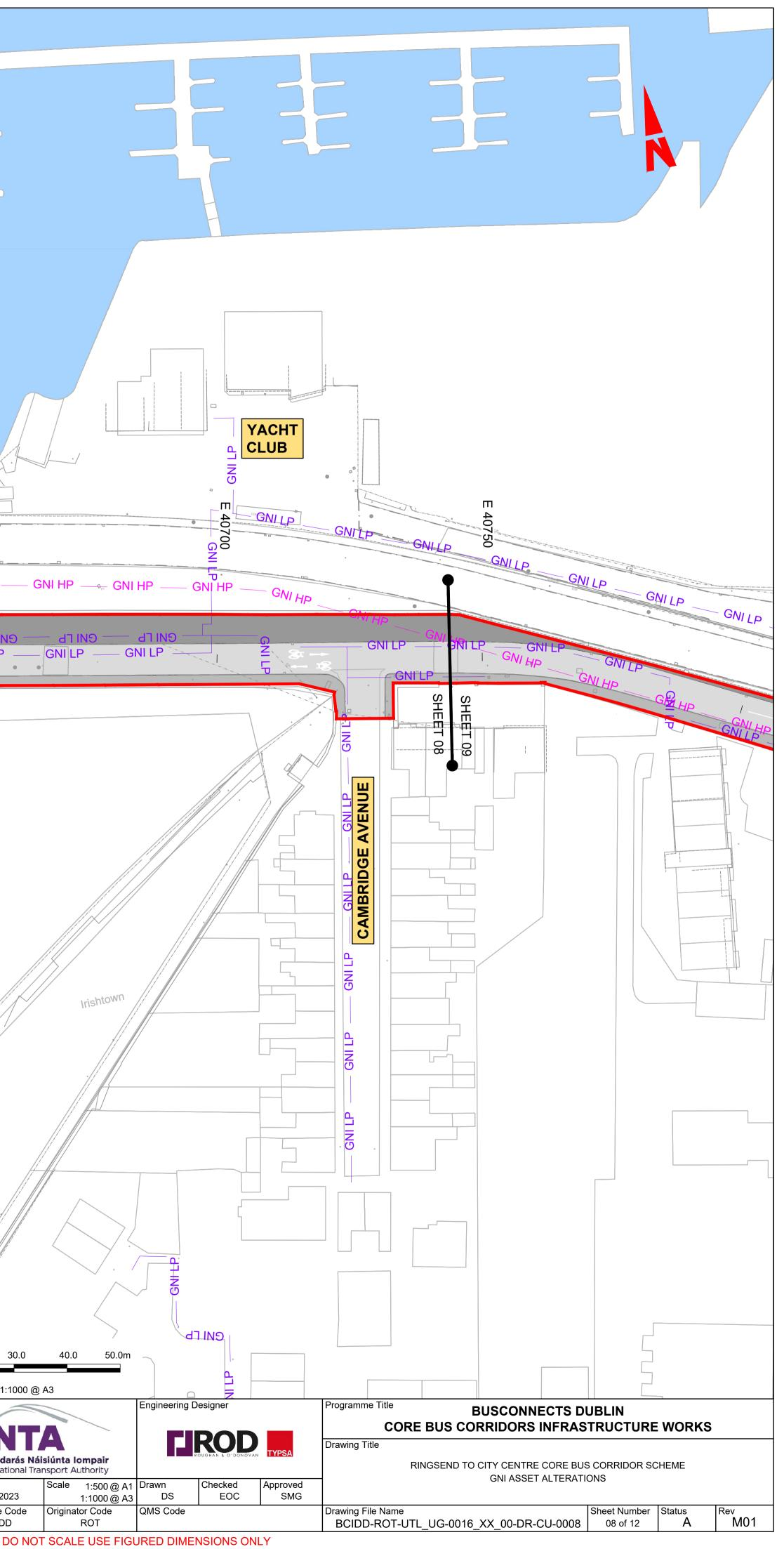
**RIVER LIFFEY** 

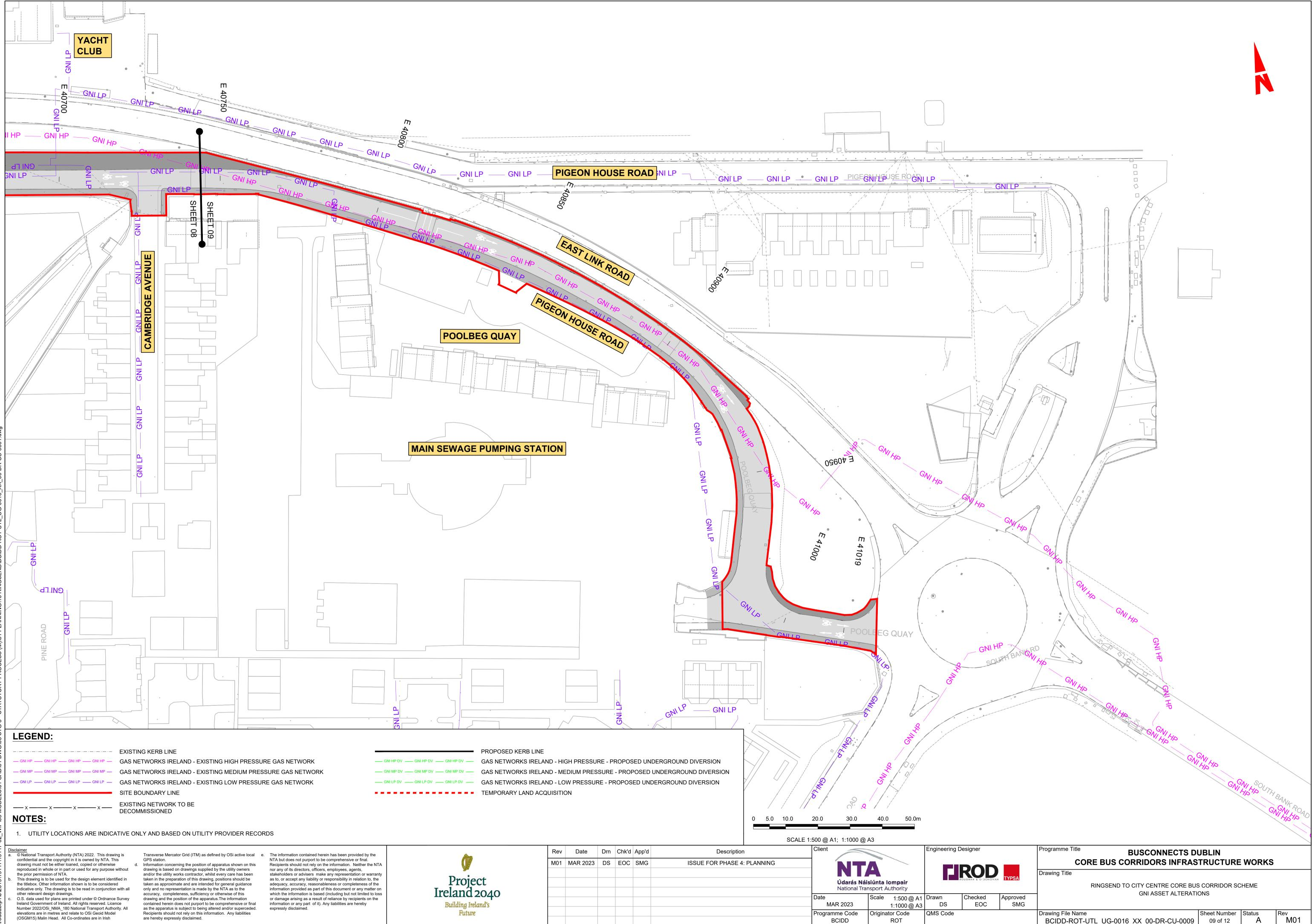




GAS NETWORKS IRELAND - HIGH PRESSURE - PROPOSED UNDERGROUND DIVERSION GAS NETWORKS IRELAND - MEDIUM PRESSURE - PROPOSED UNDERGROUND DIVERSION GAS NETWORKS IRELAND - LOW PRESSURE - PROPOSED UNDERGROUND DIVERSION







are hereby expressly disclaimed.

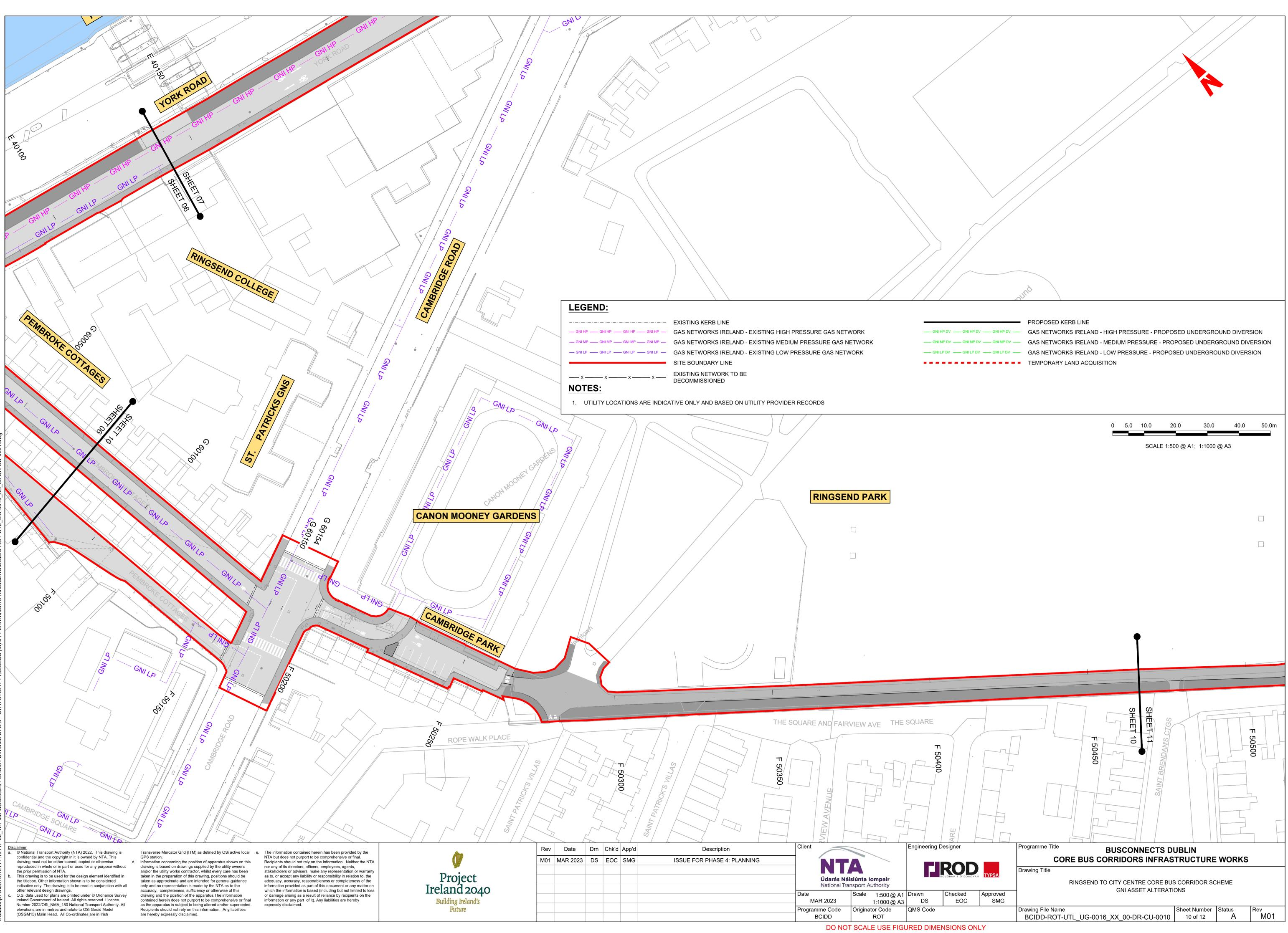
	Rev	Date	Drn	Chk'd	App'd	Descriptior	1	Client			Engineering D	esigner	
	M01	MAR 2023	DS	EOC	SMG	ISSUE FOR PHASE 4	: PLANNING	ŃT/	Δ		Г	ROD	
940						<b>Údarás Náisiúnta Iompair</b> National Transport Authority			ROUGHAN & O'DONOVAN				
40 's								Date MAR 2023	Scale	1:500 @ A1 1:1000 @ A3	Drawn DS	Checked EOC	Appr
								Programme Code BCIDD	Origina	tor Code ROT	QMS Code		
	•							DO NOT	SCAL	E USE FIGL	JRED DIME	NSIONS ON	LY



BCIDD-ROT-UTL\_UG-0016\_XX\_00-DR-CU-0009 |

09 of 12

Α



Rev	Date	Drn	Chk'd	App'd	Description	Cilent				Engineering D	esigner
M01	MAR 2023	DS	EOC	SMG	ISSUE FOR PHASE 4: PLANNING	-	<b>NT</b>	A			ROD
						-	Údarás Náis National Trar			R	CUGHAN & O'DONOVAN
						Date MA	AR 2023	Scale	1:500 @ A1 1:1000 @ A3	Drawn DS	Checked EOC
						-	nme Code 3CIDD	-	or Code ROT	QMS Code	<u>.</u>

