### **Appendix B6** Pavement Treatment Plans



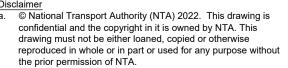


# **BUSCONNECTS DUBLIN CORE BUS CORRIDORS INFRASTRUCTURE WO**

## **RINGSEND TO CITY CENTRE CORE BUS CORRIDOR SCHEM**

#### **DRAWING SERIES NUMBER(S)**

BCIDD-ROT-PAV\_IX-0016\_XX\_00-DR-CR-001 BCIDD-ROT-PAV\_KP-0016\_XX\_00-DR-CR-0001 BCIDD-ROT-PAV\_PV-0016\_XX\_00-DR-CR-0001 to 0012



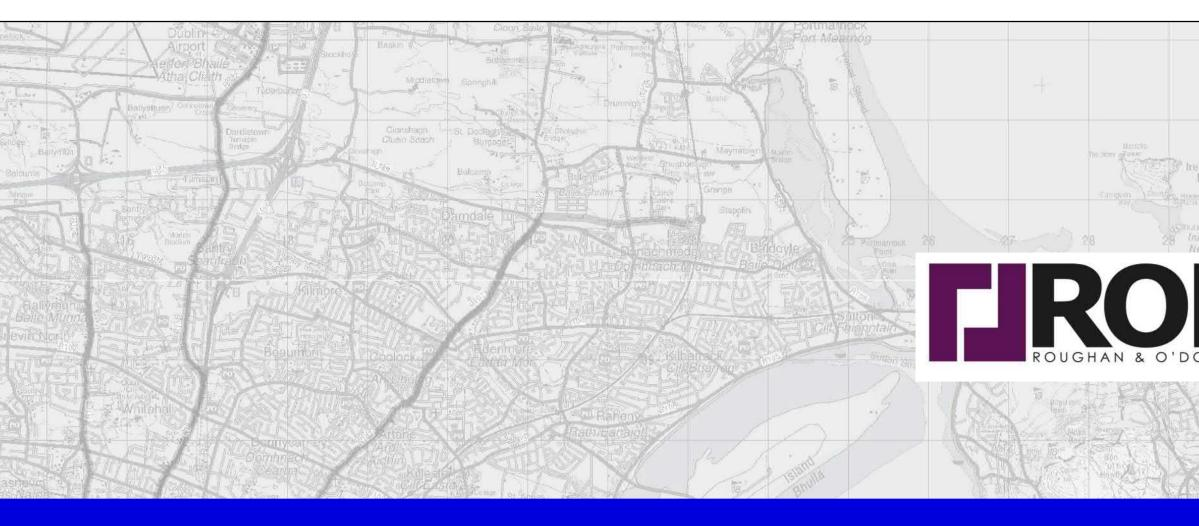
- This drawing is to be used for the design element identified in the titlebox. Other information shown is to be considered indicative only. The drawing is to be read in conjunction with all other relevant design drawings.
- O.S. data used for plans are printed under © Ordnance Survey Ireland Government of Ireland. All rights reserved. Licence Number 2022/OSi\_NMA\_180 National Transport Authority. All elevations are in metres and relate to OSi Geoid Model (OSGM15) Malin Head. All Co-ordinates are in Irish
- GPS station. d. Information concerning the position of apparatus shown on this drawing is based on drawings supplied by the utility owners and/or the utility works contractor, whilst every care has been taken in the preparation of this drawing, positions should be taken as approximate and are intended for general guidance only and no representation is made by the NTA as to the accuracy, completeness, sufficiency or otherwise of this drawing and the position of the apparatus. The information contained herein does not purport to be comprehensive or final as the apparatus is subject to being altered and/or superceded. Recipients should not rely on this information. Any liabilities are hereby expressly disclaimed.

Transverse Mercator Grid (ITM) as defined by OSi active local e.

NTA but does not purport to be comprehensive or final. Recipients should not rely on the information. Neither the NTA nor any of its directors, officers, employees, agents, stakeholders or advisers make any representation or warranty as to, or accept any liability or responsibility in relation to, the adequacy, accuracy, reasonableness or completeness of the information provided as part of this document or any matter on which the information is based (including but not limited to loss or damage arising as a result of reliance by recipients on the information or any part of it). Any liabilities are hereby expressly disclaimed.

The information contained herein has been provided by the

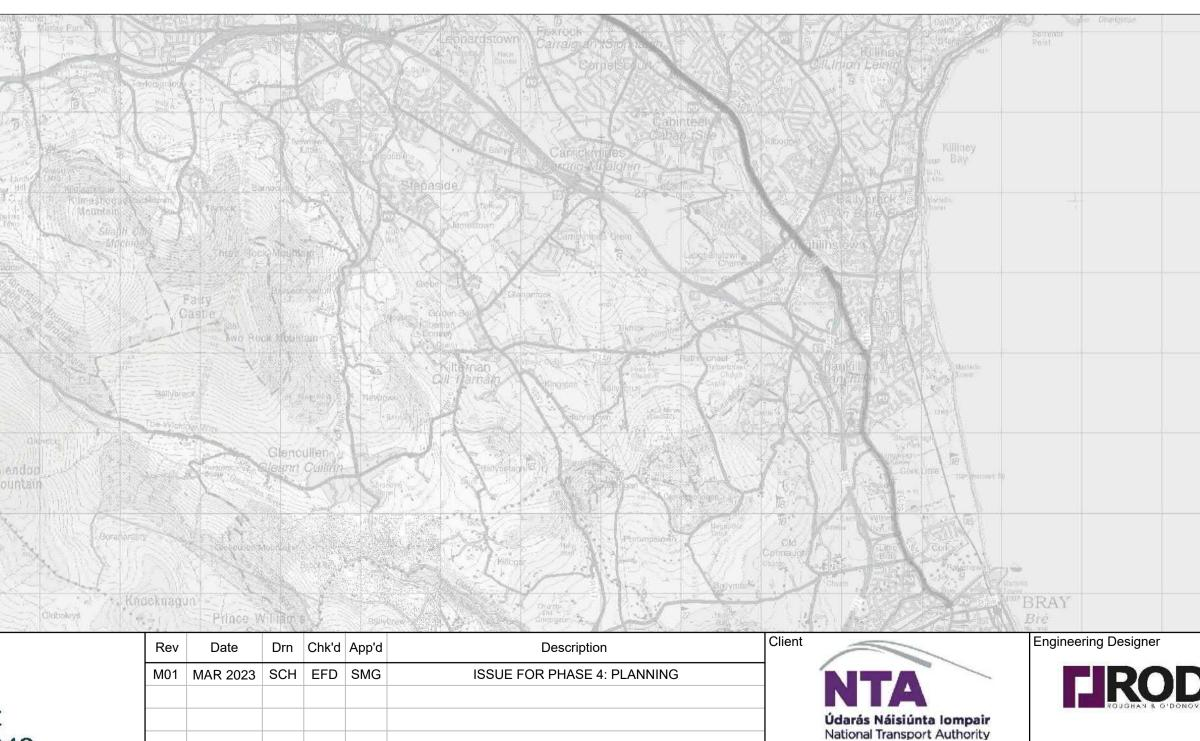




PROPOSED PAVEMENT	CONSTRUCTION
FRUFUSEDFAVEIVIENT	CONSTRUCTION

#### **DRAWING SERIES DESCRIPTION**

RINGSEND TO CITY CENTRE CORE BUS CORRIDOR SCHEME. PAVEMENT TREATMENT PLANS. COVER SHEE RINGSEND TO CITY CENTRE CORE BUS CORRIDOR SCHEME. PAVEMENT TREATMENT PLANS. KEY PLAN RINGSEND TO CITY CENTRE CORE BUS CORRIDOR SCHEME. PAVEMENT TREATMENT PLANS. DRAWINGS.



SCH

QMS Code

Scale 1:10000@A1 Drawn

1:20000 @ A3

Originator Code

ROT

Date

MAR 2023

BCIDD

Project Code

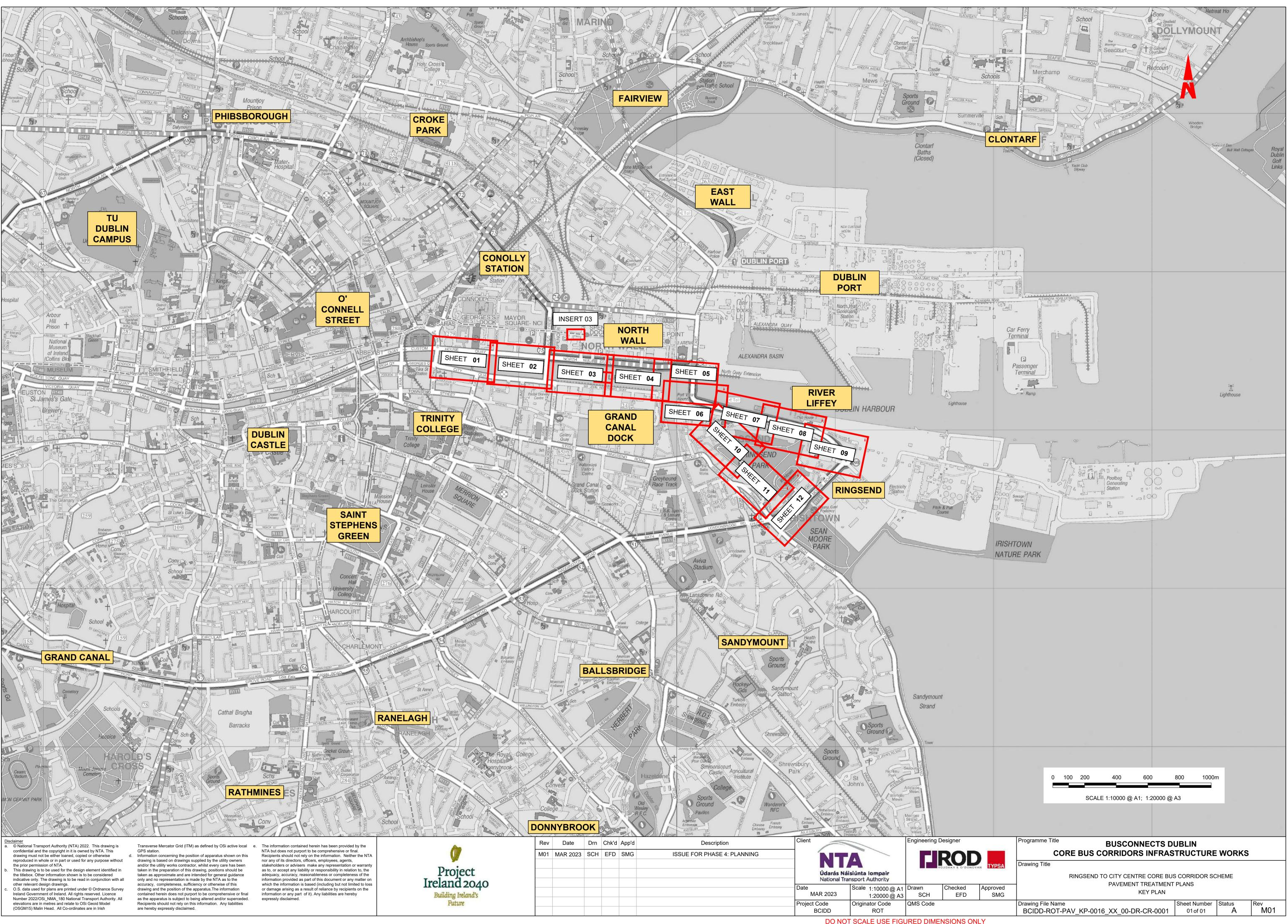
and's Sye				
s Mac 30 Iasain	31			
DNOVAN	TYPSA			
D. Row				
and the same				
<b>PR</b>	$\mathbf{x}$			
			1	
E				
	31			
-				
Т				
37.	DAES CHANNEL			
Ţ	5			
	ň			
Bhreatan				
an	F			
	Z,			
	E			
٥,	Drogrammer			
		BUSCONN E BUS CORRIDORS	ECTS DUBLIN INFRASTRUCTURE	WORKS
IVAN TYPSA	Drawing Title	RINGSEND TO CITY CENTRE	CORE BUS CORRIDOR SO NT PLANS. COVERSHEET	CHEME
Approved SMG	Drawing File Name	FAVEMENTIKEATME	NT PLANS. COVERSHEET	Status Rev

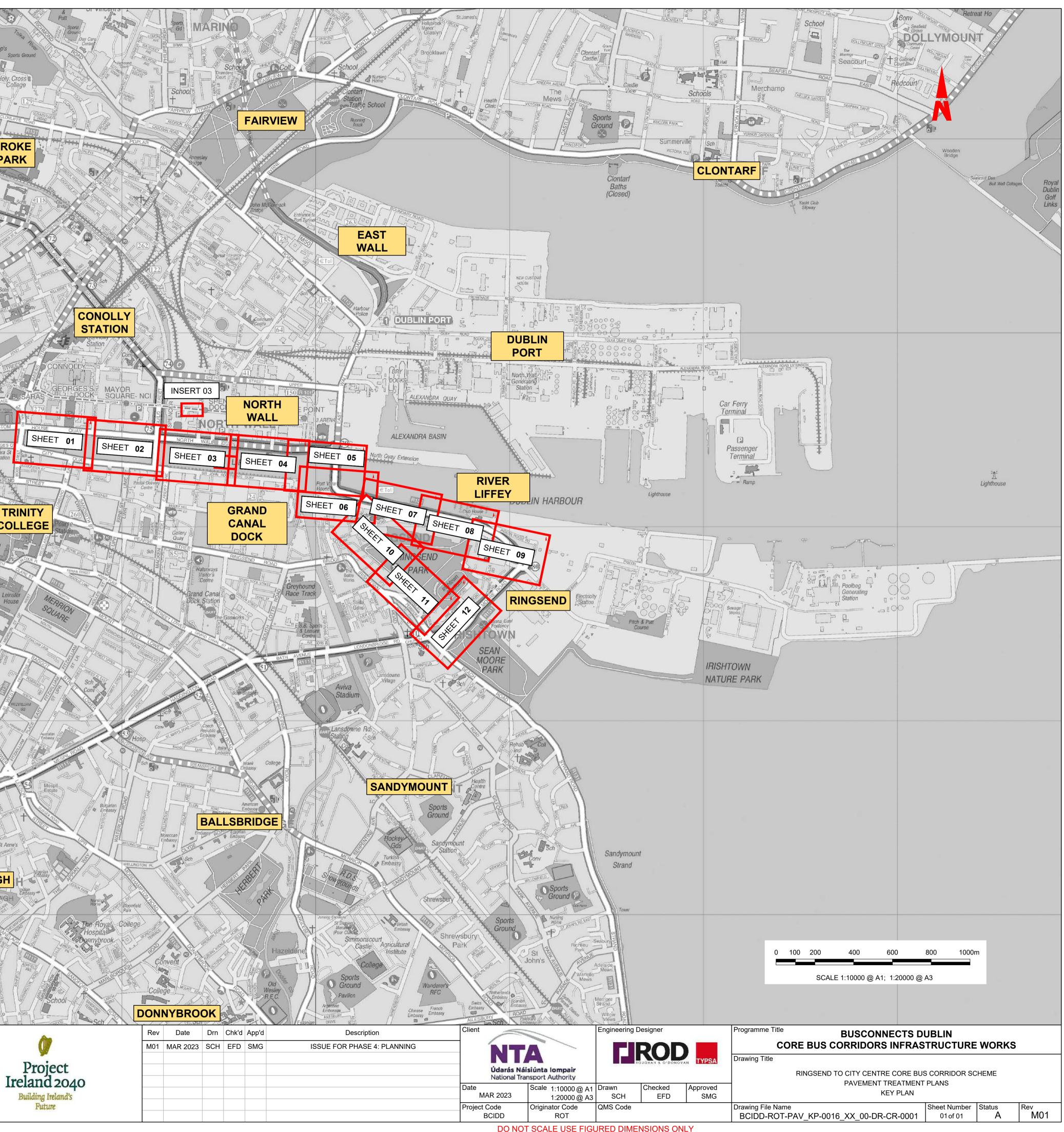
BCIDD-ROT-PAV\_IX-0016\_XX\_00-DR-CR-0001 01 01 01 01

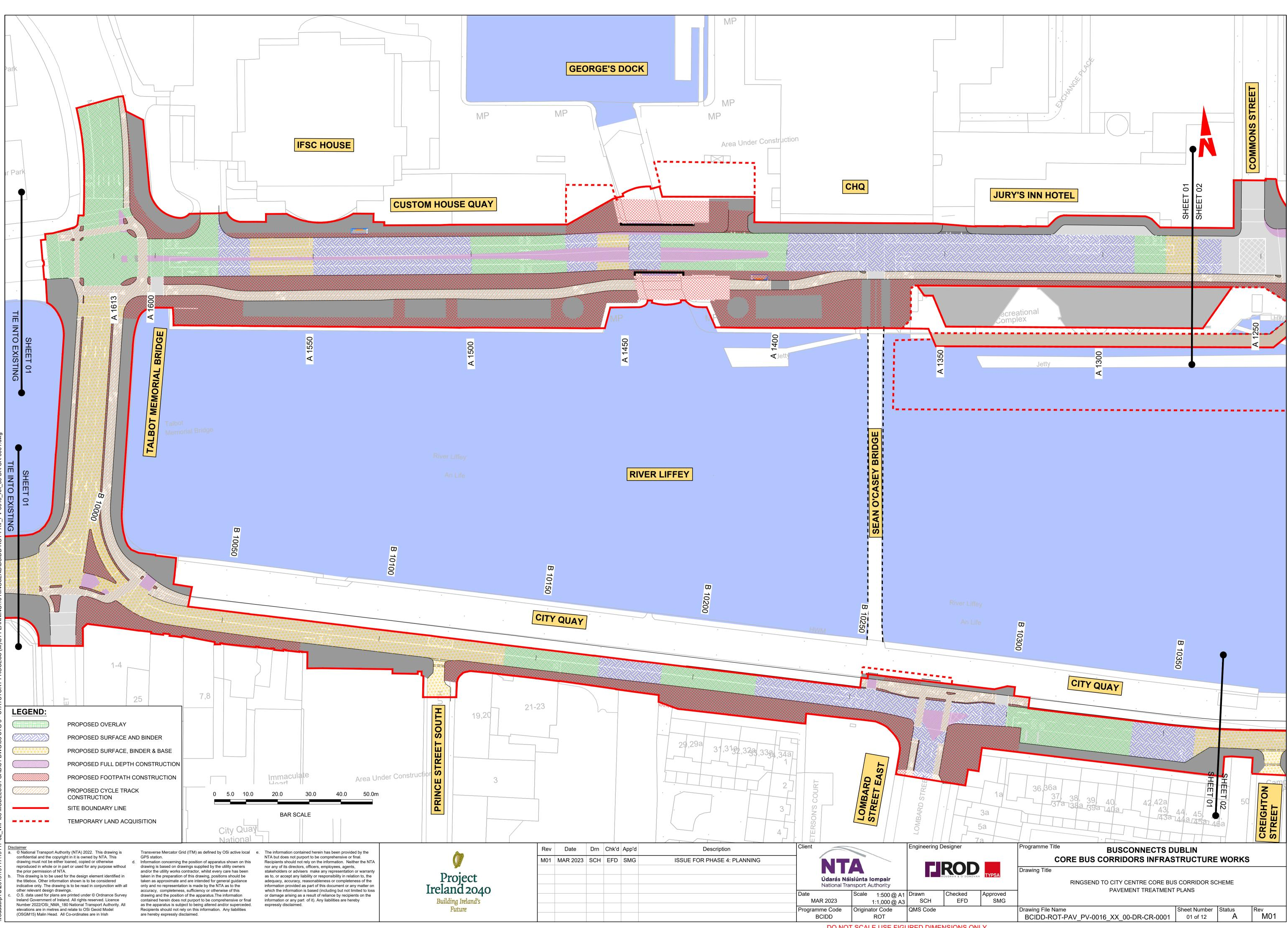
M01

Checked

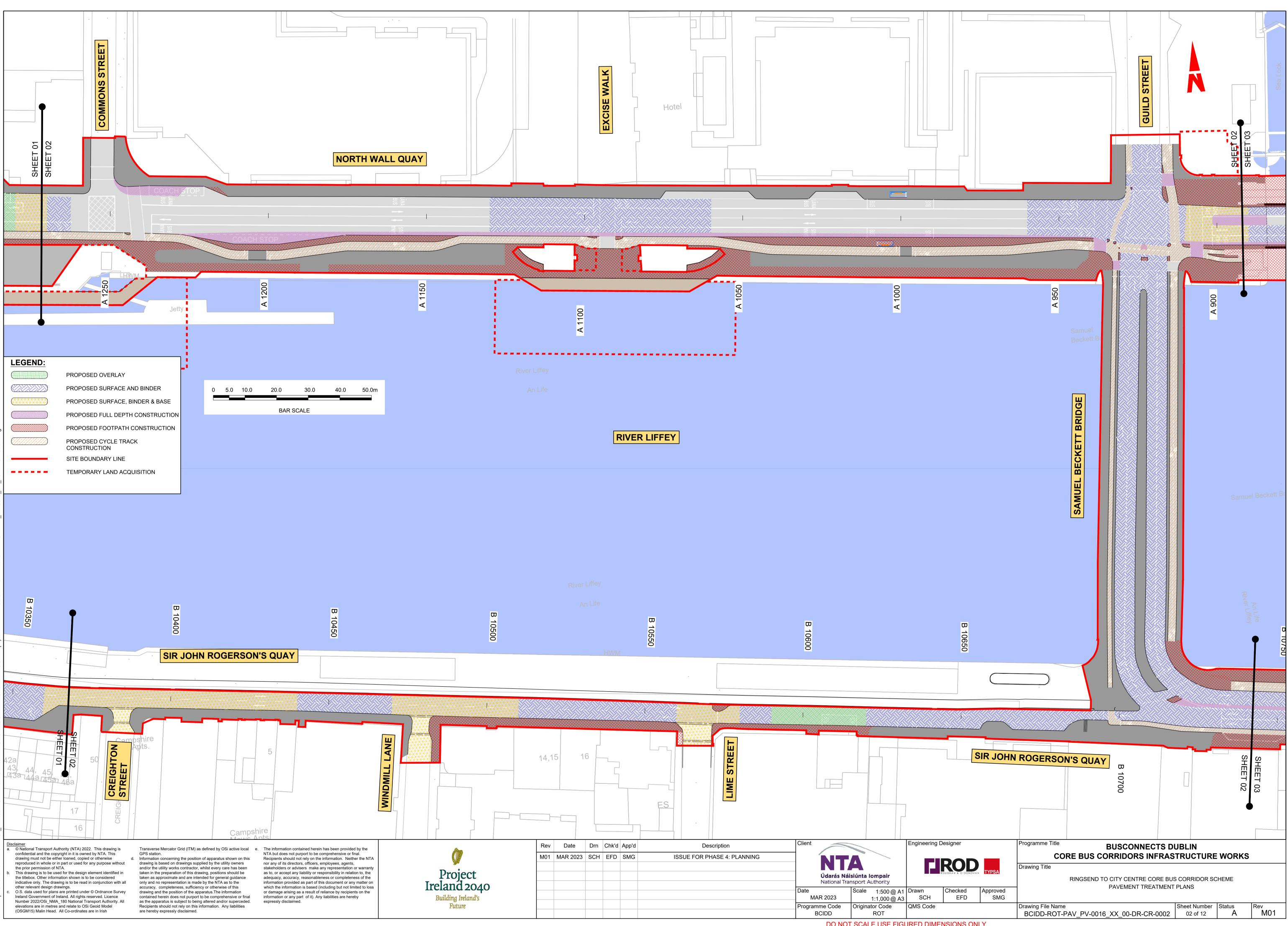
EFD

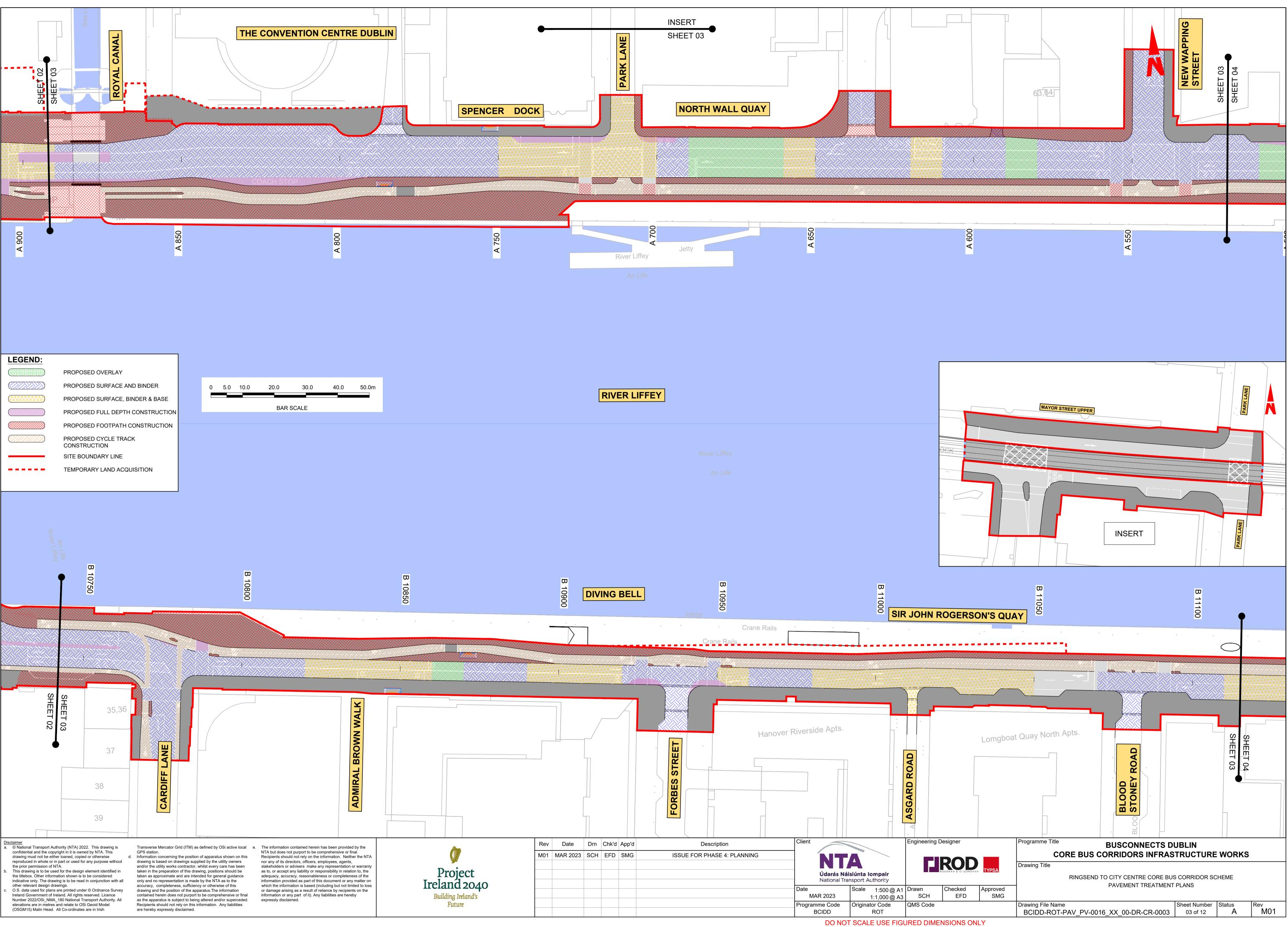






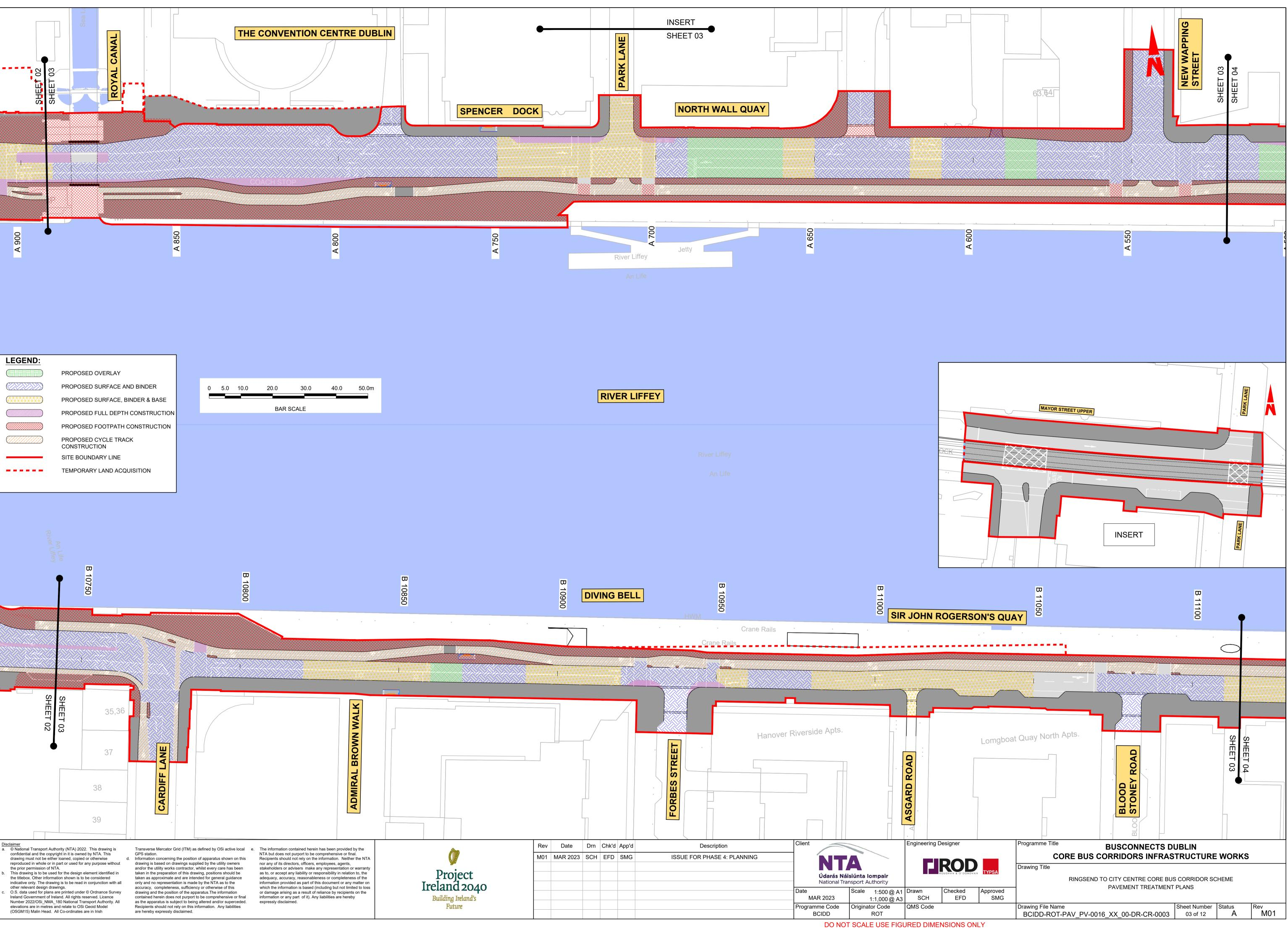
DO NOT SCALE USE FIGURED DIMENSIONS ONLY

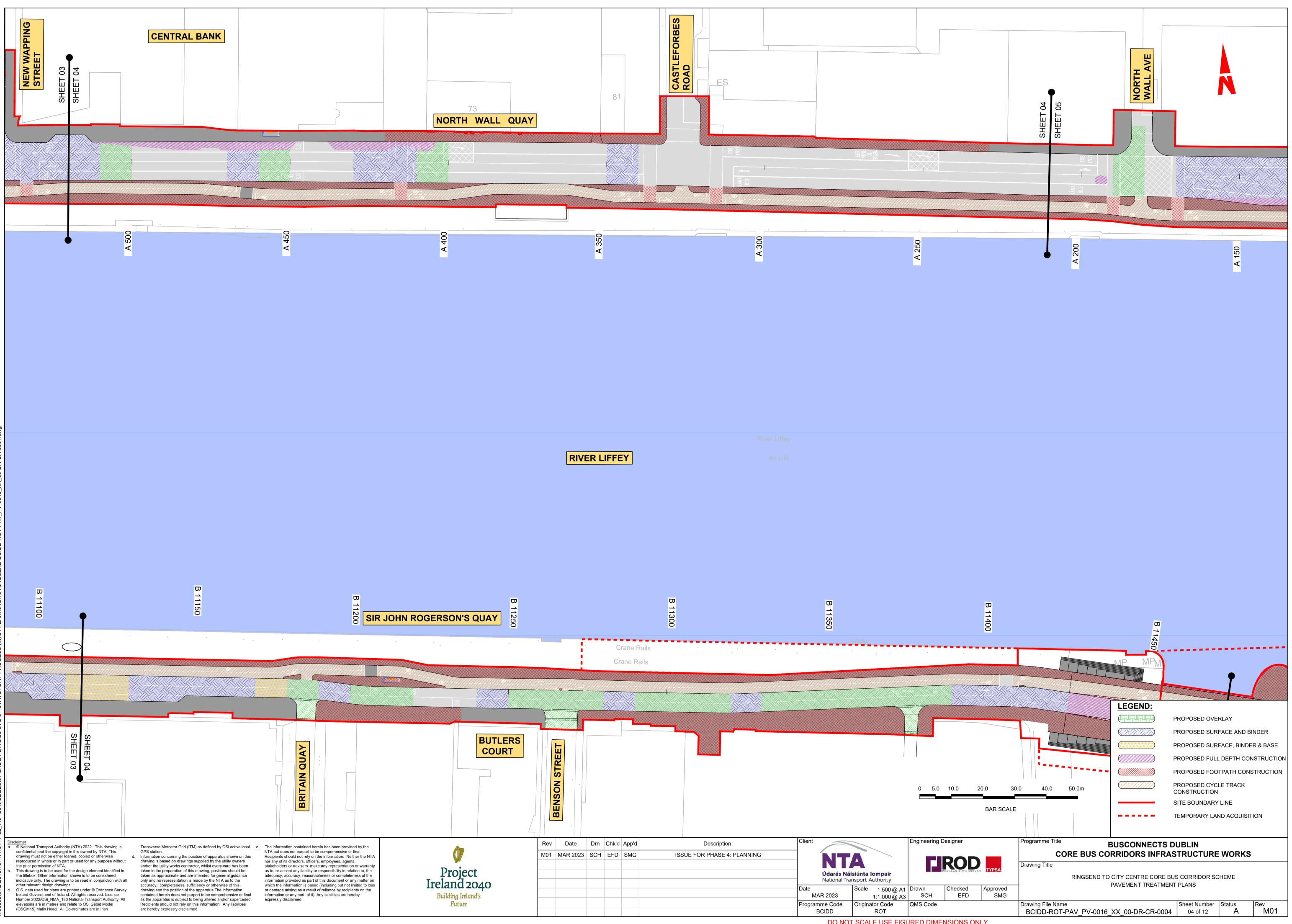


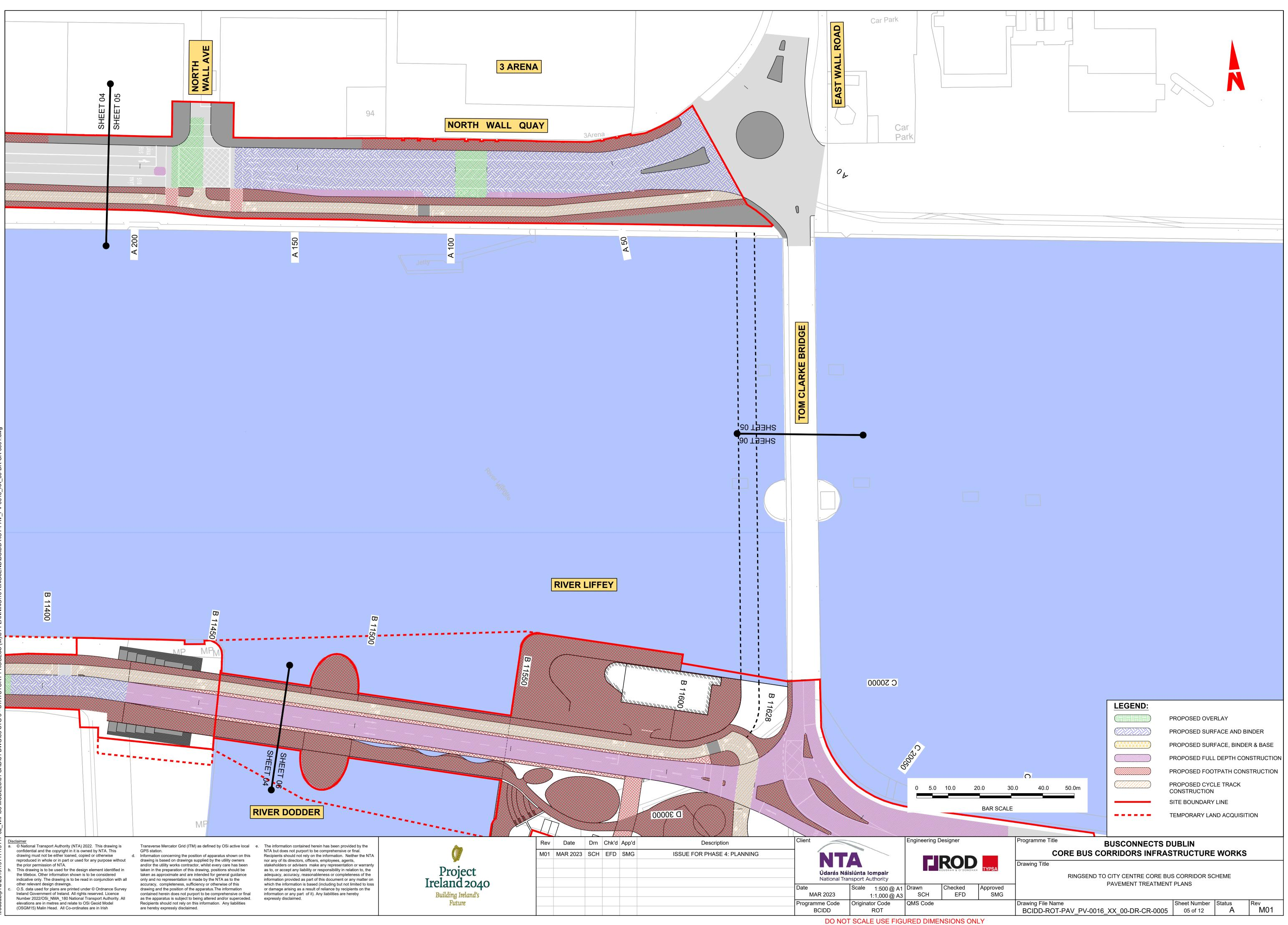


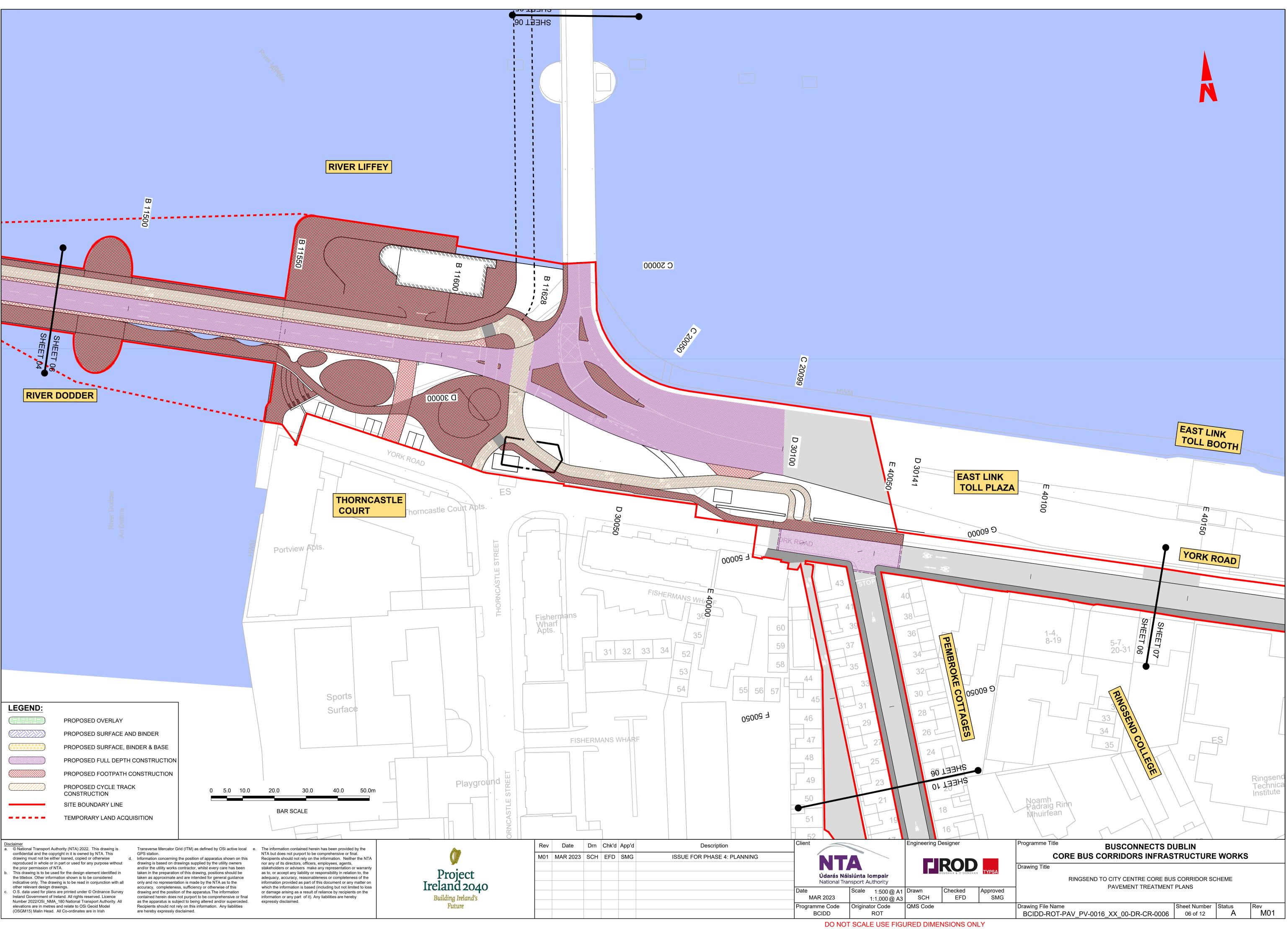
PROPOSED OVERLAY
PROPOSED OVERLAT
PROPOSED SURFACE AND BINDER
PROPOSED SURFACE, BINDER & BASE
PROPOSED FULL DEPTH CONSTRUCTION
PROPOSED FOOTPATH CONSTRUCTIO
PROPOSED CYCLE TRACK CONSTRUCTION
SITE BOUNDARY LINE
TEMPORARY LAND ACOULISITION

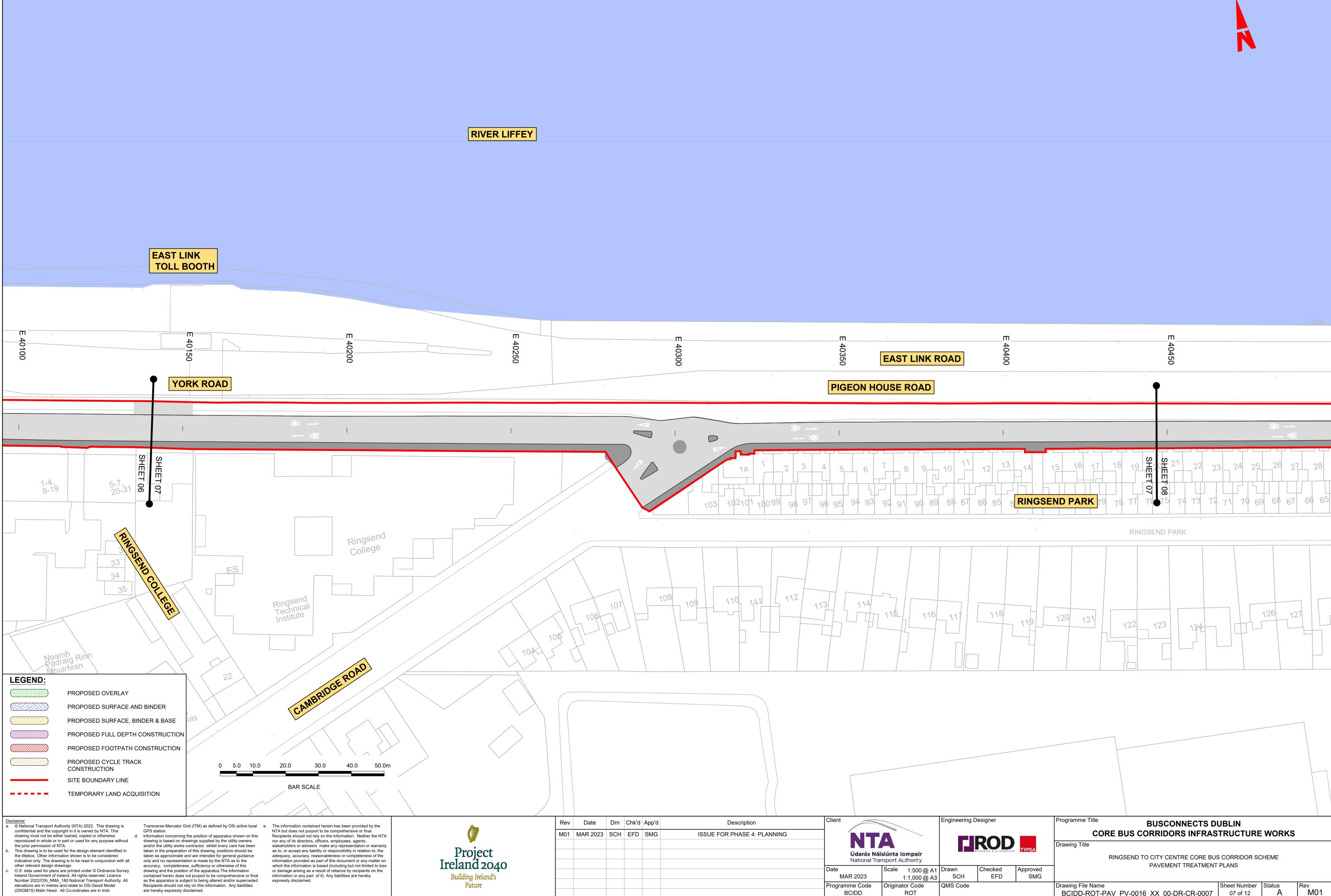
0 5.0 10.0	20.0	30.0	40.0	50.0m				
BAR SCALE								









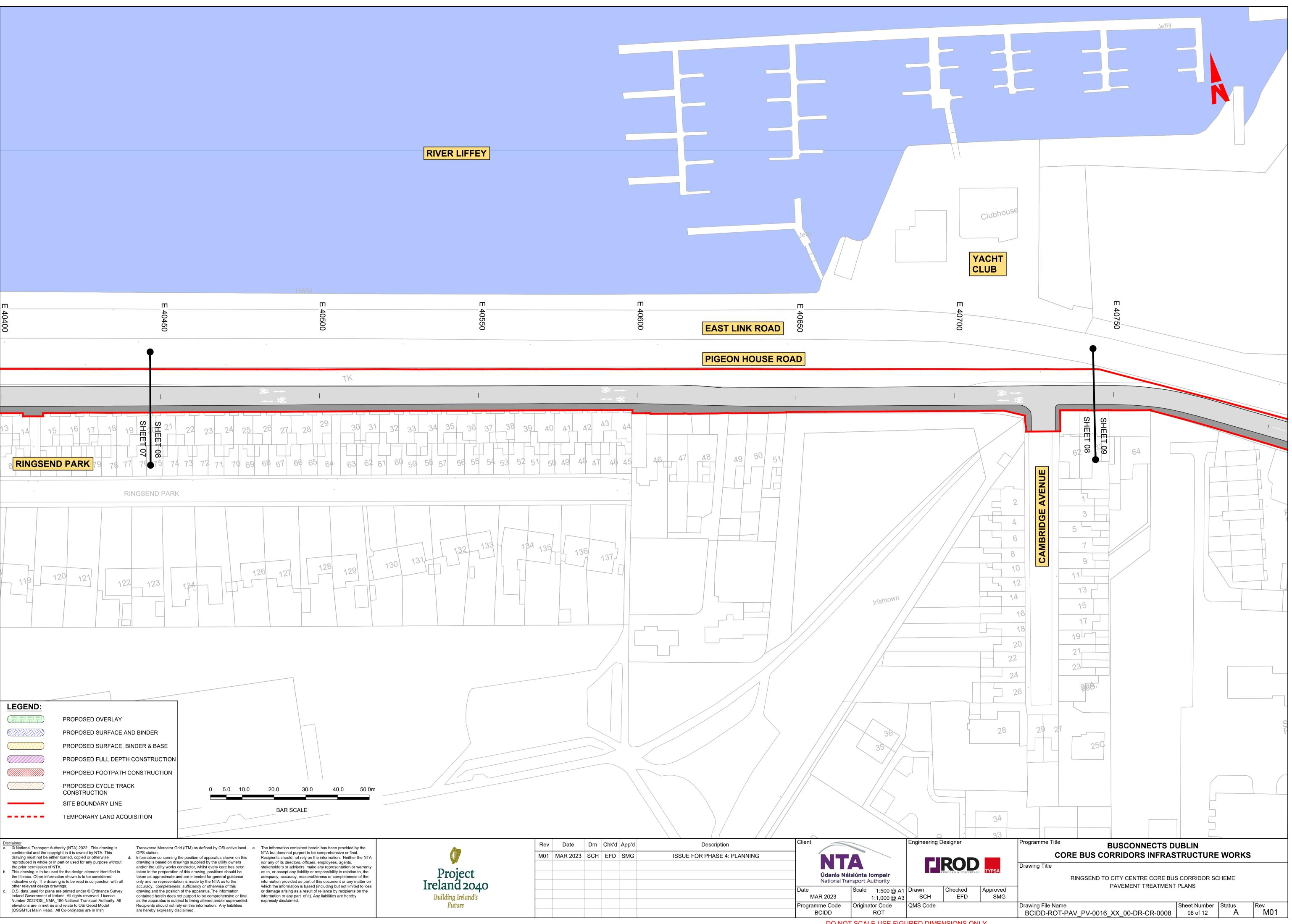


DO NOT SCALE USE FIGURED DIMENSIONS ONLY

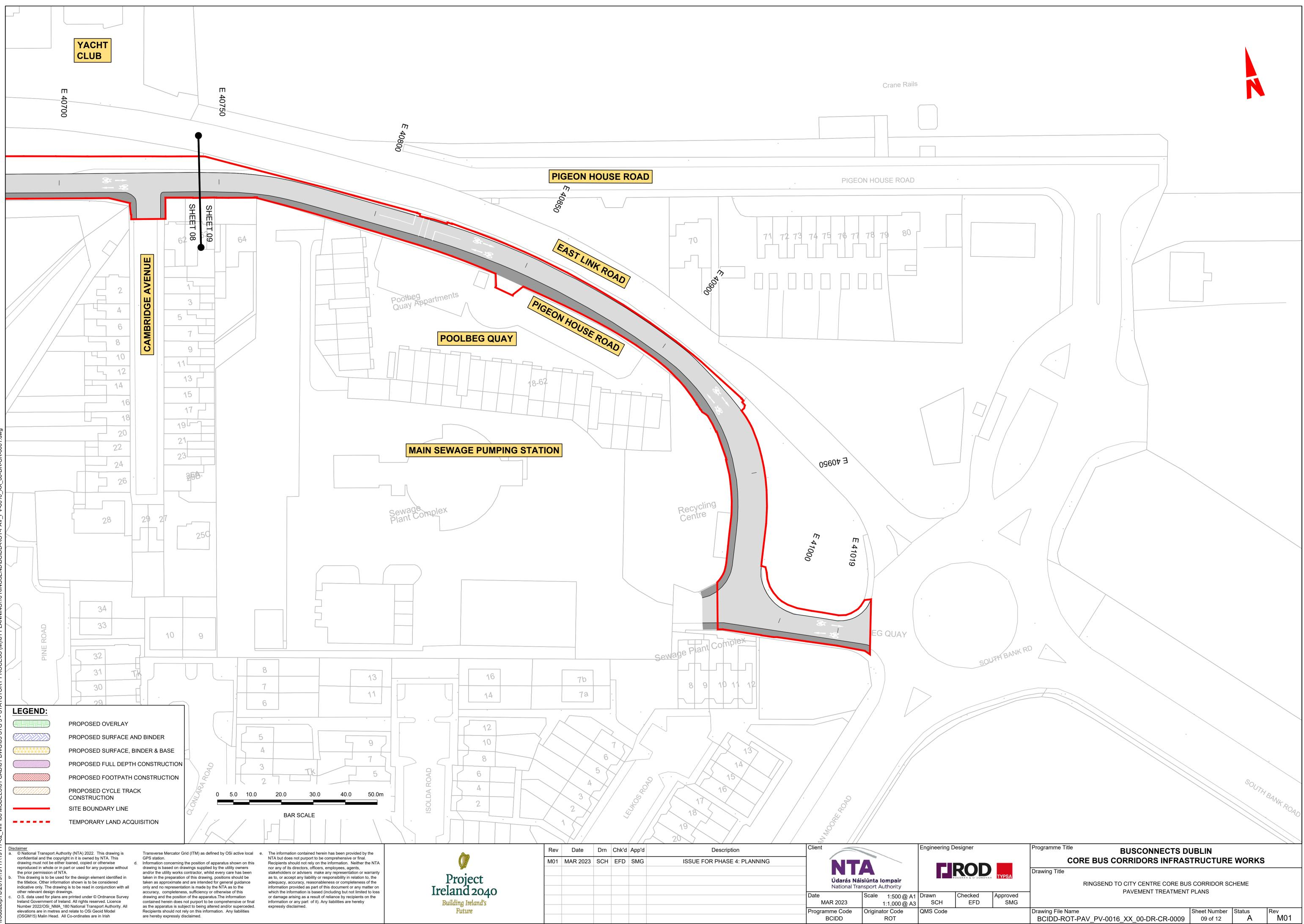
ROT



ONOVAN	TYPSA	RINGSEND TO CITY CENTRE CORE BUS		HEME							
l D	Approved SMG	PAVEMENT TREATMENT PLANS									
		Drawing File Name BCIDD-ROT-PAV_PV-0016_XX_00-DR-CR-0007	Sheet Number 07 of 12	Status A	Rev M01						
	V										

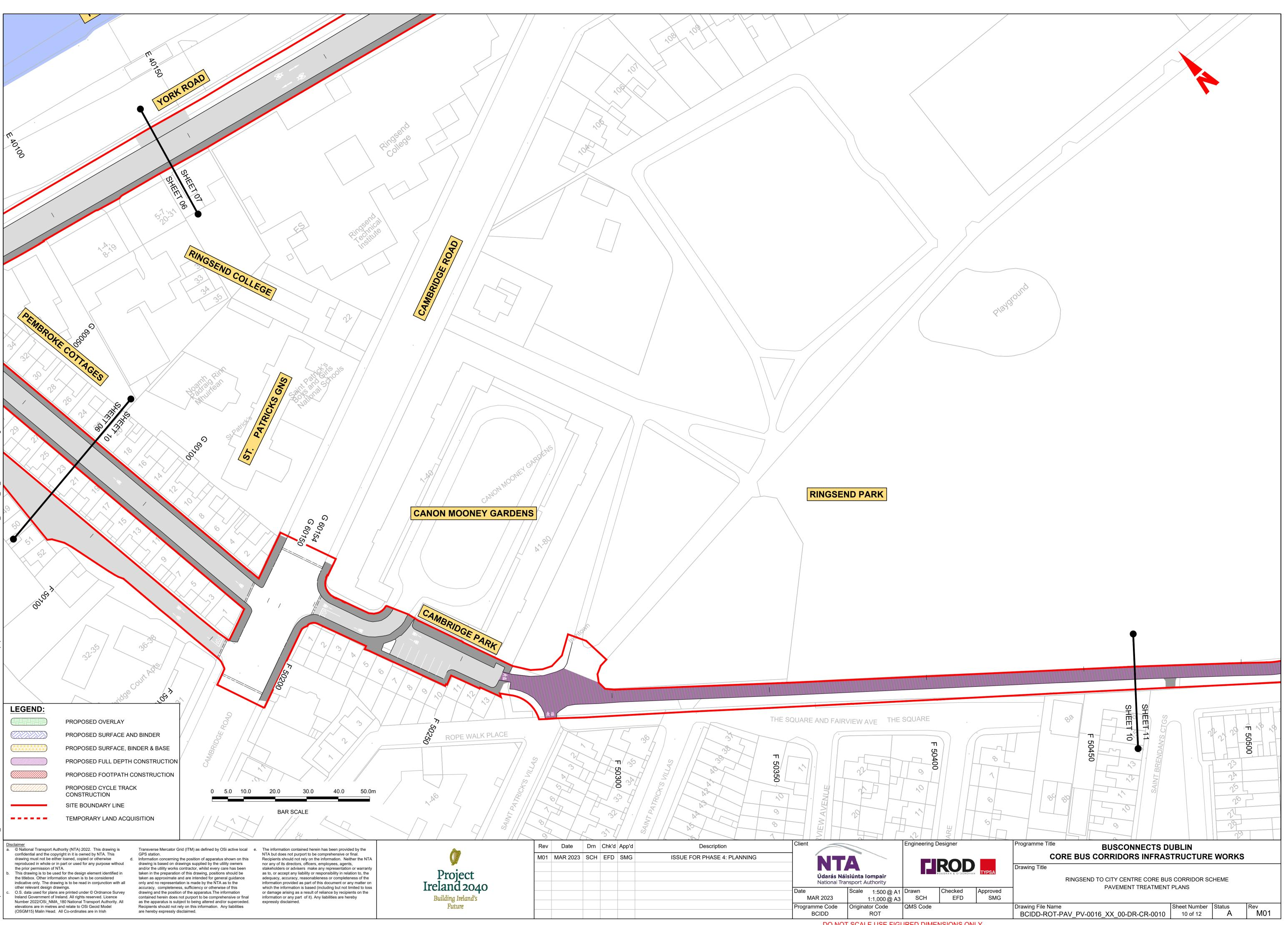


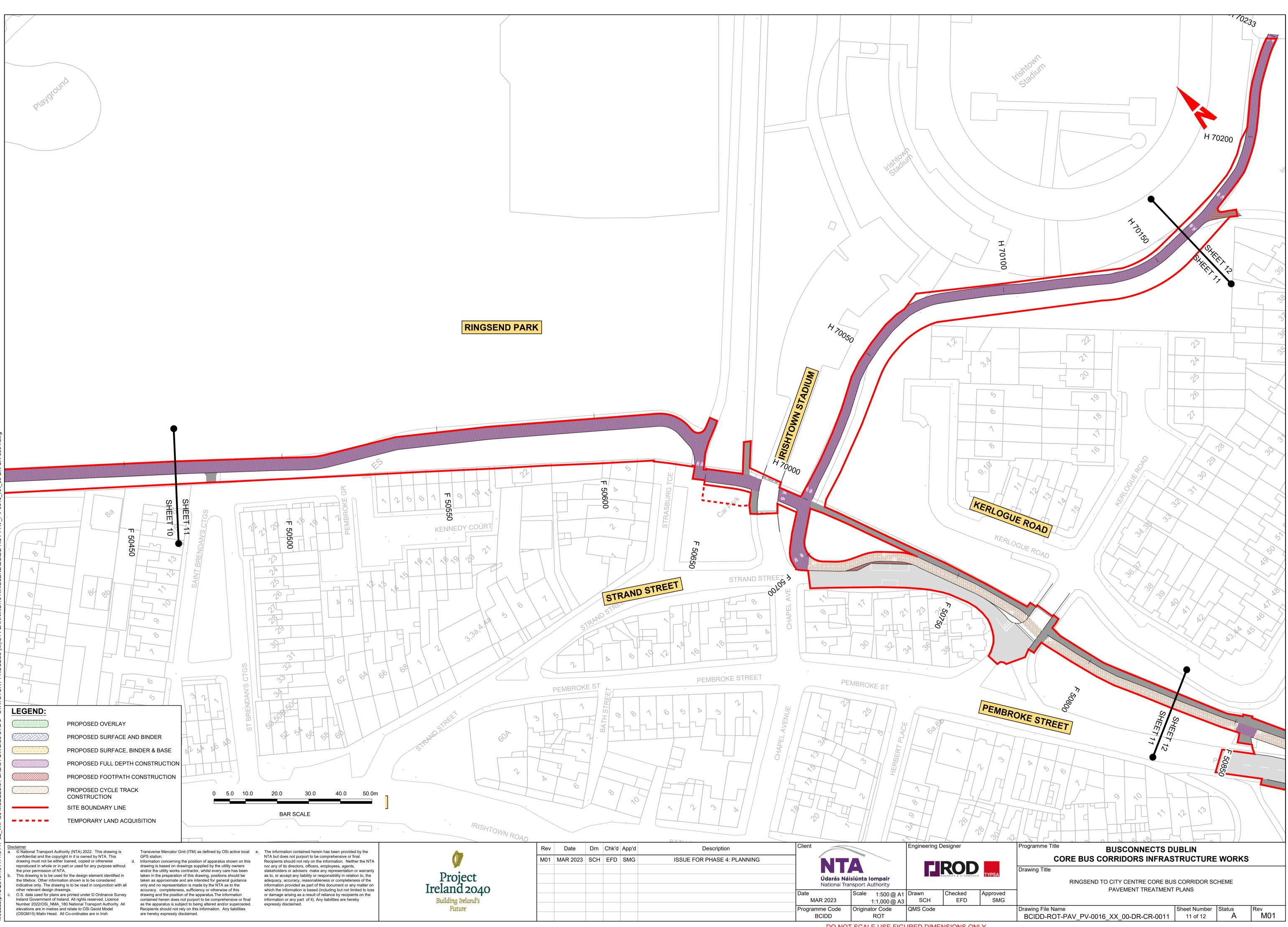
			Hadonal Ha	ispore / a	achonicy					
			Date MAR 2023	Scale	1:500 @ A1 1:1,000 @ A3	Drawn SCH	Checked EFD	Approved SMG		
			Programme Code		-	QMS Code	L	L	Drav	
			BCIDD		ROT				B	



Programme Code BCIDD	Originator Code ROT	QMS Code	Drawing BCID
DO NOT	SCALE USE FIGU	JRED DIMENSIONS ONLY	







	Rev	Date	Drn	Chk'd	App'd	Description	Client				Engineering D	esigner
	M01	MAR 2023	SCH	EFD	SMG	ISSUE FOR PHASE 4: PLANNING	Údarás Náisiúnta Iompair National Transport Authority			LIROD		
ŀO												
											UUGHAN & U DUNUVAN	
							Date MAF	R 2023	Scale	1:500 @ A1 1:1,000 @ A3		Checked EFD
							Programn BC	ne Code CIDD	Origina	tor Code ROT	QMS Code	

