### **Appendix B9** Street Lighting



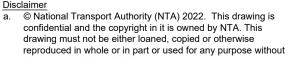


# **BUSCONNECTS DUBLIN CORE BUS CORRIDORS INFRASTRUCTURE WC**

## **RINGSEND TO CITY CENTRE CORE BUS CORRIDOR SCHEMI**

#### **DRAWING SERIES NUMBER(S)**

BCIDD-ROT-LHT\_IX-0016\_XX\_00-DR-EO-0001 RINGSEND TO CITY CENTRE CORE BUS CORRIDOR SCHEME. LHT. COVER SHEET BCIDD-ROT-LHT\_KP-0016\_XX\_00-DR-EO-0001 RINGSEND TO CITY CENTRE CORE BUS CORRIDOR SCHEME. LHT. KEY PLAN BCIDD-ROT-LHT\_RL-0016\_XX\_00-DR-EO-0001 to 0012

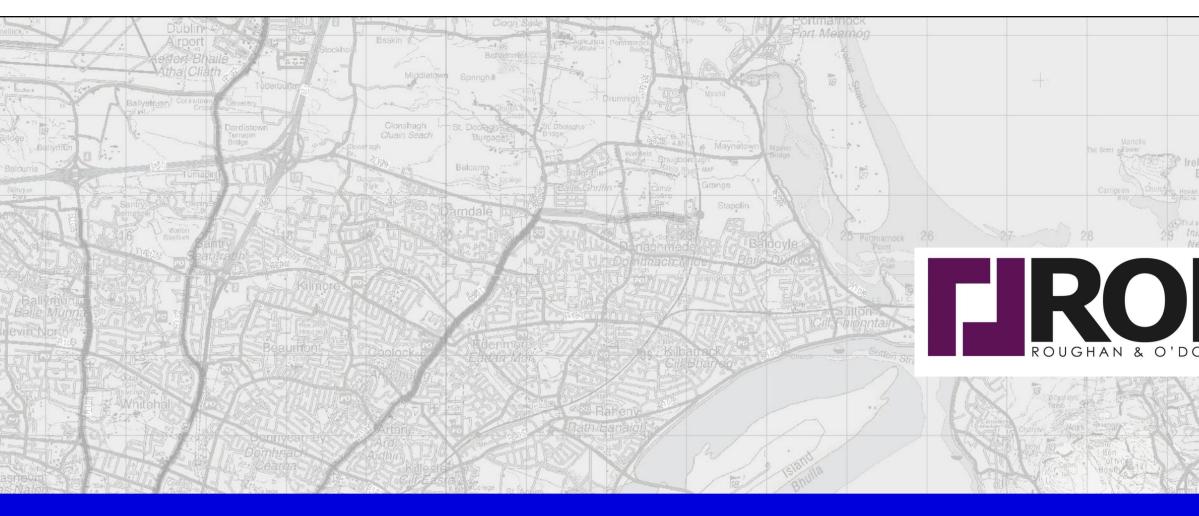


- the prior permission of NTA. This drawing is to be used for the design element identified in the titlebox. Other information shown is to be considered indicative only. The drawing is to be read in conjunction with all
- other relevant design drawings. O.S. data used for plans are printed under © Ordnance Survey Ireland Government of Ireland. All rights reserved. Licence Number 2022/OSi\_NMA\_180 National Transport Authority. All elevations are in metres and relate to OSi Geoid Model (OSGM15) Malin Head. All Co-ordinates are in Irish
- GPS station. d. Information concerning the position of apparatus shown on this drawing is based on drawings supplied by the utility owners and/or the utility works contractor, whilst every care has been taken in the preparation of this drawing, positions should be taken as approximate and are intended for general guidance only and no representation is made by the NTA as to the accuracy. completeness. sufficiency or otherwise of this drawing and the position of the apparatus. The information contained herein does not purport to be comprehensive or final as the apparatus is subject to being altered and/or superceded. Recipients should not rely on this information. Any liabilities are hereby expressly disclaimed.

Transverse Mercator Grid (ITM) as defined by OSi active local e.

The information contained herein has been provided by the NTA but does not purport to be comprehensive or final. Recipients should not rely on the information. Neither the NTA nor any of its directors, officers, employees, agents, stakeholders or advisers make any representation or warranty as to, or accept any liability or responsibility in relation to, the adequacy, accuracy, reasonableness or completeness of the information provided as part of this document or any matter on which the information is based (including but not limited to loss or damage arising as a result of reliance by recipients on the information or any part of it). Any liabilities are hereby expressly disclaimed.





#### **STREET LIGHTING**

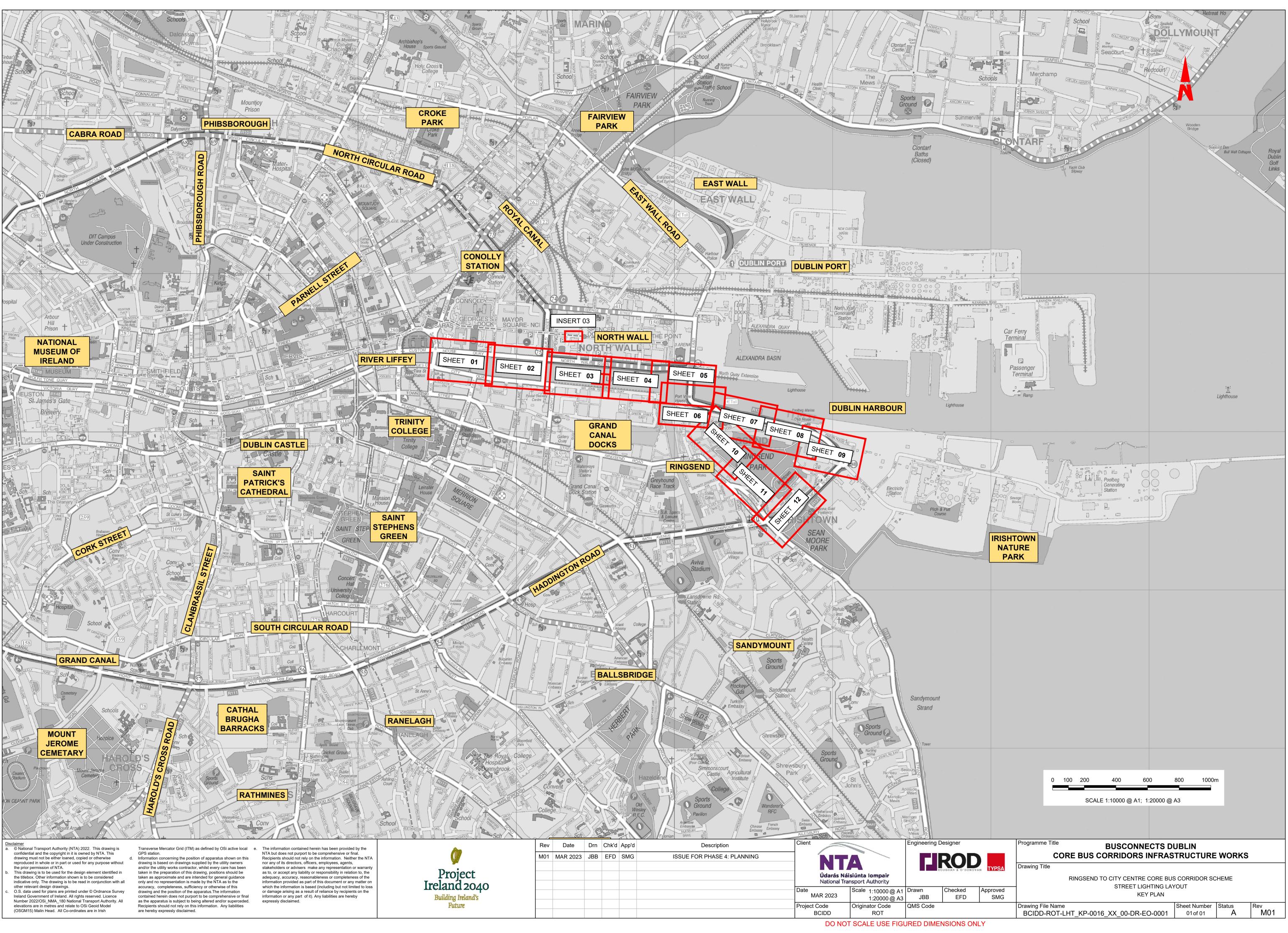
**DRAWING SERIES DESCRIPTION** 

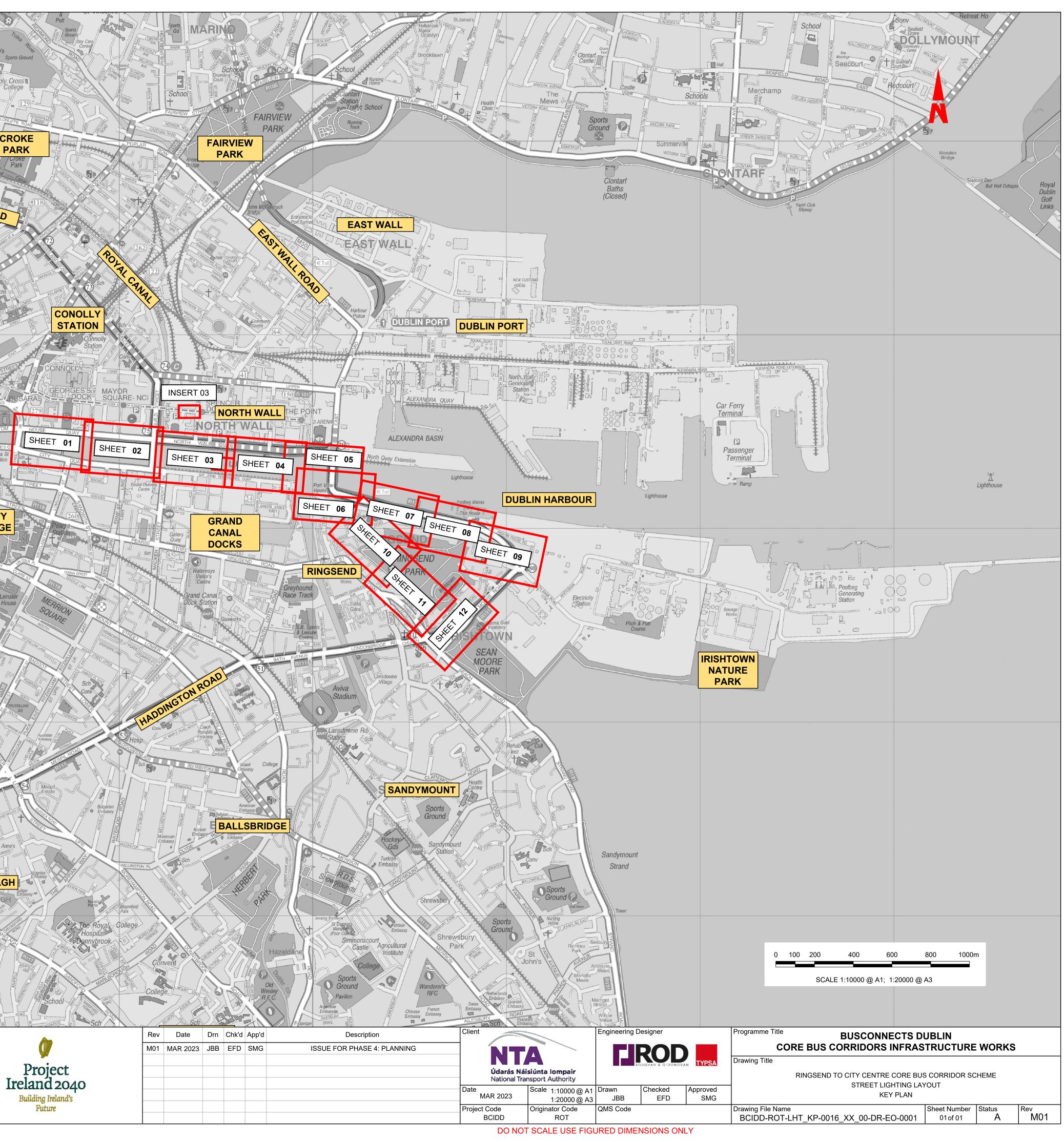


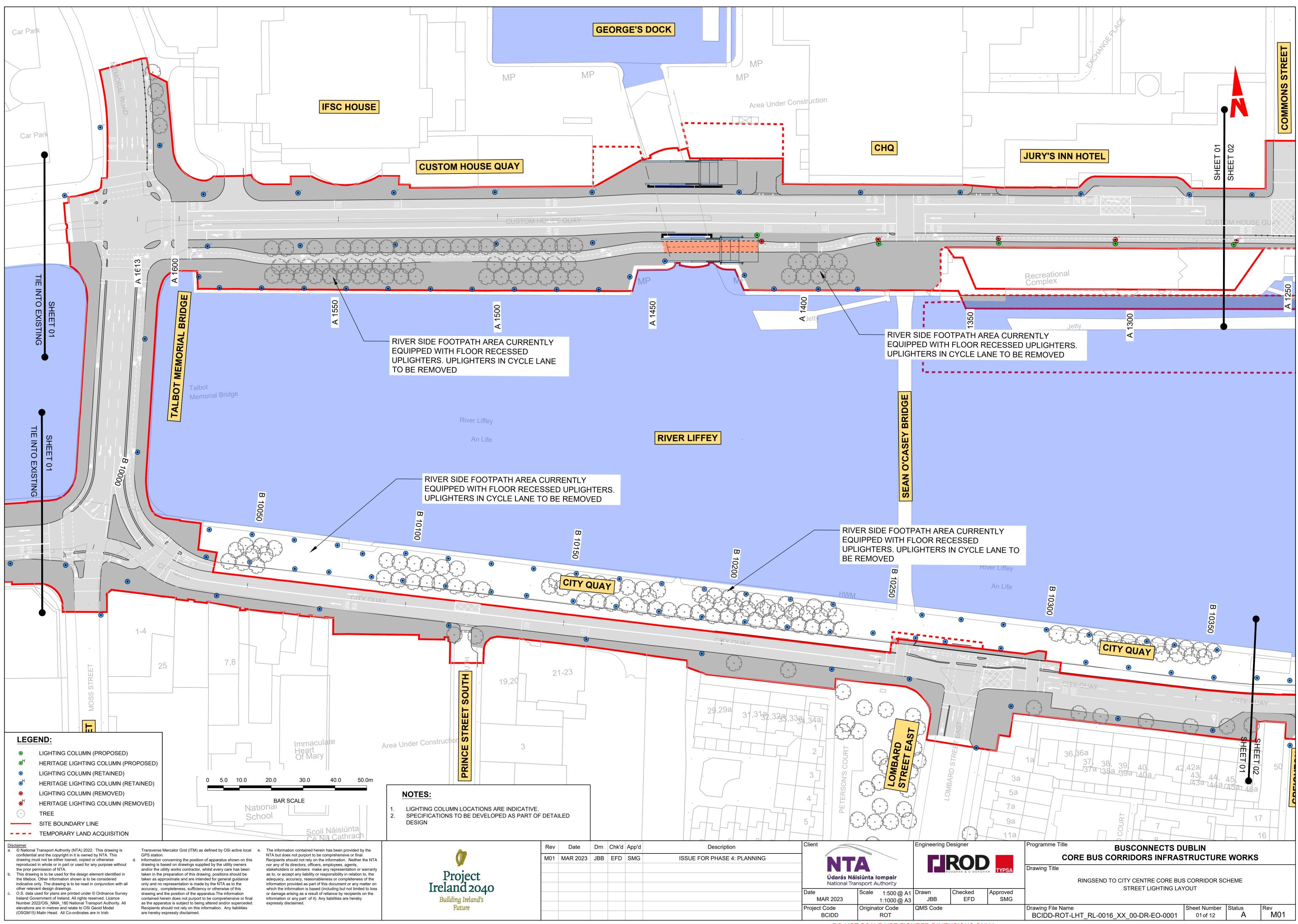


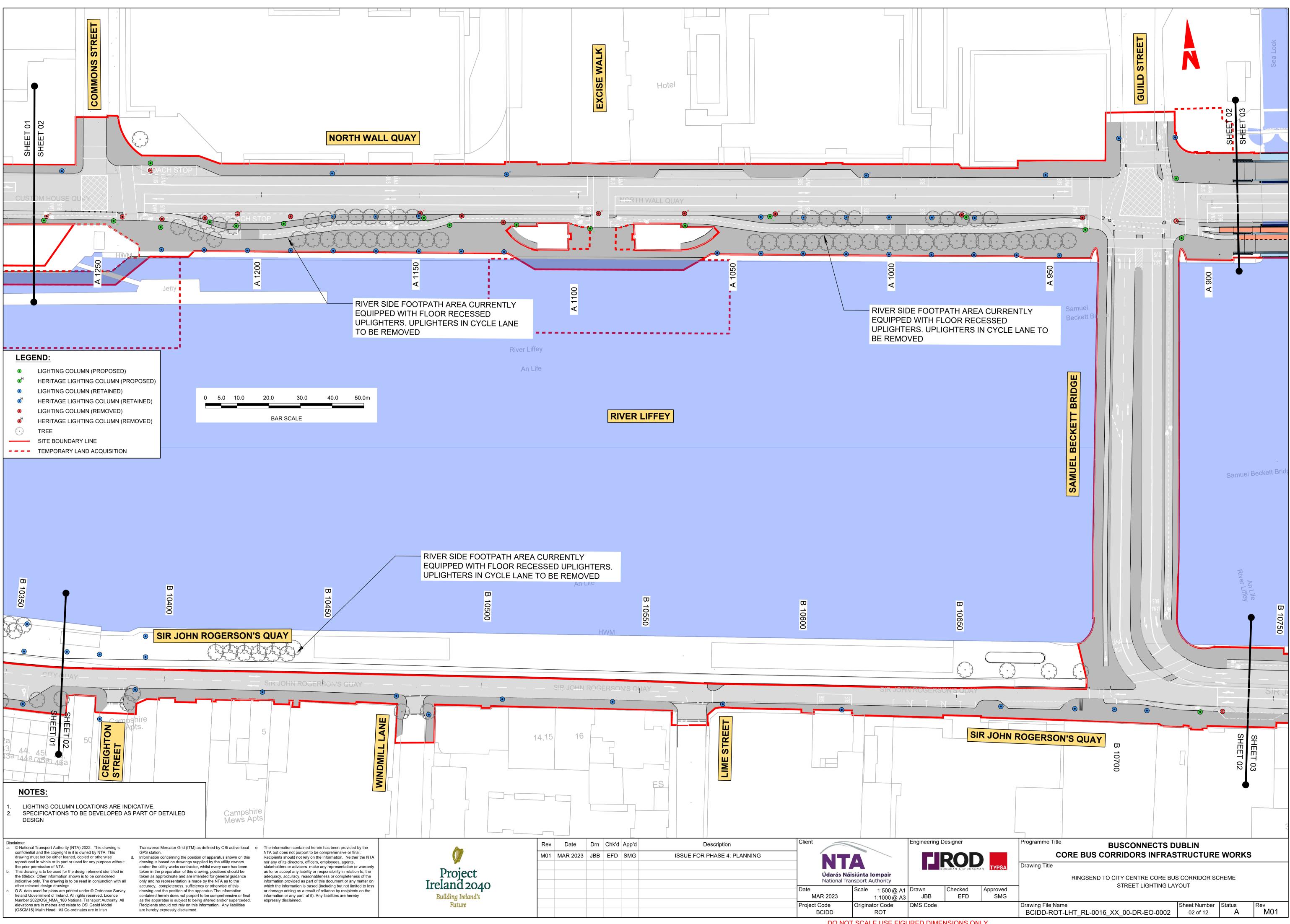
	Rev	Date	Drn	Chk'd	App'd	Description	Client				Engineering D	esigner	
t D40 ďs	M01	MAR 2023	JBB	EFD	SMG	ISSUE FOR PHASE 4: PLANNING	PLANNING						
							<b>Údarás Náisiúnta Iompair</b> National Transport Authority						
							Date MAR	2023	Scale <sub>N/A</sub> N/A	@ A1 @ A3	Drawn JBB	Checked EFD	
							Project CodeOriginator CodeBCIDDROT				QMS Code		

land's Eye	
s Mac 30 easáin	31
DNOVAN	TYPSA
Pipero Gui Pipero Gui Fra Hale	
R	
E	
30	31
5	
GE	
GEONCE Bhre	
B	но С
Bhreatan	0
	H A N
	CHANNEL
S	Programme Title
TYPSA	BUSCONNECTS DUBLIN CORE BUS CORRIDORS INFRASTRUCTURE WORKS Drawing Title
Approved SMG	RINGSEND TO CITY CENTRE CORE BUS CORRIDOR SCHEME STREET LIGHTING LAYOUT COVER SHEET
	Drawing File NameSheet NumberStatusRevBCIDD-ROT-LHT_IX-0016_XX_00-DR-EO-00011 of 1AM01

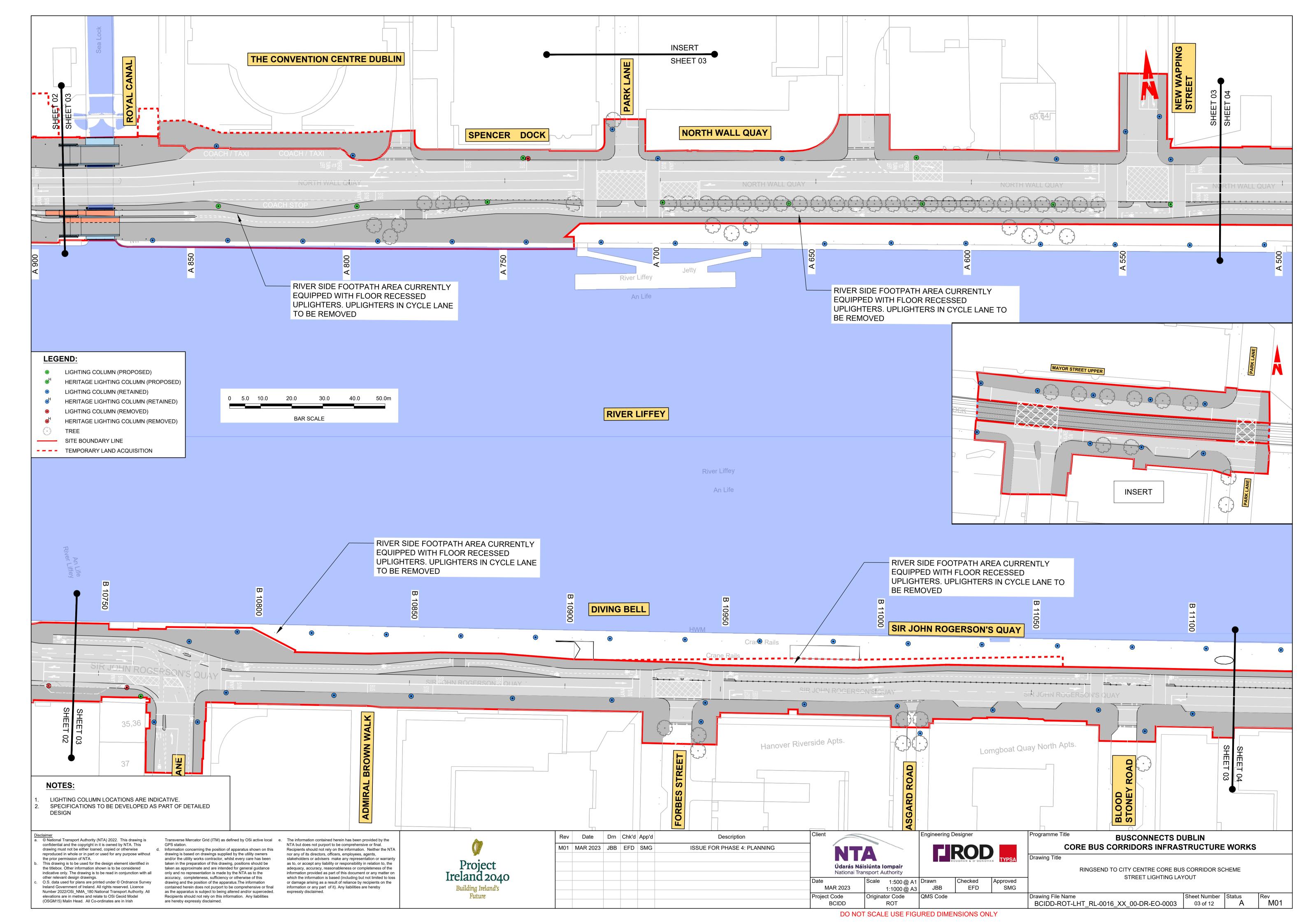


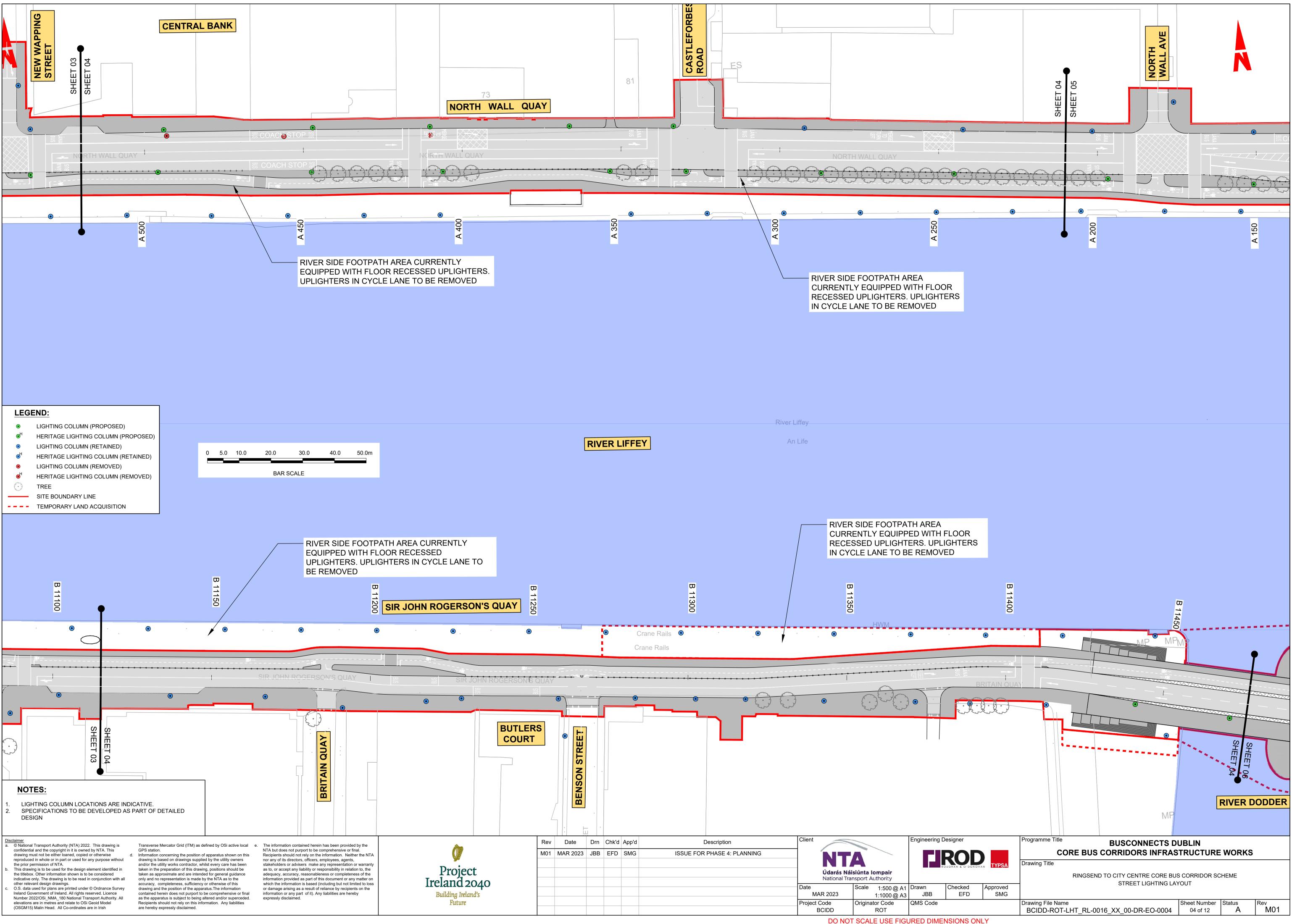


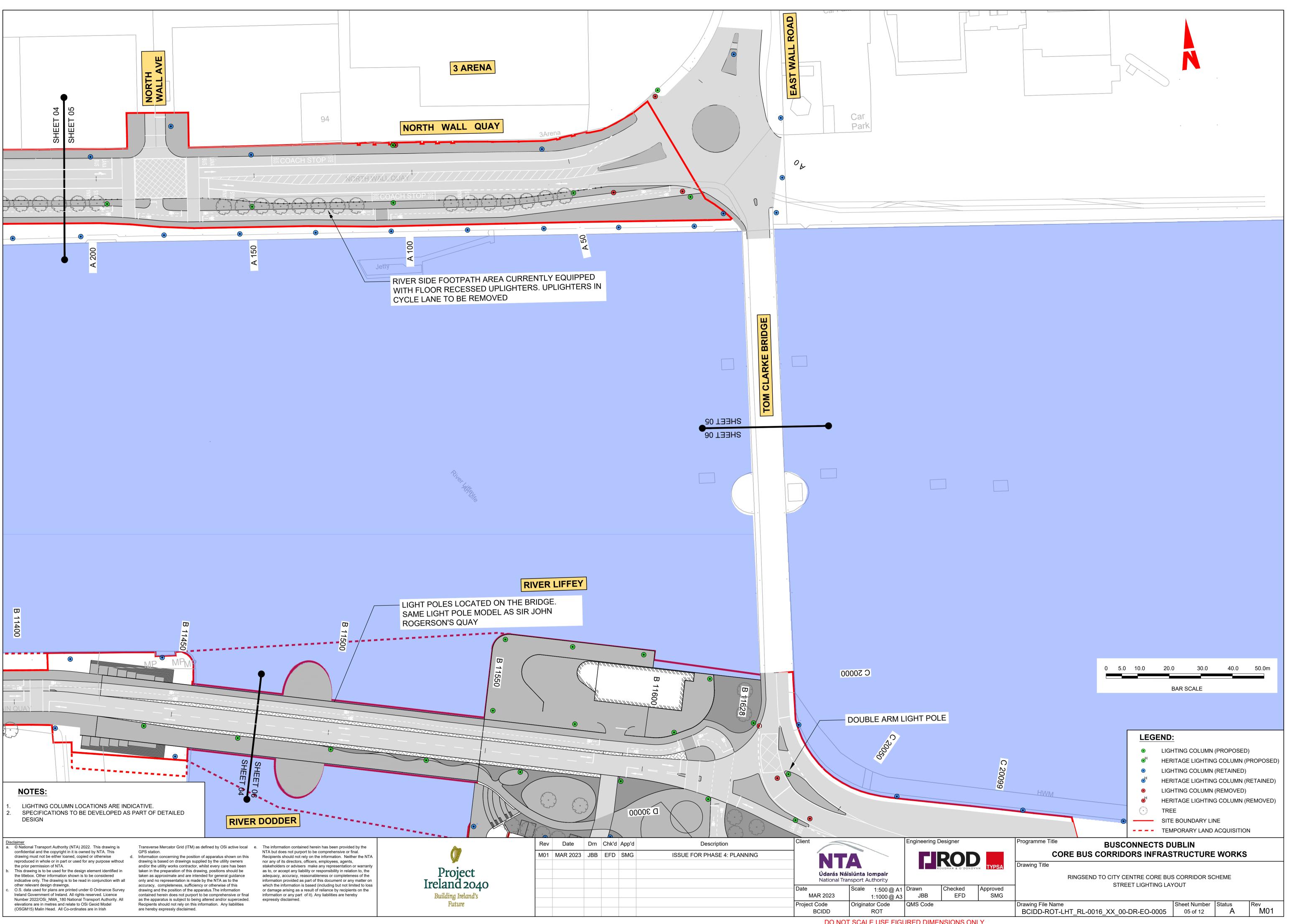


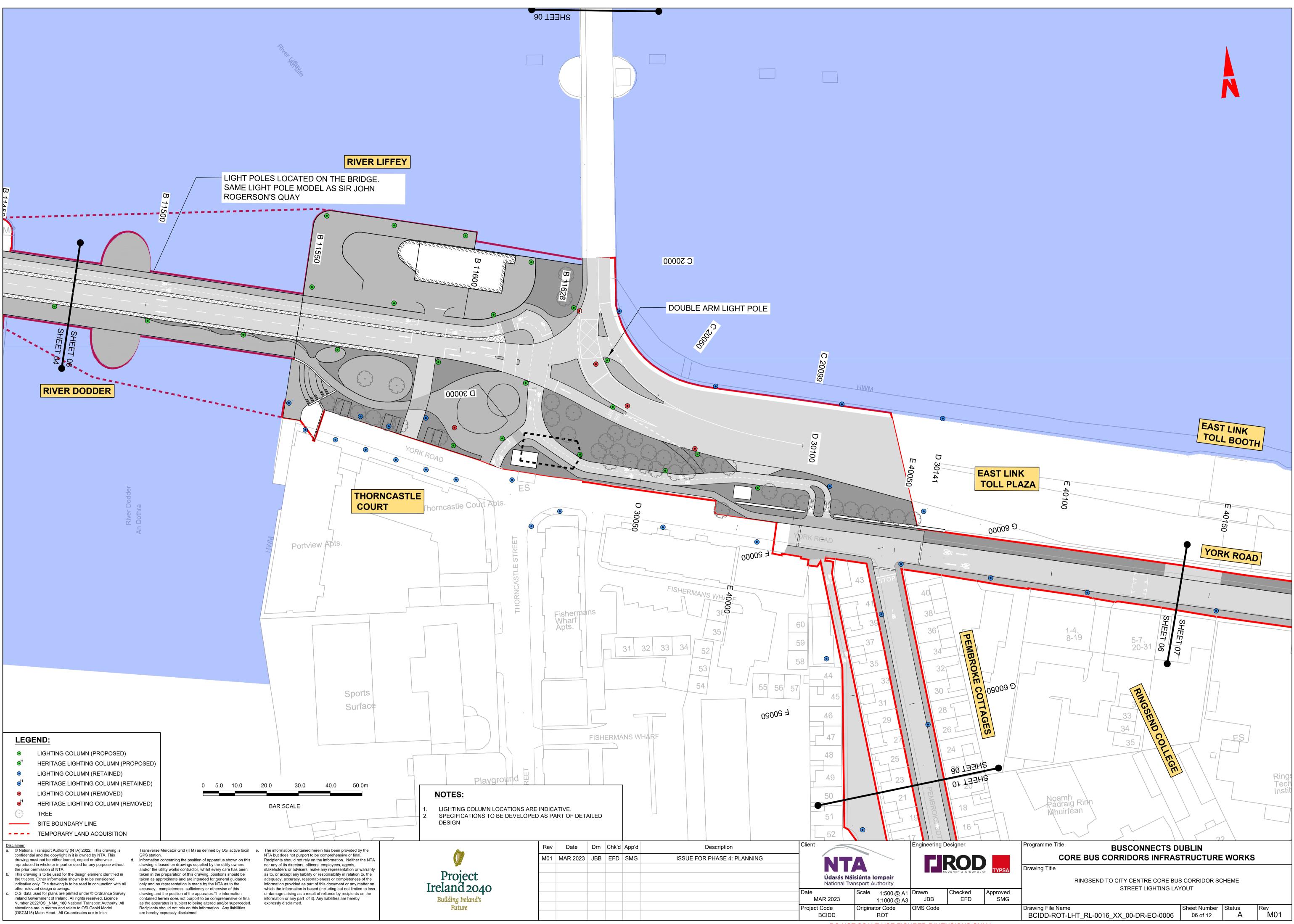


DO NOT SCALE USE FIGURED DIMENSIONS ONLY



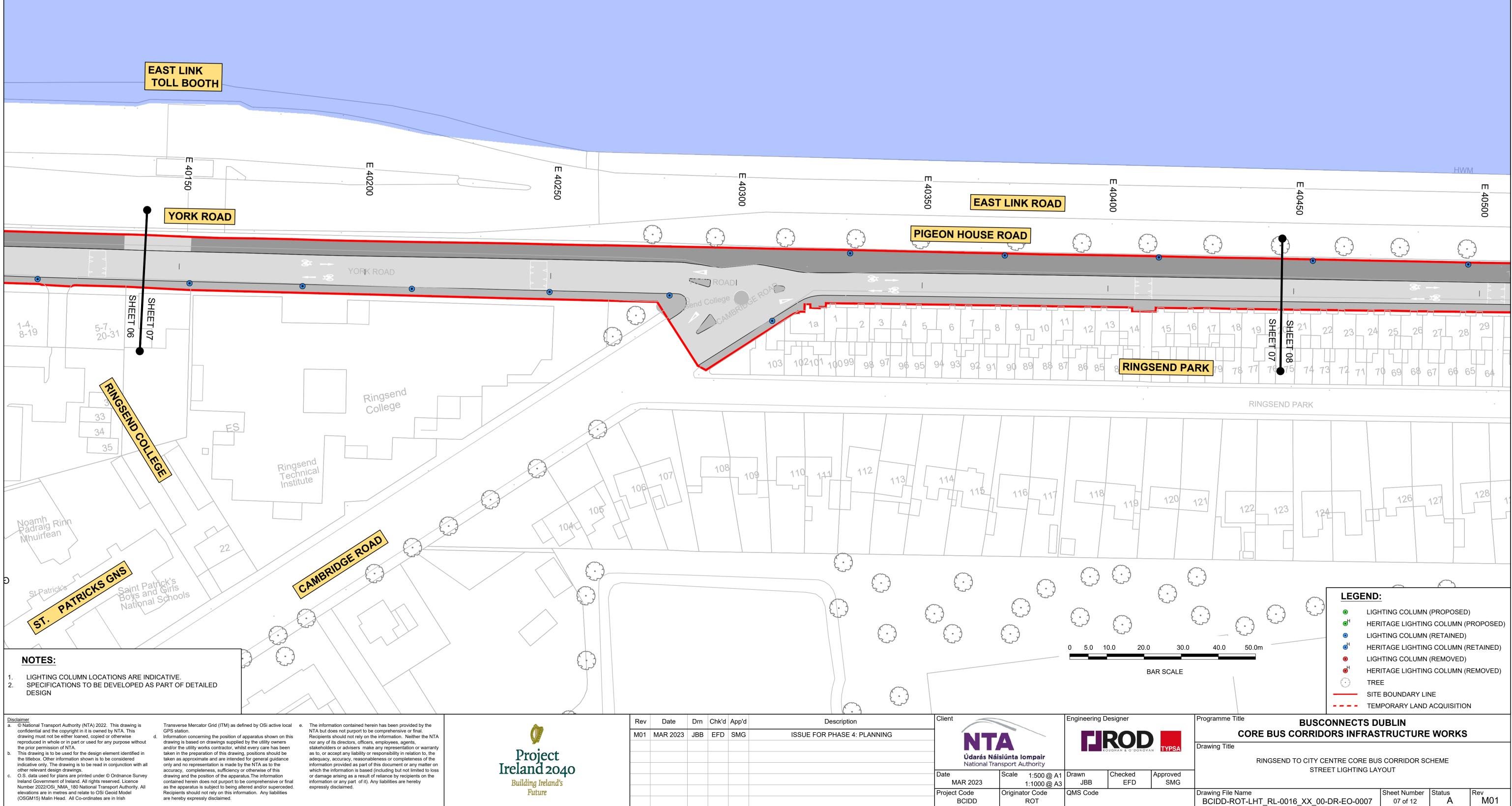


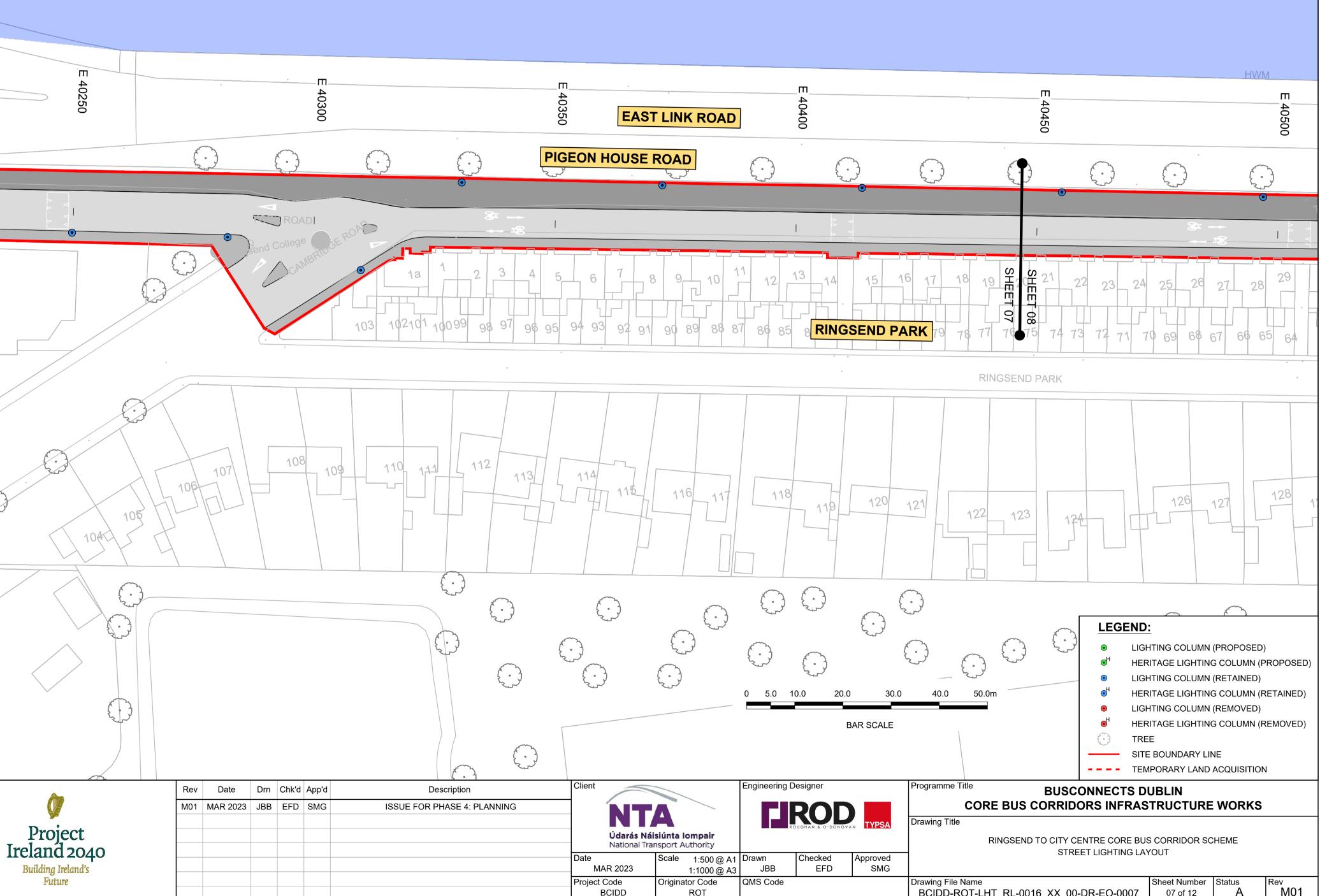








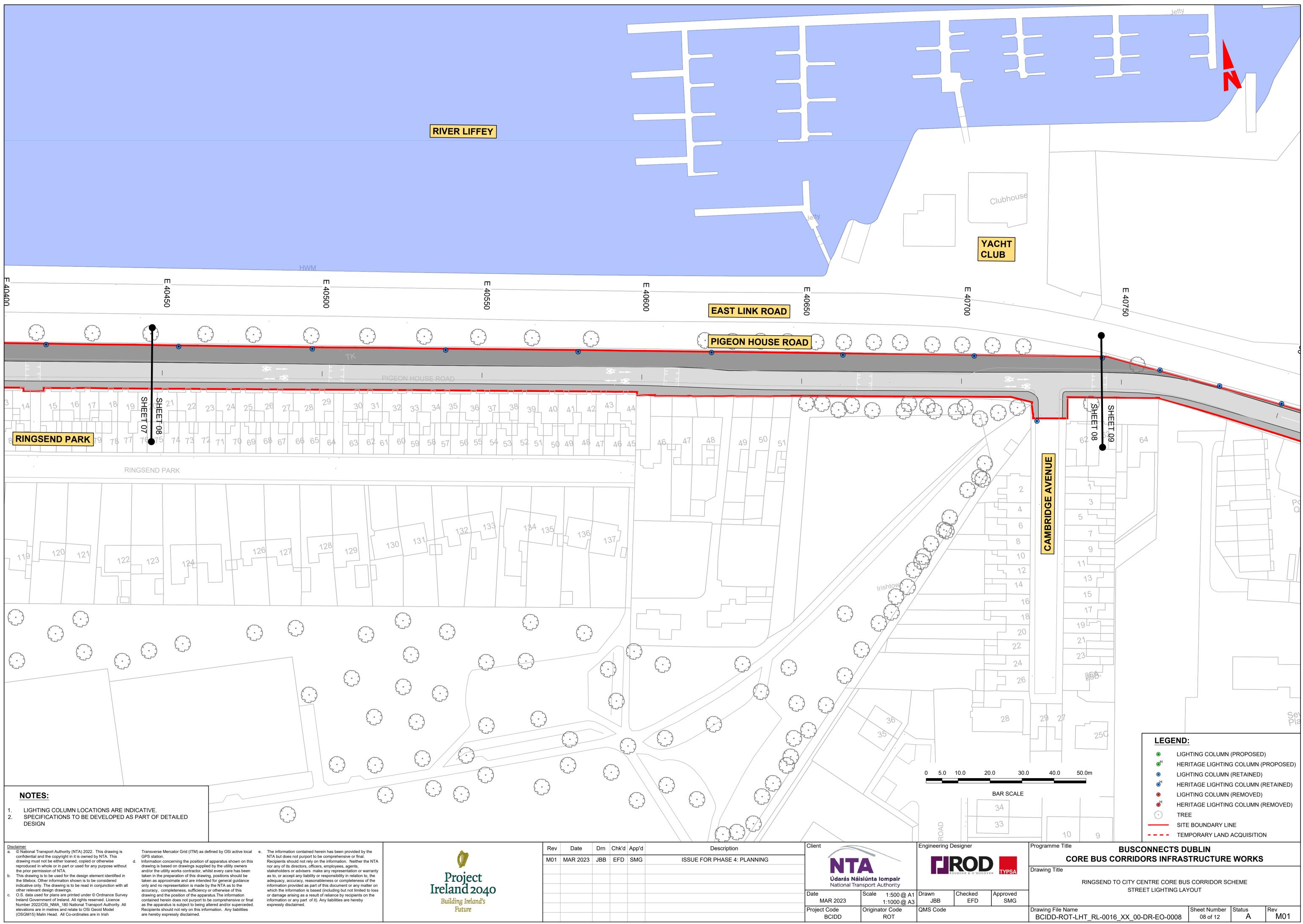


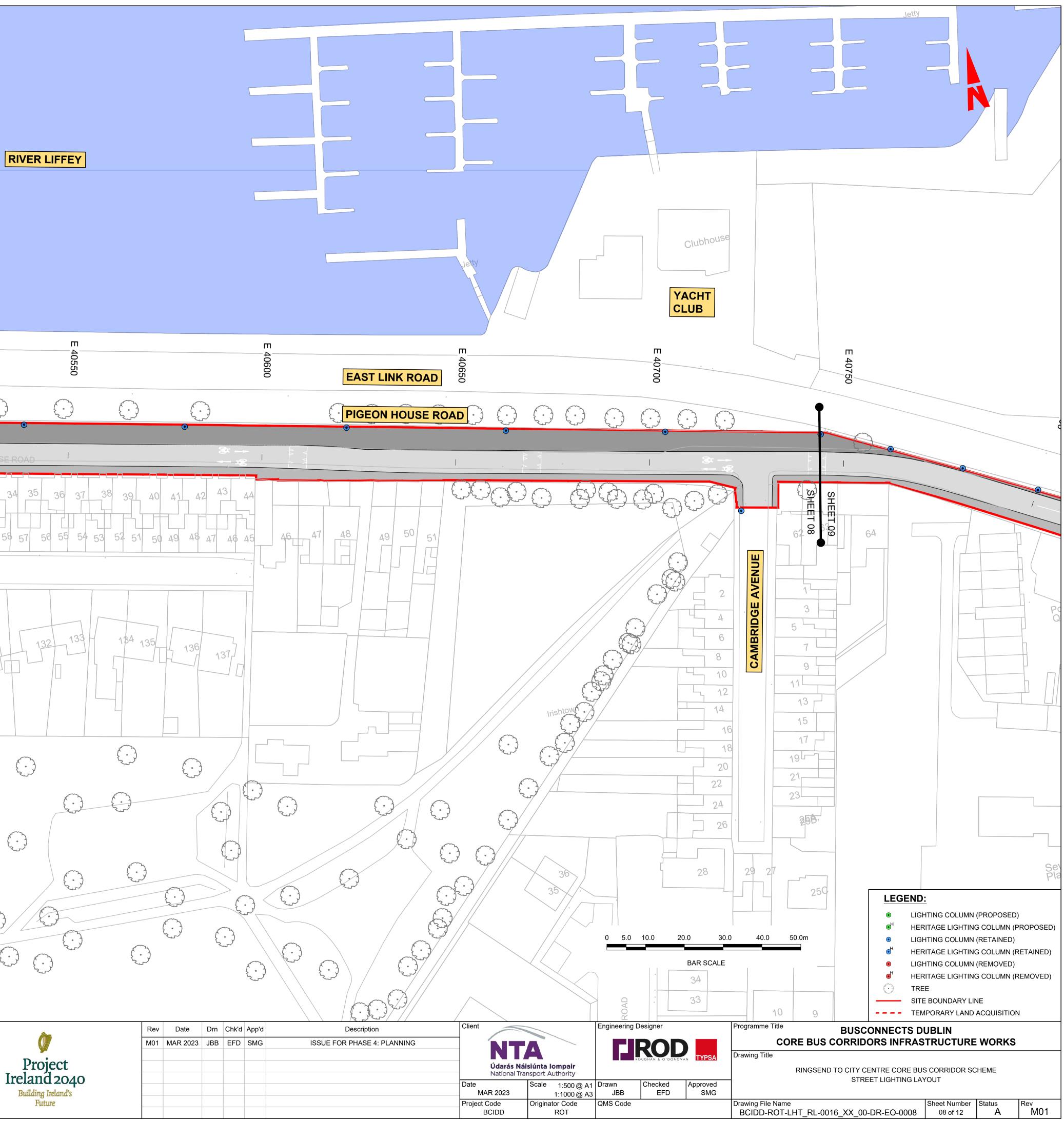


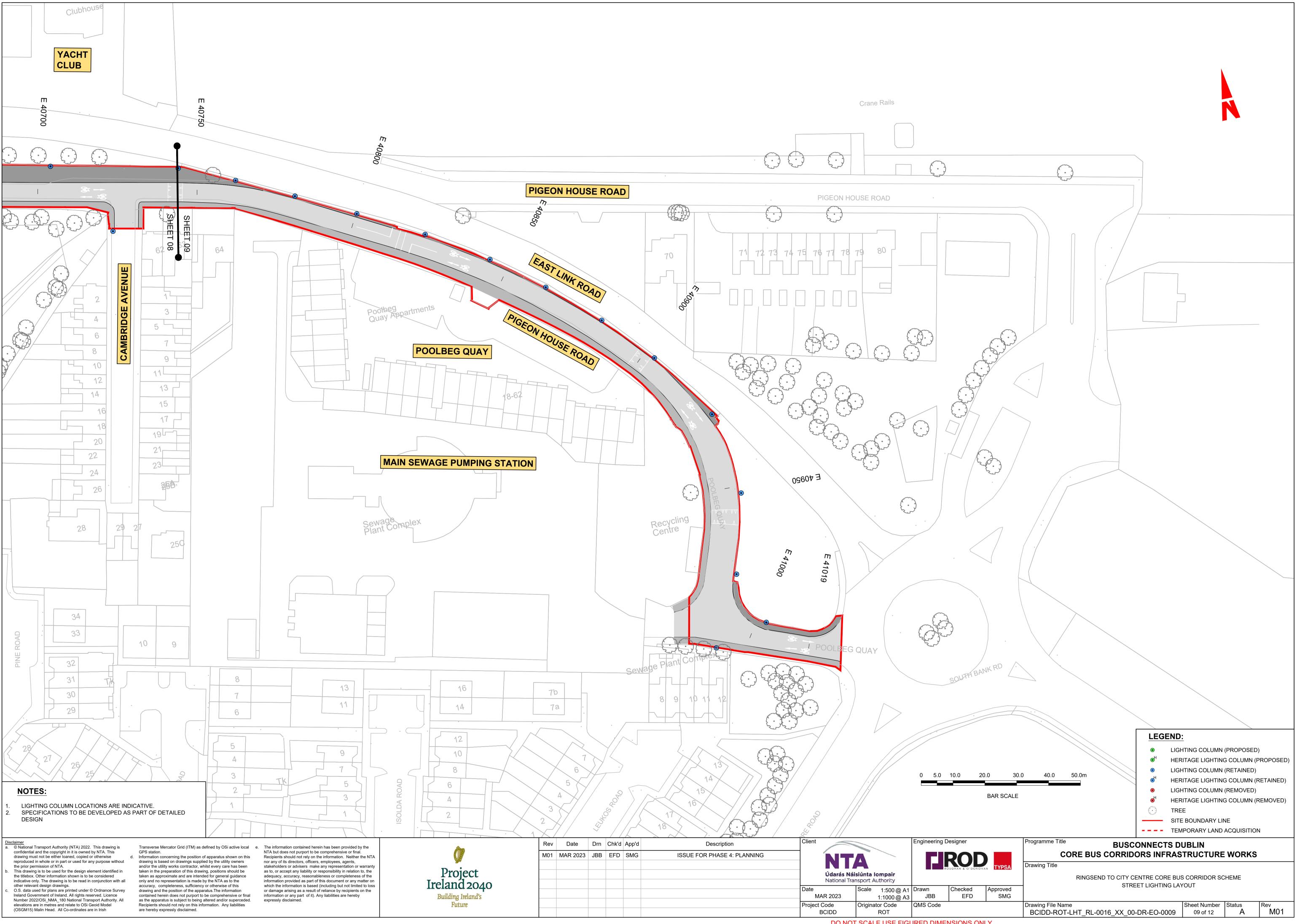


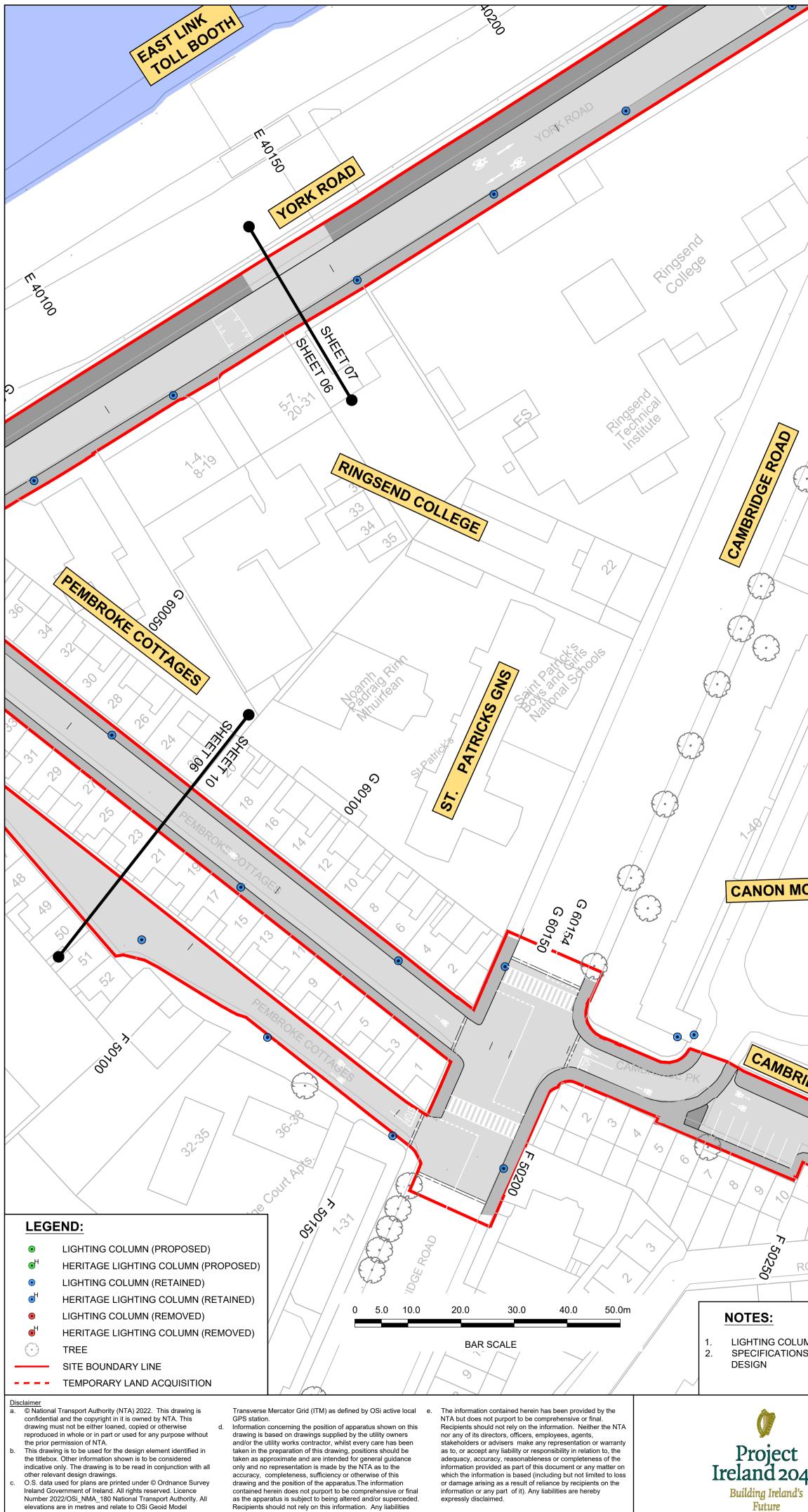
DO NOT SCALE USE FIGURED DIMENSIONS ONLY











elevations are in metres and relate to OSi Geoid Model

(OSGM15) Malin Head. All Co-ordinates are in Irish

Recipients should not rely on this information. Any liabilities

are hereby expressly disclaimed.

Ç	Safe /				$\square$			17 101					Ę.	.}	tal
			/	$\langle$									24		$\bigcirc$
		•	./			108	109					~~~~~~~~~~~~~~~~~~~~~~~~~~~~~~~~~~~~~~~	$\sim$		
						AN A				$\bigcirc$	t.	F.	ta		
		A				X				125				~2_~*	
		the start		$\rightarrow$		$\langle \rangle$					$\sim$	E	.}	/	
_					No.		,	$\succ$	//	ń	in	N. S.	كمد	$\langle$	
	/	. /		$\bigcirc$											
	An			$\searrow$	Š Ì		/ /							$\bigcirc$	
	And A			1007										121	
	.			$\overline{\mathcal{A}}$									$\bigcirc$	~	~
			NOKE	$\frac{1}{2}$									Enst	the second	
	Ş		$\sum$		$\bigcirc$										$\bigcirc$
/ /			$\sim$		m	\									hand
A		$\square$	4		ting 1										<i>Y</i> (1)
* · · · ·	/													- E	70
															2 test
		/												/	
The second se														- for	
da l													/	- tin	3////
then a start of the start of th						fr.	2							m/	
	7	7				2m2	5	- mail						and /	
1 4							t,	int					the second	3///	
	L							£.3			/	Ę	3		
								hart				$\sim$		$\left( \cdot \right)$	
					. /					7		tist		2 mil	$\bigcirc$
				£	3			~~~~~~~~~~~~~~~~~~~~~~~~~~~~~~~~~~~~~~~		~//		Ę	7.3 	$\left\{ \cdot \right\}$	hard
								for the second s	3 fra	The second se	/			hart	
$\square$						$\left\{ \cdot \right\}$			$\setminus$				$\left\{ \cdot \right\}$		
						ras				$(\mathbf{P})$	/ / Ę		2 mil		
					$\sum$						7	want -			
			1	/	7 /						/				
CAMONIMOS		145		1			0			/m		~~~~~~~~~~~~~~~~~~~~~~~~~~~~~~~~~~~~~~~			
	GA	392					hart		/ /	tas	s E	· +			
	ONEY /	· /·//		5				$\sim$							
ION MU				, i	in the second se			the second			RIN	IGSEN	D PARI		
CAL				m		$\bigcirc$			$\bigcirc$		frant and				
OONEY GAR	DENS	<u> </u>	/	Jans		42_1			2 rant		$( \ )$				
				/		<i>C</i>	$\gamma$			$\left\{ \cdot \right\}$	and the				
		A1-80				the second		$\langle \widehat{\cdots} \rangle$		Your -					
	F					/		2 mars		~~~~~~~~~~~~~~~~~~~~~~~~~~~~~~~~~~~~~~~					
								$\left\{ \cdot \right\}$		the start	3				
///	/ /		1 mart		/		$\sim$	2 mart		1	$\left\{ \cdot \right\}$				
	4						and a		$\bigcirc$	}	Roz 3				
		/ tin	3						2021						
RIDGE PARK			R							Ę	$\mathcal{F}$				
PARK						$\mathcal{A}$			Ę.	A A	The states				
					The second second						Last .	_			
					my train				( )			•			
		×~~			the state				m -	f.	7756				
Nº Nº	fact		/	۲	(B))C	A.B.		/	aut -		2355			THE S	QUARE
$ \lambda $	225		(		and tas	han				THE S	QUARE		RVIEW AV		
ROPE WALK PLAC	E		Ĩ	T	TC	30	)./	3ª	1						П
ROPE WALK	-7			N	3/17	4		3	$\mathcal{A}$		]				50400
		\$ //		$\sim$			14S	104 30-	7-1	50350	~	•	22		9 O
				7	50300	×7 /		X		50		шГ			~0
UMN LOCATIONS ARE NS TO BE DEVELOPED	E INDICA D AS PAR	TIVE. RT OF DETA	AILED	2	1 3	7/2	SAN UNLLAS	Nº A		~0	]	AVENUE			
					IT I	6414	/ //>	A C		9			29		
	Rev	Date	Drn	Chk'd		·/ F/	Descripti	on		Client		<u>&gt;</u>		Engineering	Designer
		MAR 2023	JBB	EFD		ISSUE		4: PLANNING							
-												A	masir		
: 040 I's											National Tr	áisiúnta lo ansport Au			Charles
ľs											R 2023		1:500 @ A1 1:1000 @ A3	3 JBB	Checked EFD
										Project C BC	ode CIDD	Originat	or Code ROT	QMS Code	

